Exhibit F

Property Owners of Record

West End Solar Project September 2022

Prepared for EE West End Solar LLC

Prepared by



Tetra Tech, Inc.



Table of Contents

| 1.0 | Introduction | 1 |
|-----|------------------------------------|---|
| 2.0 | Property Owner Contact Information | 1 |

List of Figures

Figure F-1. Property Owners within 500 Feet of the Site Boundary

List of Attachments

Attachment F-1. Owners of Record within 500 Feet of the Site Boundary

Acronyms and Abbreviations

OAR Oregon Administrative Rules

Project West End Solar Project

1.0 Introduction


Exhibit F provides taxlot information for the West End Solar Project (Project) and related and participating landowners, as required by Oregon Administrative Rule (OAR) 345-021-0010(1)(f).

2.0 Property Owner Contact Information


OAR 345-021-0010(1)(f) A list of the names and mailing addresses of property owners, as described in this subsection:

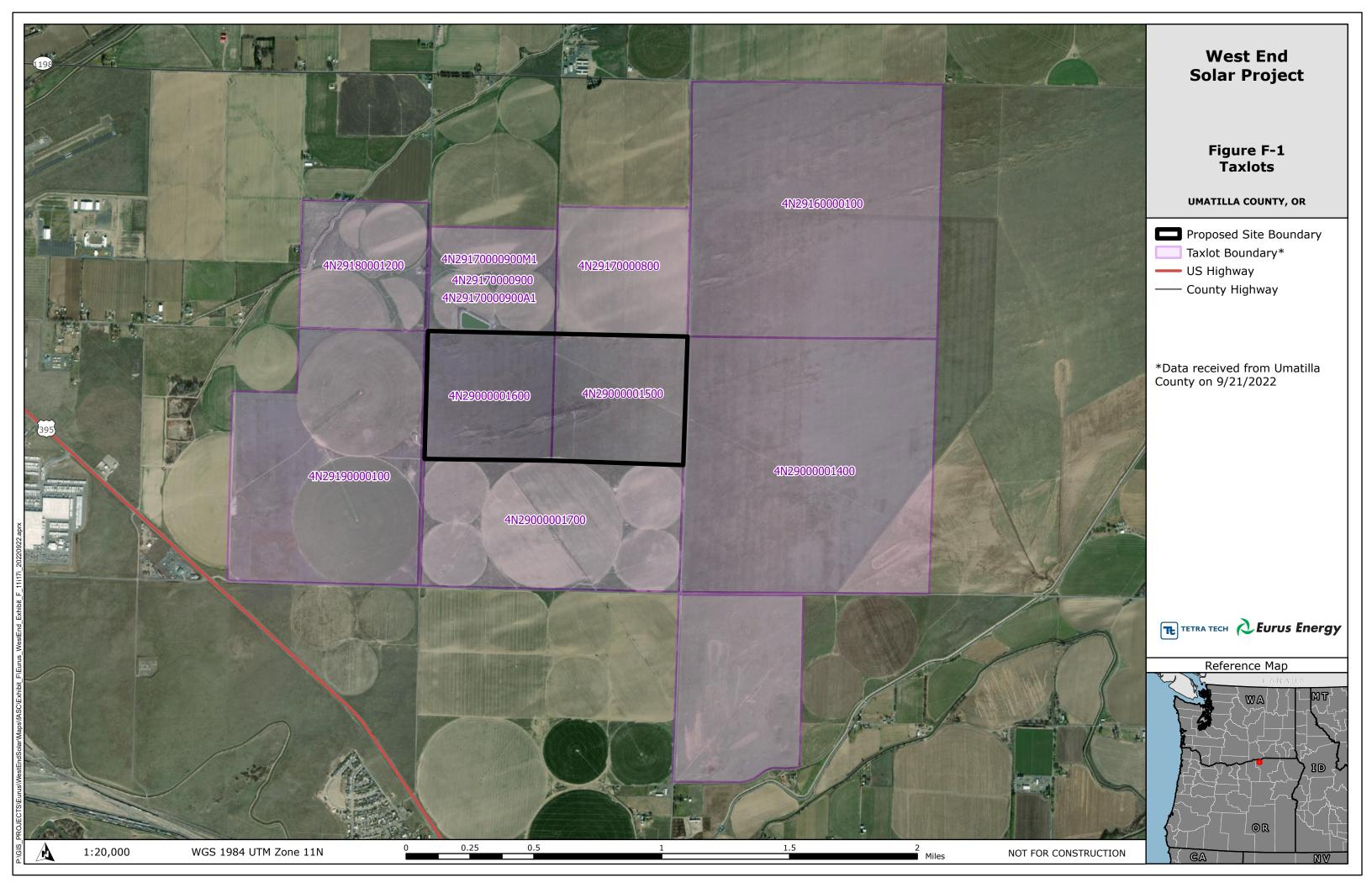
- (A) The list must include all owners of record, as shown on the most recent property tax assessment roll, of property located:
 - (i) Within 100 feet of property which is the subject of the application, where the subject property is wholly or in part within an urban growth boundary;
 - (ii) Within 250 feet of the property which is the subject of the application, where the subject property is outside an urban growth boundary and not within a farm or forest zone; or
 - (iii) Within 500 feet of the property which is the subject of the application, where the property is within a farm or forest zone;
- (B) The applicant must submit an updated list of property owners as requested by the Department before the Department issues notice of any public hearing on the application for a site certificate as described in OAR 345-015-0220; and
- (C) In addition to incorporating the list in the application, the applicant must submit the list to the Department in an electronic format approved by the Department.

The Applicant has provided the names and addresses of all owners of record within 500 feet of the Project from the most recent property tax assessment roll in Attachment F-1, which has also been provided as a Microsoft Excel file. A map showing these taxlots has been provided as Figure F-1.




Figures







Attachment F-1. Owners of Record within 500 Feet of the Site Boundary



| Map Tax Lot | First Name | Last Name | Name 2 | Company/Organization | C/O-Attn. | Address | City | State | Zip Code |
|-----------------|------------|-----------|--------|------------------------------|----------------|---------------------------|-----------|-------|------------|
| 4N29160000100 | | | | WINDBLOWN RANCH INC | | 32327 OREGON TRAIL RD | ЕСНО | OR | 97826-9001 |
| 4N29170000800 | | | | WALCHLI AND SONS LLC | WALCHLI SHERRY | 32697 E LOOP RD | HERMISTON | OR | 97838-6534 |
| 4N29170000900 | | | | STANFIELD HUTTERIAN BRETHREN | | 36345 DESPAIN GULCH RD | STANFIELD | OR | 97875-4556 |
| 4N29170000900A1 | | | | STANFIELD HUTTERIAN BRETHREN | | 36345 DESPAIN GULCH RD | STANFIELD | OR | 97875-4556 |
| 4N29170000900M1 | | | | STANFIELD HUTTERIAN BRETHREN | | 36345 DESPAIN GULCH RD | STANFIELD | OR | 97875-4556 |
| 4N29180001200 | | | | STANFIELD HUTTERIAN BRETHREN | | 36345 DESPAIN GULCH RD | STANFIELD | OR | 97875-4556 |
| 4N29190000100 | | | | WINDBLOWN RANCH INC | | 32327 OREGON TRAIL RD | ЕСНО | OR | 97826-9001 |
| 4N29000001400 | | | | WINDBLOWN RANCH INC | | 32327 OREGON TRAIL RD | ЕСНО | OR | 97826-9001 |
| 4N29000001500 | | | | SCOTT STEVEN F ET AL | | 80208 S EDWARDS RD | HERMISTON | OR | 97838-6564 |
| 4N29000001700 | | | | WINDY RIVER | | 822 S HIGHWAY 395 PMB 506 | HERMISTON | OR | 97838-2621 |
| 4N29000001600 | | | | WINDBLOWN SOLAR LLC | | 32327 OREGON TRAIL RD | ЕСНО | OR | 97826-9001 |

West End Solar Project

