## NW OREGON REGIONAL FOREST PRACTICES COMMITTEE OPERATOR OF THE YEAR TOUR

Tour: October 26th, 2021



## FOREST OPERATOR RECOGNITION PROGRAM

Recognition Program. **PURPOSE:** This directive establishes guidelines for the Forest Practices Forest Operator

#### OBJECTIVES:

- ≯ Practices Act and Forest Practice rules. To publicly recognize operators that consistently exceed the Oregon Forest
- ₿ accomplishments. To improve public understanding of the Forest Practices Act and its

economically efficient forest practices that assure the continuous growing and harvesting AUTHORITY: ORS 527.630 It is the "...policy of the State of Oregon to encourage and wildlife resources and scenic resources within visually sensitive corridors. use on privately owned land, consistent with sound management of soil, air, water, fish of forest tree species and the maintenance of forestland for such purposes as the leading

**SCOPE:** This directive is to be applied statewide.

#### STANDARDS:

- A. Levels of Recognition (or categories).
- the Forest Practices Act and Forest Practice rules Forest Operator of the Year. The Oregon State Board of Forestry will present three "Forest Practices Forest Operator of the Year" awards to Selected operators will be individuals/companies that consistently exceed operators selected by each of the three regional Forest Practice committees
- 2 Merit Awards. Merit award winners shall be selected from Forest Operator Practices Act and Forest Practice rules. of the Year nominees. Winners must consistently exceed the Forest
- ω operators that have shown concern for the environment during an operation regardless of the degree of operation difficulty or past operator performance Letters of Commendation. Districts should give Letters of Commendation to

## FOREST OPERATOR RECOGNITION PROGRAM

### STANDARDS: (Cont.)

- ₽ Size of Operation to Recognize. Any size operation may be recognized
- S where the landowner is conducting the operation. landowners will not be considered for recognition as operators except in cases Type of Operation to Recognize. Either companies, contractors or individuals may be recognized. Awards are not limited to harvesting operations. Generally,
- O be considered for Operator of the Year or merit awards. Nomination Screening Criteria. Only operators who meet the following criteria will
- .\_\_ Consistency of the Operator. The operator can be counted upon to consistently do an outstanding job.
- minimum required results prevents resource damage, and results go beyond the rules and the the last two years, and recognition by the Forest Practices forester of "exceeding rules" often. "Exceeds" is defined to mean that the operator "Consistently" is defined as no violations of the Forest Practices Act within
- 2 involved.) Degree of Difficulty. The operator faced a difficult operation. (For example, most operators could do a good job on flat ground with no running streams
- ယ enhancing resources other creative solutions in conducting operations while protecting or Innovation and Extra Effort. The operator used innovations, extra effort or
- 4 Results. The operator achieved resource protection results on the ground which exceed the intent of the rules, or otherwise enhanced protected resources as described in Board of Forestry policy.
- Ö Financial Risk. The operator assumed some financial risk in conducting the operation. (Money, time, or equipment, as opposed to the landowner paying the operator for cost plus profit.)

## FOREST OPERATOR RECOGNITION PROGRAM

### STANDARDS: (Cont.)

Ш more weight would go to the operator that does an excellent job on several a few operations can still be nominated for regional Forest Operator of the Year, but for regional Forest Operator of the Year. An operator who does an excellent job on operations (either the same or different types of operations) should be considered operator who consistently does an excellent job of exceeding the Act on several operator should be considered for a Letter of Commendation or a Merit Award. for recognized Operator of the Year awards. The operator may have done an excellent job on one operation, but adequate at other times. In such cases, the Weighing Factors. Operators who met all the nomination criteria will be considered The

## F. Number of Awards.

- \_ Forest Operator of the Year -- One award each for the Eastern Oregon, Southwest Oregon, and Northwest Oregon Forest Practices Regions.
- 2 director believes circumstances warrant otherwise. Merit Awards -- No more than one award per district except when the area
- Letters of Commendation -- No limit.

## OPTIONAL RATING FORM OPERATOR RECOGNITION OPERATOR OF THE YEAR

CRITERIA	POINTS POSSIBLE	SCORE
CONSISTENCY	20	
DIFFICULTY	15	
CONCERN FOR RESOURCE	20	
INNOVATION/EFFORT	15	
RESULTS	30	
TOTAL SCORE		

## STOP #1 F & B LOGGING LLC

NW Oregon Regional Forest Practices Committee
Operator of the Year Tour – October 26th, 2021



Forest Practices 07/95 -- P.N. 874 DRAFT DIRECTIVE 6-2-6-100, p. 8 Attachment A, p. 3

#### OPTIONAL RATING FORM OPERATOR RECOGNITION OPERATOR OF THE YEAR

CRITERIA	POINTS POSSIBLE	SCORE
CONSISTENCY	20	
DIFFICULTY	15	
CONCERN FOR RESOURCE	20	
INNOVATION/EFFORT	15	
RESULTS	30	
TOTAL SCORE		

626100.doc/D.8





AWARD CATEGORY: Operator of the Year

REGION (NW/SW/East): NWOA DISTRICT: Astoria

NOMINATED BY: Ashley Lertora

# OPERATOR INFORMATION AND MAILING ADDRESS:

Contact Cell Phone No. (503) 738-2576 Company Primary Contact Name (Owner): Company Email: mikefalleur@live.com Company Phone No. (503) 738-2576 Company Address: 32315 Ivyloo Acres Lane Warrenton, Or 97146 Operator Company Name: F & B Logging Mike Falleur

Contacts Email: mikefalleur@live.com

Operation Information (Operation as example of work with RFPC tour)

Date of Operation: Spring 2022 Activities: Stand Management ( ) Harvest (X) Site Prep ( ) Other ( ) Reforestation ( ) Road Construction ( )

NOAP No. 2022-521-12374C

OR. Location of Operation (Legal Desc & Landmark): T5N R7W Sec 6 and T5N R8W Sec 1, W.M., Clatsop County, Approximately 5 miles on Elsie Fishhawk Rd., north of Camp 18 at mile post 18 on Hwy 26

General Description of Operation: 92 acre clear cut

What were the protected resources involved and efforts involved: Large Type N stream and small Type N tributaries. Haul road next to the Large Type N stream

## Criteria of Award Nomination

Describe Operator's Consistency in performance over the years (use examples):

come up with preventative ways to protect water quality. Without prompting, he will shut down shovel operations meeting with the Harvest Manager, Roads Engineer, and Stewardship Forester to try and logging and log haul operations during significant rain events and shares that information with the Landowner and the STATE. Owner Mike Falleur walks every unit prior to logging. He will find areas of concerns then request a pre-

F&B use of temporary crossings over small Type N stream always have the stewardship forester field approve the location before use. Afterwards you can hardly tell where they crossed

post operations inspections prior to moving equipment out of the unit to make sure everything is done and meets or exceeds the FPA. BMPs are in place before any operation starts, without having to be reminded. Falleur will also ask for



Describe the *Difficulty* and complexity of the operation nominated as well as past operations in regards to protection of forest resources:

pointed out trees between the large Type N stream and the road that were to be harvested and where to place the slash outside the RMA. This took extra effort and time to move the slash to a more stable almost impossible to log during the winter and not get sediment into waters of the State. He also during wet weather, haul road too close to large Type N stream. timing of the operation, areas too steep to mechanically fell, ditches that were not prepared for hauling with the harvest manager (landowner), feller operator, stewardship foresters and himself to discuss the slope failure location. This kept the slash from being side casted along the road and hopefully prevented a future Originally this unit was planned to harvest during the wet weather season. Falleur called for a meeting Falleur was worried that it would be

There was an unstable area land area inside the harvest unit that Falleur recommended not be cut landowner agreed and this area is an additional wildlife tree area.

settling ponds were constructed all to prevent sediment from entering a live stream. brought in to add spot rock over a deep fill along the haul road and the ditches were re-established and done by a different operator. Before F&B moved in and at Falleur's request, another operator was The harvest manager then rescheduled (delayed) this unit until Spring 2022. The tethered felling was

them to the landing. The logs were bunched and Falleur used his yoader with a grapple tongs to gather the logs and haul

Timing of activities was everything with this job and it was a very wet spring

Describe how the operator was <u>Innovative/Extra Efforts</u> (including matching equipment to the job) or used extra effort on this operation and then Past Operations:

during heavy rain events were experienced. Astoria Stewardship Foresters nominated F&B Logging for the clean water off the top of the settling ponds and divert that water into vegetation outside the harvest Operator of the Year last year for this innovative technique. Even with all the prep work on the haul road, Falleur used his volume pump and hose system to drain This kept ditch water from entering live streams that flow in the large Type N stream, especially

Describe Results in resource protection and forest management benefits:

and experience it was done during a very wet spring and the stream was never adversely impacted This unit was designed to be harvested under dry weather conditions. With F&B's foresight, preparation

on this operation: Describe the Financial Risk assumed by the operator as well as how much influence the landowner had

divert ditch water allows him to haul on some of the marginal wet weather days told me, "I only make money when the logs are going down the road". His use of the pump and hose to Falluer is respected by the harvest manager and has a long history working for this company and tree farm. He diligence to doing quality work and integrity are known. Self-regulating in shutting down hauling costs him money and delays everyone's schedules, but it's the right thing to do. As he once

OTHER INFO that should be known for consideration to help form a solid picture of your nominee.

the good work that went into this harvest unit. I don't have pictures to go with the write-up. I hope the I can meet with the committee on site to show all

have received Merit Awards and Letters of Commendation over the years conscientious logger in my area. This is my fourth nomination for Falleur for operator of the year. They Over the 25 years that I have worked with them, F & B Logging has proven to be the most

## Landowner of Operation listed above:

Agency/Company: Weyerhaeuser

Contact Name: Steve Biederbeck

Harvest Manager

Steven.Biederbeck@weyerhaeuser.com

Phone No. (503-812-3529)

#### Nominator(s):

Name: Ashley Lertora

Agency/Company: cy/Company: ODF-Astoria Stewardship Forester

Ashley.lertora@gmail.com

Phone No.: 971-988-9620

# operators history and experiences: Please Attach if Available (for the selected demonstration operation) or other overall information for

- Written Plan/PFAP
- Location Map
- Aerial Photo Operation Map
- Photographs of operation/activities/efforts/etc
- Letters of Reference/Support
- Any additional documents to support nomination
- 0 Other landowners
- 0 Other agencies involved with the nominee on projects
- 0 Other ODF staff

0

Neighbors/community (ie. Mayor of city or neighbors next to op that have input, etc.)



# NOTIFICATION OF OPERATIONS/PERMIT TO OPERATE POWER-DRIVEN MACHINERY (NOAP)

Notification Number: 2021-521-12374C

Operation Name: Little Hawk



# This NOAP includes the following for the lands described in the NOAP:

- The notifier has given notice to the State Forester that an operation will be conducted
- operate power-driven machinery. The Oregon Department of Forestry or local Forest Protective Association has issued a permit to use fire or
- The notifier has given notice to the State Forester and the Department of Revenue of the intent to harvest timber.

Date NOAP Submitted: Person Submitting the NOAP: Weyerhaeuser NW Oregon December 6, 2021 This NOAP was CONTINUED on 1/3/2022 and will expire on 12/31/2022

Report Generated: August 30, 2022

#### Waiting Period

You must wait at least 15 days after successful submittal of this NOAP before starting the activities in the NOAP (see wait the full 15 days unless the Stewardship Forester notifies you that you may start sooner. OAR 629-605-0150(1)). You may ask the Stewardship Forester to waive this 15-day waiting period, but you must

man the lant to ank a miless the section assists of each modies for that for the sections	ujies you mut you may start sooner.
Oregon Department of Forestry Contact Info	Operator's Fire Emergency Contact
Astoria 92219 Hwy 202 93219 Hwy 202 Astoria, Oregon 97103 Phone: (503) 325-5451 Stewardship Forester. Ashley Lertora Email: ashley.m.lertora@oregon.gov	Contact Name: Eric DeWitt Phone: 503-924-9466
Landowner(s)	Notice to Landowner(s)
Weyerhaeuser NW Oregon Weyerhaeuser Company PO Box 667 Longview, Washington 98632 (360) 442-4307	Reforestation may be required after timber harvesting. The Oregon Department of Forestry may conduct on-site inspections for compliance with forest practice and fire protection laws.  Land use conversion to non-forest use is subject to other state and local regulations, which may affect use or development of a site.
Timber Owner	Notice to Timber Owner
WY NR NWOR Weyerhaeuser NR PO Box 667 Longview, Washington 98632 (503) 717-8288	If timber is harvested, the party owning the timber at the point it is first measured is responsible for payment of Oregon timber taxes.

#### Written Plans

Stewardship Forester (OAR 629-605-0170 (2), (3), and (5)). The Written Plan must describe in detail how the resources listed with the Unit information or Site Conditions below or otherwise described to you by the A Written Plan (in addition to this NOAP) is required before operation activities can begin near the protected the notification waiting period. Contact your Stewardship Forester for more information. resource(s) will be protected during the operation. There is a waiting period for Written Plans that is separate from



# Formal Comments from Oregon Department of Forestry

Ashley Lertora on 3/29/2022

approved the tethered felling plan (see in document section). Operations may begin

Ashley Lertora on 12/6/20

The written plan is correct in that this is a type N stream and not fish above the 50 ft falls in Sec. 8, T5N R8W.

## Site Conditions (reported by the Notifier)

Stream within 100 feet of area.

#### Notices

inspections. The landowner must notify the stewardship forester to withdraw this consent. to access the property to ensure compliance with state law and rules governing forest practices through on-site Submitting this Notification of operations on lands described in the NOAP constitutes consent for Department staff

landowner and timber owner. enter someone else's land or remove forest products. Anyone doing so must first obtain permission from the Submitting this notification does **not** give permission for operators, purchasers, contractors, or the general public to Permission from Landowner and Timber Owner Required for Operators, purchasers, contractors, general public:

for information on allowed uses of pesticide products. pesticide product allows the planned use! Contact the Oregon Department of Agriculture here or at 503-986-4635 applications near or into streams or other water bodies! Pesticide users must be sure the label that comes with the Pesticide Use: Pesticide users must follow all pesticide product label requirements, including any that prohibit

OAR 437-007-0230 - Power Line Safeguards. Identification tags are located on each pole. overhead utility lines contact the local utility in accordance with ORS 757.805 - Oregon's Overhead Safety Act and Operations Near Utility Lines: If you are conducting timber harvesting or road construction within 100 feet of

coordinate with the appropriate utility companies to locate underground utility lines that may be affected by your construction, or any other activities involving excavation that may affect an underground utility line. The Center will Call the Oregon Utility Notification Center at 811 at least 2 business days before starting timber harvesting, road

mix pesticides or for slash burning, you must provide a copy of this NOAP to the local offices of the Oregon Water Resources Department and the Oregon Department of Fish and Wildlife (see ORS 537.141). Using Water for Pesticides or Slash Burning: If you plan to use on-site water (water from a stream, for example) to

the Notification Summary page within the E-Notification system or contact ODF for more details Registrants & Subscribers: There may be registrants and/or subscribers who receive this Notification. See

activity takes place. A new NOAP may be required. NOAP Changes: The notifier must inform the Oregon Department of Forestry of any changes in a NOAP before the



## Unit 1 of 1: Little Hawk

92.1 acres Clatsop County(s) T5N R7W Sec6, T5N R8W Sec1 Regulated Use Area: NW-2

Operator:
Mike Falleur
F&B Logging
32315 Ivyloo Acres Lane
Warrenton, Oregon 97146
(503) 861-1251

Activity: Clearcut/Overstory Removal
Start: 12/21/2021 End: 12/31/2022

Method(s): Cable, Ground Quantity: 2346.00 MBF

۱	ı		ı
ı	ĺ		
ı	i	7	ı
۱	i		١
١	ł		
ı			
١			١
ı			Ļ
ı		ı	ı
ı	į	ı	
ı	į		ı
ı	ı		ı
ı			
١			
			i
۱			
۱		١	١
			۱
l			
ı			
١	į	ı	ı
ı	ı		
ı			
i	ì		i

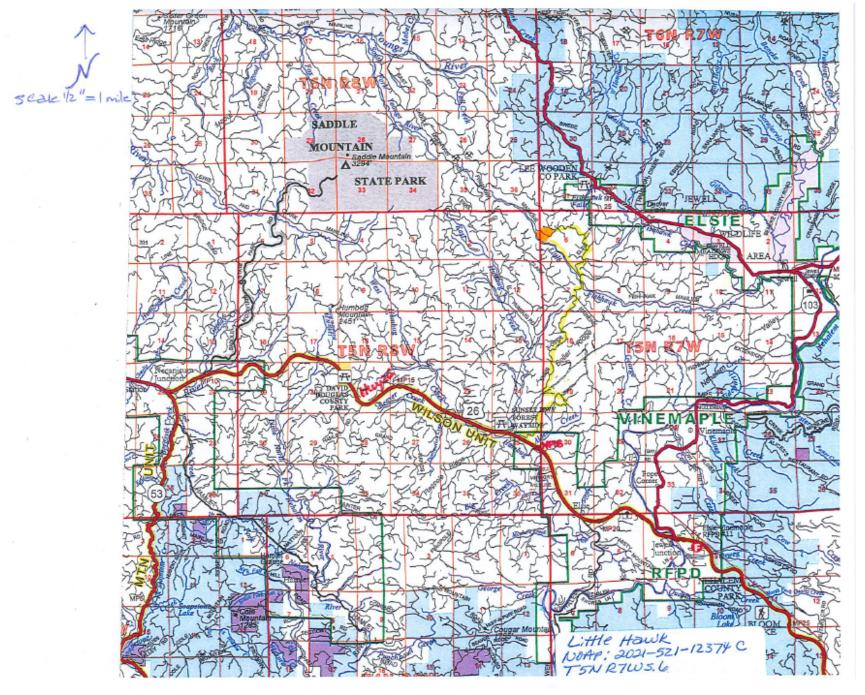
Unknown: Small - Type F Stream

#### Notes:

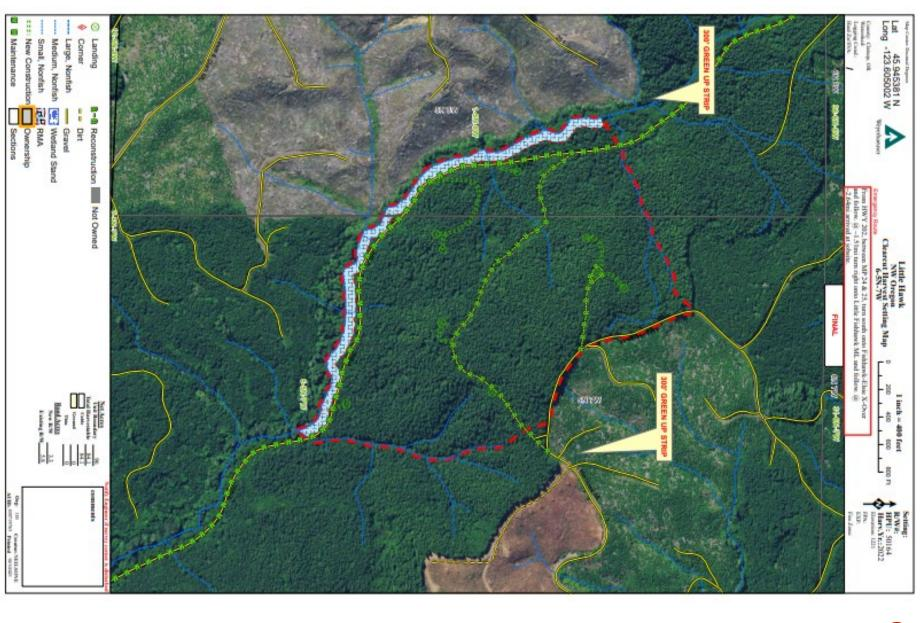
- may be shown above. A statutory written plan is required for operations within 300 feet of Estuarine or Marine Wetlands, not 100 feet as
- Contact your Stewardship Forester about streams not shown on the map.

## Unit Map: Little Hawk

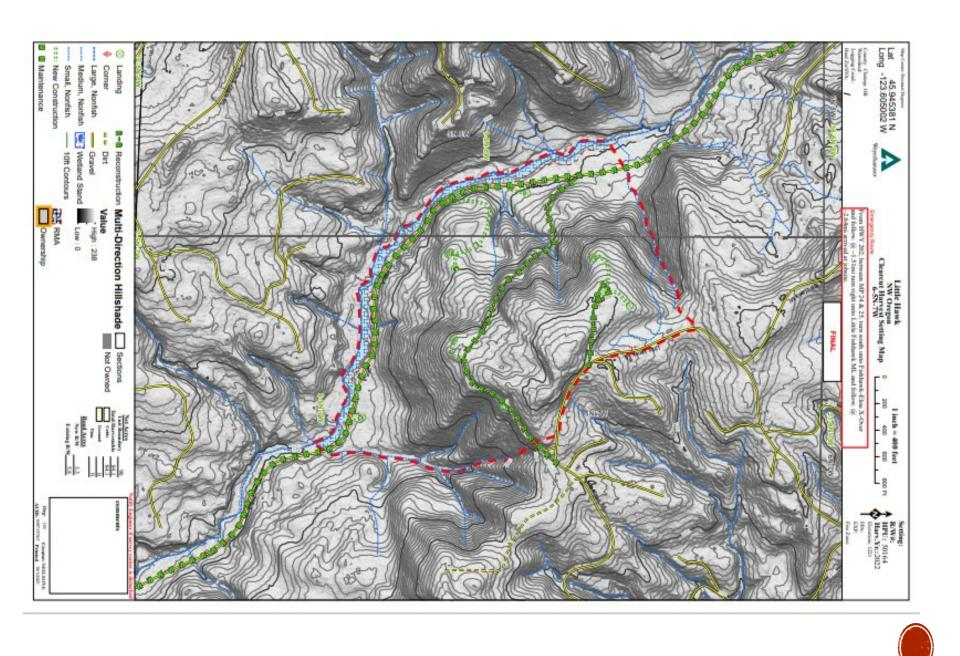


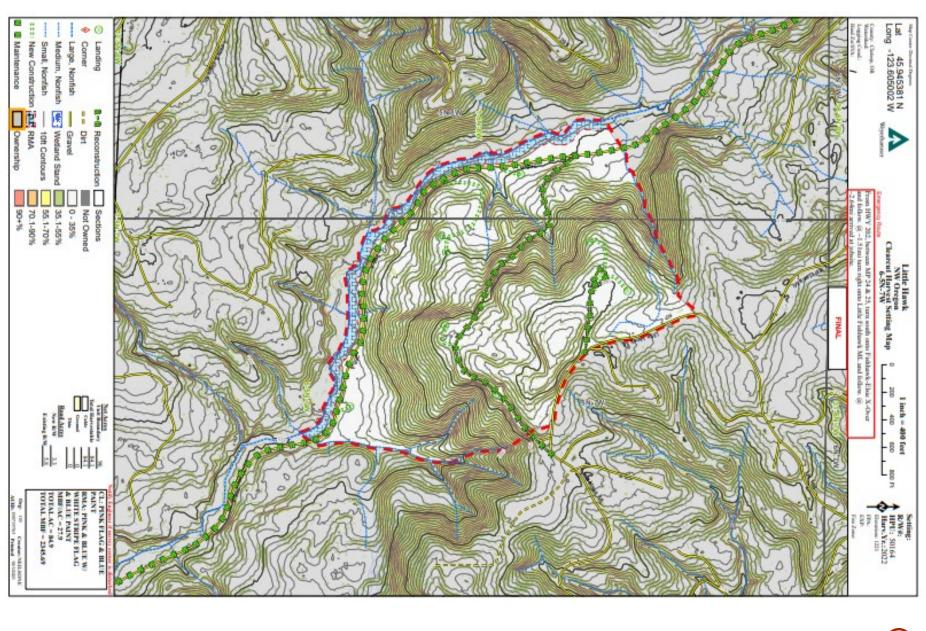
















Eric Dewitt
Engineering Specialist
Weyerhaeuser – NW Oregon
P.O. Box 667
Longview, WA. 98632
eric.dewitt@weyerhaeuser.com

Stewardship Forester Oregon Department of Forestry

Regarding: Written Plan for Harvest Unit Unit name: Little Hawk

MU#: 50164

attached map shows unit boundaries, topography, and adjacent resources. Oregon. The unit encompasses 84.21 acres and is scheduled for harvest in the first half of 2022. The harvest unit called Little Hawk, MU 50164, located in section 6 of T5N-R7W in Clatsop County, The following written plan addresses the protection of resources for a proposed clearcut

for this unit are included within the RMA. harvest RMA and is flagged with pink and blue/white striped ribbon and blue paint. The leave trees is classified as a large non-fish stream. This section of stream has been protected with a 70' no-The southwest side of the unit is bordered by a 3,418' stretch of Little Fishhawk Creek which

public/state resources remain in the RMA. Operations will occur in a manner to minimize disturbance and impacts to made to minimize disturbance within the RMA during this process. Trees within the RMA will be left in place. To achieve deflection, skyline corridors may extend across the RMA. Efforts will be Trees will be felled parallel to, or away from the RMA and any trees that land inside the RMA will The unit will be harvested with a combination of ground-based and high-lead cable systems.

immediately after use material will be located at a stable, narrow location. The temporary crossing shall be removed Should equipment cross a Small Type-N stream, a temporary crossing made of logs or other suitable care when working within 20' of these streams and attempt to avoid damaging ground vegetation. This harvest unit contains several other Small Non-Fish (SN) streams. Operators will take

Eric DeWitt 12/06/2021



# Plan for an Alternate Practice - Template

- stream Ground-based operations on Steep or Erosion Prone Slopes within 100 feet of a
- Ground-based operations on HLHL with No Public Safety Exposure

#### P General:

Operator Name: Pellham Cutting Inc

Address: 526 Milton Way, St Helens, OR 97051

ω Landowner Name: Weyerhaeuser

4 Notification Number: 2021-521-12374 (c)

Operation Name: Little Hawk

Contact Phone: (503) 812-3529 - Blederbeck

Contact Phone: (503) 397-5325

O Legal Description: Sec.6 T05N R07W

## œ. Slope conditions where ground-based operations will take place:

Steep or Erosion-Prone Slopes or highly erodible materials? Yes

Slopes over 40%, where ODF determines there are highly erodible soils.

N

High Landslide Hazard Locations (HLHL)? X Yes No
a. Western Oregon, (excluding competent rock outcrops) slopes over 80%, any headwall, or draw over 70%
b. Tyee Core Area, slopes over 75%, any headwall, or draw over 65%
c. Field identified by geotechnical specialist and ODF verified as equivalent to the above thresholds

## 9 Ground-based tethered operation activity:

- Tethered cutting (with cable yarding)? \_X\_Yes
- Tethered cutting and tethered yarding? \_X\_Yes

## o. Detailed map showing areas of concern (geo-referenced map is preferred):

- Slope steepness displayed as slope percentage breaks.

  a. General slope breaks: <40%; 40 to 60%; 60 to 70%; 70 to 80%; >80%

  b. Tyee Core Area slope breaks: <40%; 40 to 60%; 60 to 65%; 65 to 75%; >75%
- N
- w Wet areas and downslope streams, including small seasonal streams
- 4 "Exclusion zones" where tethered equipment will not operate, such as slides, headwalls.
- ÇT. Tethered equipment routes and temporary roads for tethered anchor equipment
- Other areas of concern or operational considerations
- \*\*Operator and ODF provided with slope shade map featuring HLHL, headwalls, and other topographic features color-coded by gradient

- im Describe practices to reduce the potential for erosion to enter waters of the state on all slopes and prevent serious ground disturbance and drainage alterations on HLHL:
- What Forest Practice Rules will be modified?
- OAR 629-630-0150(5) ground-based equipment within 100 feet of a stream channel?
- b. OAR 629-630-0500(4) ground-based equipment on HLHL?

outlined in OAR 629-630-0150 ( 4 & 5). Ground-based equipment operations may occur on slopes defined as HLHL (OAR 629-630-0500(4)). take care to prevent soil disturbance and will not be creating "excavated skid trails" as swinging of trees away from waters of the state (OAR 629-630-0150(5)). The Operator will may place tracks of machinery within 100 feet of stream channels to facilitate cutting and When operating within the erosion prone portions of the unit, in some cases The Operator

How will unidentified areas of concern be addressed when discovered during the operation?

Weyerhaeuser representative. Weyerhaeuser will notify ODF in such cases discovers an area of concern they are instructed to not enter the area until notifying a option of deeming the site a machinery exclusion zone. In the event that The Operator identified on the map are identified during harvest operations, The Operator will have the If areas of concern (such as unstable slopes, headwalls, springs, or small wetlands) not

What will be done to protect stream channels and waters of the state?

and/or scratch ditches across equipment tracks to direct water onto undisturbed soils. At no time will tethered equipment be enting the RMAs. and/or funnel into streams or wetlands. The Operator will place woody debris, water bars smoothing out ruts, berms, and other depressions where surface runoff could concentrate areas (e.g., groundwater seeps, ponds, marshes). When working immediately adjacent to stream channels, The Operator will mitigate ground disturbance on uphill passes by described within OAR 629-630-0800 (2 - 6) will be adhered to. The Operator will not run time, temporary crossings. In the instance of a temporary stream crossing, the practices avoid operating within stream channels, per OAR 629-630-0800, except in the case of onebanks are well-defined on the ground. The Operator will avoid running tracks through wet cable-assist tracks straight up and down intermittent channels where channel beds and Cable-assist equipment will operate perpendicular to stream channels where possible, and

as "pumping." Cable-assist activities will be suspended during high-intensity rainfall destabilization, or soil disturbance is elevated. events (e.g., 1.5 inches/24 hours) when the potential for surface rutting, slope consistency causing it to be forced out from under machine tracks, sometimes referred to conditions approach saturation, activites shall cease if soil conditions turn into a mud-like Soil moisture conditions will be monitored daily to determine the potential for runoff. As

What will be done to prevent serious ground disturbance and drainage alterations on HLHL?

onto undisturbed soils. woody debris, water bars, and/or scratch ditches across equipment tracks to direct water knocked down on uphill passes to restore the ground surface. The Operator will place practical minimum, as will directional changes and track spin. Track berms will be unfavorable, as described in the answer to Question 3. Machinery passes will be kept to a The Operator will cease tethered operations when soil moisture conditions become

equipment. cross drains, and fill-slopes that might have been caused by the base machine or anchor On engineered/rocked roads, The Operator will correct drainage alternations to ditches.

Ch
_
>
3
20
-
S
$\simeq$
0
3
2
Ď,
20
ನ
O
0
2
궁
=
5
ž
CO
5
6
=
=
듬
uld t
uld trig
uld trigg
0
uld trigger
0
0
0
0
0
0
0
0
ger the modific
ger the modification of
ger the modific
ger the modification of

consistency resulting in "pumping." The Operator will stop tethered operations when soil moisture and soil disturbance become unfavorable; in order to prevent exposure of the subsoil, likely soil puddling, excessive soil modifications will also be required when the soil conditions turn into a mud-like depressions, or excessive track depressions that are difficult to drain. Operational

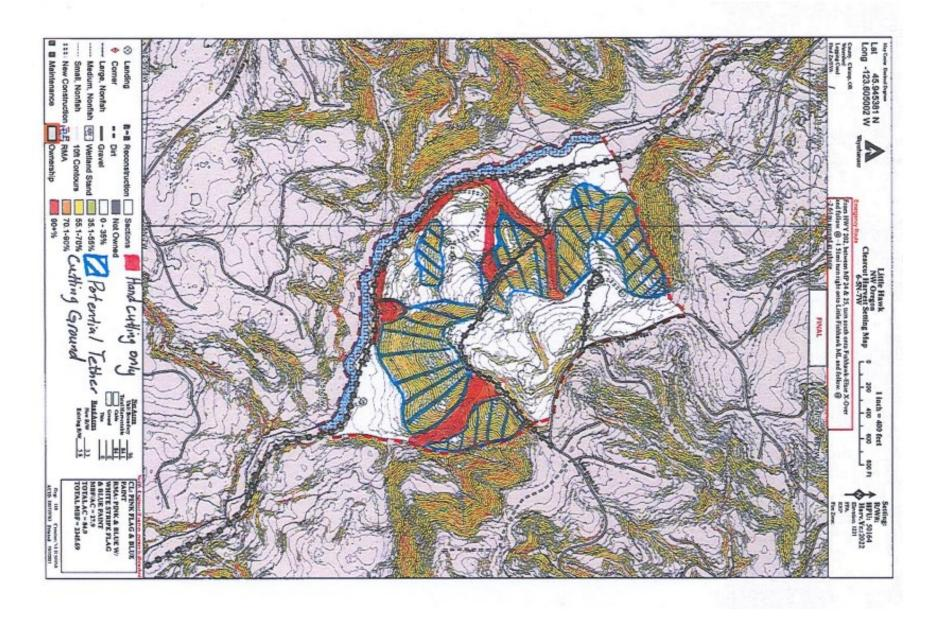
Follow Miles	andowner	Operator:
print	Steven Biederbeck	Greg Pellham
12mgHB0682A437840E	TOTAL SECTION AND AND AND AND AND AND AND AND AND AN	Don Bell
dato	1/5/2022	1/5/2022

ODF:

Approved? Yes No Date 3/29/22

Practice is implemented and how well required resource protection is achieved. standards. The operation will be evaluated on the basis of how well this approved Plan for an Alternate Fully implementing this Plan for an Alternate Practice will likely achieve the FPA resource protection

Comments:





# Oregon Department of Forestry Forest Activity Inspection Report

# A Forest Practices Inspection was conducted on 2021-521-12374 (c)

Operation Name: Little Hawk

Inspection Date: 4/18/2022

Operation Status: Active Operation

**ODF Contact Details:** 

Inspected by: Ashley Lertora ODF Office: Astoria

Ashley.M.Lertora@oregon.gov

92219 Hwy 202 Astoria, Oregon 97103 (503) 325-5451

**NOAP Contact Details:** 

Weyerhaeuser NW Oregon | Weyerhaeuser Company

Landowner(s): Weyerhaeuser NW Oregon | Weyerhaeuser Company

Timber Owner: WY NR NWOR | Weyerhaeuser NR

Activity: Operator:

Little Hawk Clearcut/Overstory Removal Mike Falleur | F&B Logging



Operations observed were in compliance at the time of this inspection.

## Inspection Notes:

before the settling ponds which are at capacity. Hopefully pumping the water to a vegetative site will lessen the water in the ditch and let the settling ponds function as designed. Work a Fishhawk Creek yet. Mike is going to bring in his pump and hose to capture the ditch water and I looked at where the new spur ditchline is bleeding sediment which is not reaching Falling has been done. Met on site with Mike Falleur today. He is moving in equipment. hauling during intense wet periods will need to be monitored closely. Work and Sike



# Oregon Department of Forestry Forest Activity Inspection Report

# A Forest Practices Inspection was conducted on 2021-521-12374 (c)

Operation Name: Little Hawk

Inspection Date: 1/13/2022

Operation Status: Pre-operation

ODF Contact Details:

Inspected by: Ashley Lertora ODF Office: Astoria

Ashley.M.Lertora@oregon.gov 92219 Hwy 202

Astoria, Oregon 97103 (503) 325-5451

## **NOAP Contact Details:**

Notifier: Weyerhaeuser NW Oregon | Weyerhaeuser Company

Landowner(s): Weyerhaeuser NW Oregon | Weyerhaeuser Company

Timber Owner: WY NR NWOR | Weyerhaeuser NR

Activity: Operator:

Little Hawk Clearcut/Overstory Removal Mike Falleur | F&B Logging



Operations observed were in compliance at the time of this inspection

## Inspection Notes:

settling ponds should be in place prior to harvesting if operating during the wet season. plan for harvesting using tethered cutting and shovel yarding. Also sediment barriers and A pre-op meeting was held on site. Those attending were: Steve Biederbeck, Mike Falleur, Kenny Russel, Craig Pellham, Kennedy, Bryce Rodgers and Ashley Lertora. We discuss the

N streams. Also the landowner is planning to move the RMA flag line up to the road and not get sediment delivery into the stream since the road is adjacent to Fishhawk Cr, a medium Type schedule and may reschedule this operation after winter. harvest between the lower road and Fishhawk Creek. Biederbeck is going to review the harvest There was concern of how this operation could be done during the winter wet season and not



# Oregon Department of Forestry Forest Activity Inspection Report

# A Forest Practices Inspection was conducted on 2021-521-12374 (c)

Operation Name: Little Hawk

Inspection Date: 4/22/2022

Operation Status: Active Operation

ODF Contact Details:

Inspected by: Ashley Lertora ODF Office: Astoria

Ashley.M.Lertora@oregon.gov 92219 Hwy 202

Astoria, Oregon 97103 (503) 325-5451

## **NOAP Contact Details:**

Notifier: Weyerhaeuser NW Oregon | Weyerhaeuser Company

Landowner(s): Weyerhaeuser NW Oregon | Weyerhaeuser Company

Timber Owner: WY NR NWOR | Weyerhaeuser NR

Unit: Activity: Operator:

Little Hawk Clearcut/Overstory Removal Mike Falleur | F&B Logging

<

Operations observed were in compliance at the time of this inspection.

## Inspection Notes:

timing. use/maintain natural vegetation in ditches. Logging and haul route are in good shape. Ditch cleaning during a wet month is not the best Settling ponds are doing their job. Try to











# <u> 2021 Operator Recognition Program – Nomination Form</u>

AWARD CATEGORY: Operator of the Year

REGION (NW/SW/East): Northwest

Astoria

NOMINATED BY: Bryce Rodgers / Ashley Lertora

# OPERATOR INFORMATION AND MAILING ADDRESS:

Operator Company Name: F & B Logging Company Address: 32315 lxxlog, Acres Lane Warrenton, Or 97146 Company Phone No. (503) 738-2576

Company Email: mikefalleur@live.com

Company Primary Contact Name (Owner): Mike Ealleur

Contact Cell Phone No. (503) 738-2576

Contacts Email: mikefalleur@live.com

Operation Information (Operation as example of work with RFPC tour)

Activities: Harvest (X) Site Prep ( ) Reforestation ( ) Road Construction ( )

Stand Management (\_) Other ( )

Date of Operation: 01/2021

NOAP No. 2020-521012983c

between MP 16 and 17 on Highway 26, near Camp 18 Restaurant. Location of Operation (Legal Desc & Landmark): T5N R8W Sec 11, W.M. Clatsop Co. OR The operation is near the 3.mile marker off East Humbug Logging Road. East Humbug is

General Description of Operation: This is a 117.5 acre ground based logging unit. The name of the operation is 2020-521-13848 - Shovelin.

What were the protected resources involved and efforts involved: The operation was along a large Type F and a medium SSBT stream. Efforts involve digging settling ponds and pumping the water from the settling out in the unit and away from the SSBT. An excavator, volume pump, firehose and sediment filters were implemented

## Criteria of Award Nomination

Describe Operator's Consistency in performance over the years (use examples):

Over the years, F & B logging has proven to be a conscious logger. Owner Mike Ealleur walks every unit prior to logging. He will find areas of concerns then requests a preoperations meeting with the Harvest Manager, Roads Engineer and Stewardship Forester to try and come up with preventative ways to protect water quality. Without prompting, he will that information with the Landowner and the STATE. shut down shovel logging and log haul operations during significant rain events and shares BMP's are in place before any

operation, without having to be reminded. prior to moving equipment out of the unit. Mike will also ask for post operations inspections

Describe the *Difficulty* and complexity of the operation nominated as well as past operations in regards to protection of forest resources:

spots that could deliver sediment. the area of operation, they are also monitoring the entire haul routes looking for potential based logging during winter adjacent to fish streams. Not only are they consciences about On numerous occasions, F&B logging has been put in situations where they are ground

Describe how the operator was <u>Innovative/Extra Efforts</u> (including matching equipment to the job) or used extra effort on this operation and then Past Operations:

work to run the pump. very successful at preventing sediment from entering a stream, at times bringing his wife to into a hose and run that under the road through the cross drain culvert and expel the water volume pump to get water away from a live stream. The idea was to capture the dirty water onto the slash and away from any stream. See attached photos. Since then, he has been Back in 2015, Mike came up with idea of digging a hole for a settling pond and setting up

Describe Results in resource protection and forest management benefits

shovel log areas of concern. They develop solutions along the haul route to enable them to Mike has been able to continue working during wet weather conditions with the same results. With the right planning, they have been able to prevent soil rutting by picking the right days to continue hauling through the wet season and shut off long haul when the conditions get worse

Describe the Financial Risk assumed by the operator as well as how much influence the landowner had on this operation:

necessarily influenced by Weyerhaeuser, but rather is supported by Weyerhaeuser by the F&B logging suffers financial risk by choosing to shut down logging and hauling. Mike is the one who makes the decision to shut down his operations. We do not believe he is

OTHER INFO that should be known for consideration to help form a solid picture of your

and attend local and regional trainings hosted by ODF and industry. of employees that are well trained and skilled in their jobs. They are AOL Certified Loggers valued by the landowners/tree farms who have employed them. Mike has a very stable team this company and has maintained a standard of excellence and consistency that is highly employees at F&B Logging are worthy of receiving Operator of the Year for NWOA. I have worked with F&B logging for close to 25 years. Mike is the second generation to lead Mike and all his Ashley

٦

## Landowner of Operation listed above:

Agency/Company: Weyerhaeuser Contact Name: Craig Sorter

Title: Harvest Manager

Email: craig.sorter@weyerhaeuser.com

Phone No. (503) 737-2367

#### Nominator(s):

Name: Bryce Rodgers

Agency/Company: Oregon Dept. of Forestry
Title: Stewardship Forester
Email: Bryce.rodgers@oregon.gov
Phone No. <u>(503</u>) 298-0346

Name: Ashley Lertora

Agency/Company: Oregon Dept. of Forestry

Title: Stewardship Forester

Email: Ashley.m.lertora@oregon.gov Phone No. <u>(.503</u>) 338-8442

### F&B Logging

their body of work over several years within Northwest Oregon. once again like to support the nomination for F&B, not because of one job but for typical leading to a field visit for any needed clarification. In conclusion I would harvest units are brought to the attention of the local Stewardship Foresters pumps to direct dirty ditch water away from entering waters of the state to keep entering waters of the state. F&B has become very creative with the use of routes and active jobs for any issues with dirty water and the potential for it for the award in my opinion. Both Mike and Kenny consistently monitor haul commitment to adhering to the Forest Practices act is what merits consideration self-leveling logging shovel. While they have embraced technology their fully mechanized with the purchase of a grapple for its Yoder and the addition of a Side Rod Kenny Russell, F&B checks all these boxes. F&B has worked to become rules and be very productive. Under the leadership of Owner, Mike Falleur and several years. To reach Core Contractor status, Weyerhaeuser requires that its I am writing this letter in support of F&B Logging being nominated for Logger of need to shut down due to weather events. Additionally, any issues with future hauling. But if this technique does not work production never supersedes the loggers be safe, be good stewards of the land by following all Forest Practices been a core contractor with Weyerhaeuser in Northwest Oregon for the last Year by the Oregon Department of Forestry, Astoria District. F&B Logging has

Thanks for your consideration.

Craig Sorter, Harvest Manager, Northwest Oregon



# NOTIFICATION OF OPERATIONS/PERMIT TO OPERATE POWER-DRIVEN MACHINERY (NOAP)

Notification Number: 2020-521-12983C

Operation Name: 13848 - Shovel'n



# This NOAP includes the following for the lands described in the NOAP:

The notifier has given notice to the State Forester that an operation will be conducted

operate power-driven machinery. The Oregon Department of Forestry or local Forest Protective Association has issued a permit to use fire or

The notifier has given notice to the State Forester and the Department of Revenue of the intent to harvest timber.

Date NOAP Submitted: Person Submitting the NOAP: Nehalem Tree Farm December 11, 2020 This NOAP was CONTINUED on 1/6/2021 and will expire on 12/31/2021

Report Generated: June 14, 2021

#### Notifier Comment

Ashley, please grant us a waiver to start harvest operations prior to the 15 day waiting period

### 15-Day Waiting Period

You must wait at least 15 days after successful submittal of this NOAP before starting the activities in the NOAP (see wait the full 15 days unless the Stewardship Forester notifies you that you may start sooner. OAR 629-605-0150(1)). You may ask the Stewardship Forester to waive this 15-day waiting period, but you must

(503) 717-8288	WY NR NWOR  If timber is harvested, the party owning the timber at the weyerhaeuser NR  PO Box 667  Oregon timber taxes.	Timber Owner Notice to Timber Owner	Nehalem Tree Farm Weyerhaeuser Company PO Box 667 Longview, Washington 98632 (360) 442-4307 Reforestation may be required after timber harvesting. The Oregon Department of Forestry may conduct on-site inspections for compliance with forest practice and fire protection laws. Land use conversion to non-forest use is subject to other state and local regulations, which may affect use or development of a site.	Landowner(s) Notice to Landowner(s)	Astoria Contact Name: Craig Sorter 92219 Hwy 202 Phone: 503-717-8288  Astoria, Oregon 97103 Phone: (503) 325-5451 Stewardship Forester. Ashley Lertora Email: ashley.m.lertora@oregon.gov	Oregon Department of Forestry Contact Info Operator's Fire Emergency Contact
----------------	--------------------------------------------------------------------------------------------------------------------------	-------------------------------------	--------------------------------------------------------------------------------------------------------------------------------------------------------------------------------------------------------------------------------------------------------------------------------------------------------------------------------------------------------------------------------------------------------------------------	-------------------------------------	-------------------------------------------------------------------------------------------------------------------------------------------------------------------------------------------	------------------------------------------------------------------------------

information, contact the Stewardship Forester or see OAR 629-605-0170. Written Plan requirements. Written Plans have a waiting period separate from the NOAP waiting period. For more the local Oregon Department of Forestry office). The Stewardship Forester may notify you of other resources or Conditions or Units below unless waived in Technical Note #10 Statutory Written Plan Waiver (available here or at A Written Plan (in addition to this NOAP) is required before starting activities near the Resources listed under Site

## Formal Comments from Oregon Department of Forestry

Ashley Lertora on 12/21/2020

Operations more than 100 ft from all streams may begin. ODF&W is currently reviewing the stream survey data

## Site Conditions (reported by the Notifier)

Stream within 100 feet of area.

Slope of steepest 1/3 area: 40 %.

#### Notices

landowner and timber owner. enter someone's land or remove forest products. Anyone doing so must first obtain permission from the Permission from Landowner and Timber Owner Required: Submitting this notification does not give permission to

applications near or into streams or other water bodies! Pesticide users must be sure the label that comes with the for information on allowed uses of pesticide products. pesticide product allows the planned use! Contact the Oregon Department of Agriculture <u>here</u> or at 503-986-4635 Pesticide Use: Pesticide users must follow all pesticide product label requirements, including any that prohibit

OAR 437-007-0230 - Power Line Safeguards. Identification tags are located on each pole. overhead utility lines contact the local utility in accordance with ORS 757.805 - Oregon's Overhead Safety Act and Operations Near Utility Lines: If you are conducting timber harvesting or road construction within 100 feet of

coordinate with the appropriate utility companies to locate underground utility lines that may be affected by your construction, or any other activities involving excavation that may affect an underground utility line. The Center will Call the Oregon Utility Notification Center at 811 at least 2 business days before starting timber harvesting, road

Resources Department and the Oregon Department of Fish and Wildlife (see ORS 537.141). mix pesticides or for slash burning, you must provide a copy of this NOAP to the local offices of the Oregon Water Using Water for Pesticides or Slash Burning: If you plan to use on-site water (water from a stream, for example) to

activity takes place. A new NOAP may be required NOAP Changes: The notifier must inform the Oregon Department of Forestry of any changes in a NOAP before the

Notification system or contact ODF for more details. Subscribers: There may be subscribers to this Notification. Please see Notification Summary page within the e-

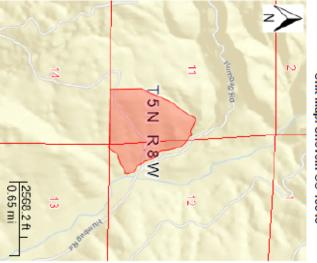


Unit 1 of 1: Shoveln CC 13848			
117.5 acres Clatsop County(s) T5N R8W Sec12, T5N R8W Sec13	T5N R8W Sec11,T5N R8W Sec12,T5N R8W Sec14,T5N R8W Sec13	_	Regulated Use Area: NW-2
Operator: Activ Mike Falleur Start F&B Logging Rem 32315 Ivyloo Acres Lane Warrenton, Oregon 97146 (503) 861-1251	Activity: Clearcut/Overstory Removal Start: 12/28/2020 End: 12/31/20 Remarks:	21	Method(s): Cable, Ground Quantity: 3100.00 MBF


Resources on or near this Unit	
Statutory Written Plan required within 100 feet of	Statutory Written Plan required within 300 feet of
East Humbug Creek: Large - Type F Stream	
Unknown: Medium - Type F Stream	
Unknown: Small - Type F Stream	
Unknown: Small - Type F Stream	
Unknown: Medium - SSBT Stream	

#### Notes:

- A statutory written plan is required for operations within 300 feet of Estuarine or Marine Wetlands, not 100 feet as may be shown above.
   Contact your Stewardship Forester about streams not shown on the map.



Unit Map: Shoveln CC 13848



11 December 2020

Stewardship Forester Oregon Dept. of Forestry

REGARDING: Written Plan for clearcut harvest

Unit Name: Shovel'n

Harvest Unit Number: 13848

topography, and adjacent resources. and is scheduled for harvest winter 2020. The attached map shows unit boundaries, Clatsop County, Oregon. This harvest unit is comprised of approximately 118 acres clearcut harvest unit called "Shovel'n", located in Section 11 of T05N R08W in The following written plan addresses the protection of resources for a proposed

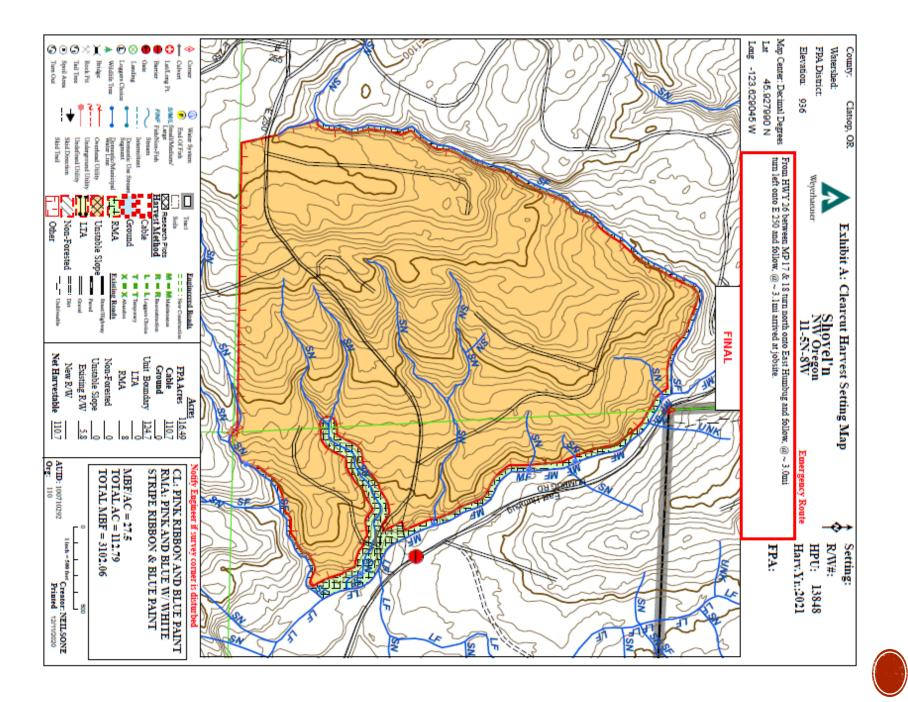
stream with a 100' buffer, the south by a SF stream with a +/-25' buffer, SN stream, & a with a +/-25' buffer, the east by a MF-SSBT stream with a +/-40' to 80' buffer, & a LF Wildlife Leave Trees for the harvest unit. No harvest activity will occur in the RMA flagged in pink and blue/white candy stripe ribbon & blue paint. The RMA contains the cutline. The SF stream in the unit is buffered with a 50' buffer. The RMA buffers are Shovel'n is bounded on the west and north by a cut line, SN stream, & SF stream

protected, to the best of capability, with the retention of ground vegetation within 20-feet temporary crossing shall be removed immediately after use. made of logs or other suitable material will be located at a stable, narrow location. The of either side. Should equipment cross a Small Type-N stream, a temporary crossing This harvest unit also contains several Small Non-Fish streams that shall be

disturbance and impacts to public/state resources. within the RMA will remain in the RMA. Operations will occur in a manner to minimize Efforts will be made to minimize disturbance within the RMA during this process. Trees cable systems. To achieve deflection, skyline corridors may extend across the RMA The unit will be harvested with a combination of ground-based and high-lead

has been notified and a new operating plan has been developed. may potentially be compromised, operations will stop until conditions improve or ODF Should any activity or weather condition arise where the protection of resources

Ryan V. Rohr











#### NORTHWEST OREGON REGIONAL FOREST PRACTICES COMMITTEE: NEXT STEPS

- Viewing Nomination video
- Utilize the score card to score each of the nominations
- Committee members discussion for Operator of the Year
- Committee members vote for selection of Operator of the Year
- Committee members discussion on Merit Award awards for any Operator of the Year nominee not selected as Operator of Year winner
- Vote for Merit Award recognition winners





