SFAC Tour - Santiam State Forest

June 1, 2023

Tour Stops

- Lyons Office
- Fern Ridge Forest Operation
- Santiam Horse Camp (REI)
- Pole Vault Forest Operation (Completed)
- Camp Six Reforestation (If time allows)
- Potato Hill
- Lyons Office

Lyons Office 0900-0915

- Tour Stop 1
 - o Good meeting location with ample parking for carpooling
 - o Circle up in the parking lot for logistics, facilities, meet and greet, etc.
 - o Handouts: 10 year District Fire Map, Agenda
 - o Logistics: Lunch pickup from Trexler's, Water, Hardhats, Rain Gear
- Travel to Fern Ridge = 15 minutes

Fern Ridge Forest Operation 0930 - 1045

- FY22 Post-fire restoration forest project
 - o Presented at SFAC during planning process
 - Discussion on implementation of project, forest management practices, future monitoring, REI plans and implementation
 - o High public engagement on the entirety of operation
 - o 4-way intersection is the main discussion area
 - o Handouts: Map
- Travel to Santiam Horse Camp = 30 minutes

Santiam Horse Camp & Lunch 1115 - 1300

- REI restoration work at Horse Camp and surrounding trail system
 - o Handouts: Pictures of immediate post-fire condition
 - o Comparison of operations
 - o Partnerships with local groups and communities
- Lunch Spot
 - o Facilities, Discussion
- Travel to Pole Vault = 15 minutes

Pole Vault 1315 - 1400

- FY19 Completed Sale
 - Thinning prescription for DFC Older Forest Structure, additional contract specifications for diameter class distribution and legacy components, premium paid for specialty product removed
 - o Inside Draft Habitat Conservation Area
 - o Handouts: Map, Timber Sale Specifications
- Travel to Camp Six = 15 minutes

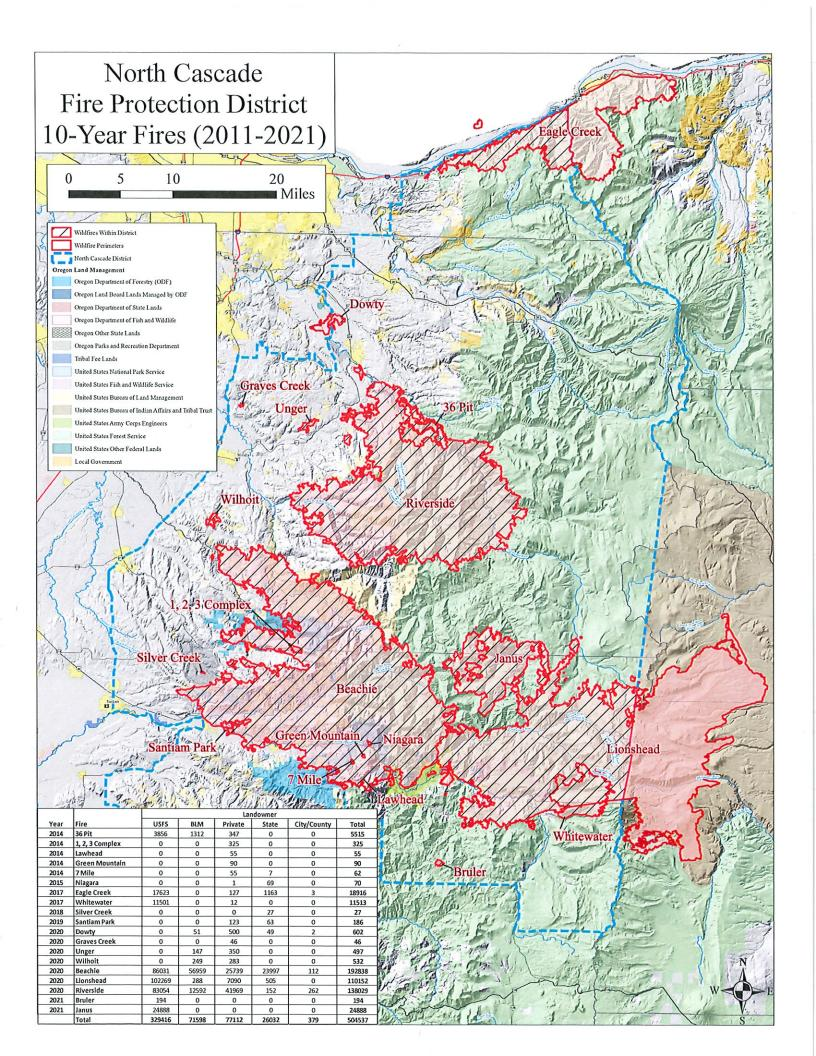
Camp Six 1415 – 1430 (TBD Depending on Time)

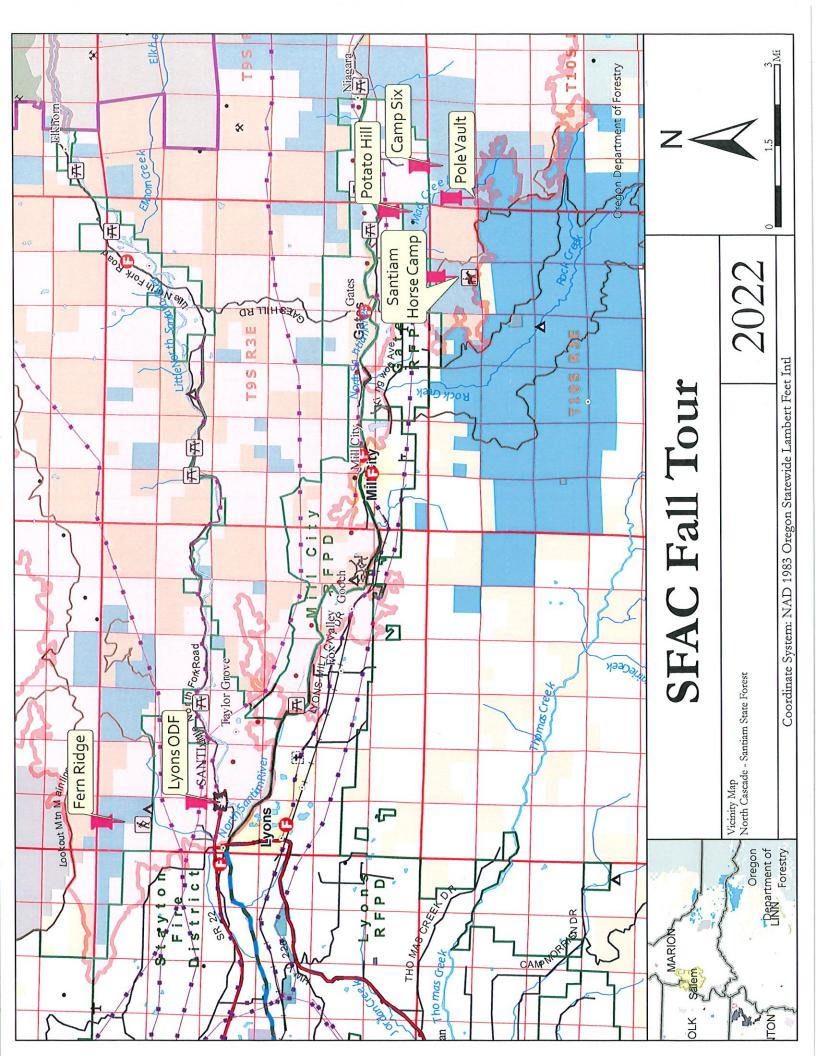
- FY16 Timber Sale
 - o Reforested in FY17 with no site prep due to procurement of helicopter
 - o Spring release treatment in 2018
 - o Spring release treatment in 2020
 - o High severity fire in 2020
 - o Replanted in FY21
- American Forests, Potential Carbon Project
- Travel to Potato Hill = 15 minutes

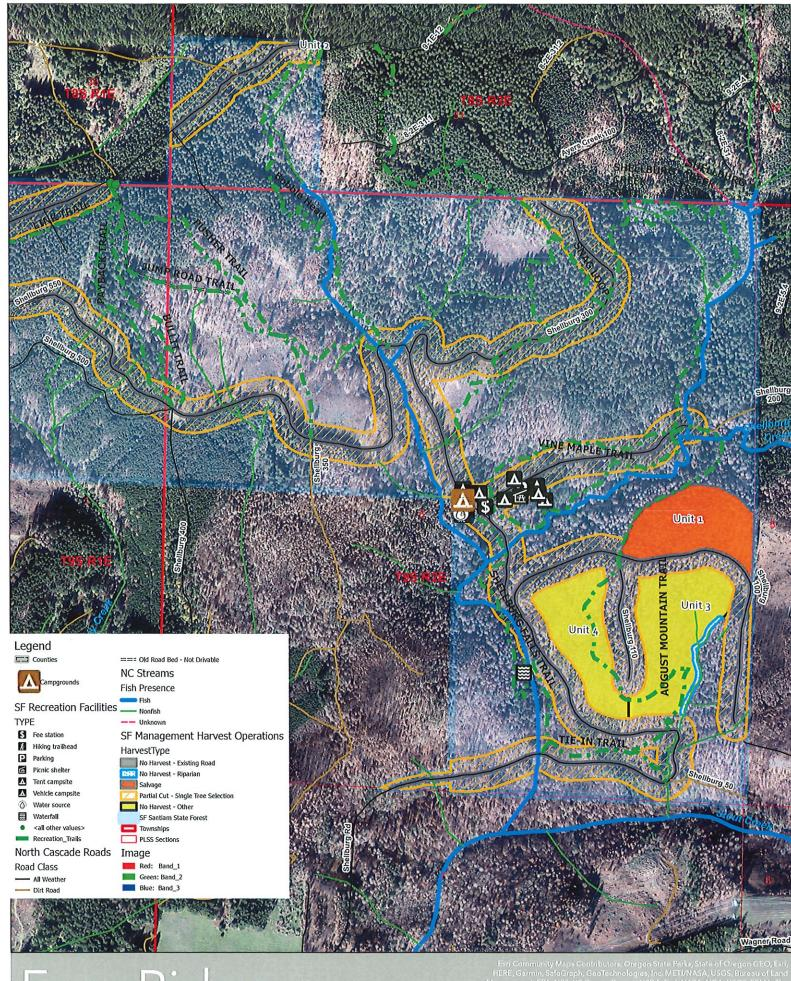
Potato Hill 1445 - 1515

- Large landscape view
- · Discussion, Questions, Review
- Travel back to Lyons = 45 minutes

Lyons Office @ 1600








Fern Ridge

Esn Community Maps Contributors, Oregon State Parks, State of Oregon GEO, Esn HERE, Garmin, SafeGraph, GeoTechnologies, Inc. METI/NASA, USGS, Bureau of Lan Management, EPA, NPS, US Census Bureau, USDA, Esri, NASA, NGA, USGS, FEMA, Th Oregon Department of Forestry GIS data is derived from a variety of sources. The digital data and their documentation have been reviewed for accuracy and completeness however. The Oregon Department of Forestry and its representatives make no warront.



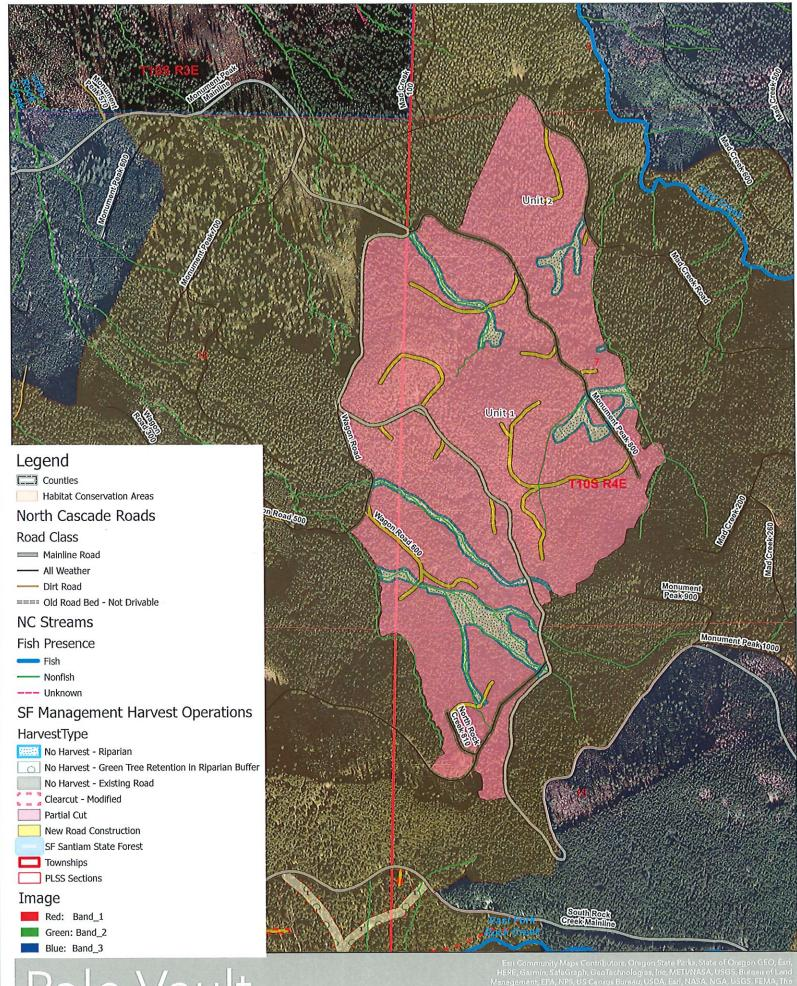




Pole Vault

FY2019 Completed Timber Sale

- 268 acres of Partial Cut and 10 acres of R/W to facilitate new road construction located within Linn County
- DFC = Older Forest Structure
- Current structure calculated as Layered
- Sale Sold 6/20/19 for \$957.17/MBF
 - o Total Volume Hauled 6.4 MMBF
 - 5.7 MMBF Poles
 - 0.7 MMBF Sawlogs
 - o Approximate Total Revenue just in Poles = \$5,455,869
- Thinning Rx
 - o Large Diameter cap above 30" DBH
 - o Snags Reserved
 - o Additional down wood through log processing
 - o 160 -220 square feet of basal area per acre retention



Pole Vault

Esri Community Maps Contributors, Oregon State Parks, State of Oregon GEO, Est HERE, Garmin, SafeGraph, GeoTechnologies, Inc., METV/NASA, USGS, Bureau of Lan Management, EPA, NPS, US Census Bureau, USDA, Esri, NASA, NGA, USGS, FEMA, If Oregon Department of Forestry GIS data is denved from a variety of sources. The digit data and their documentation have been reviewed for accuracy and completenes.