

#### Land and Water Conservation Fund Grant Program 2023 Grant Application Webinar

Oregon Parks & Recreation Department Presented by: Nohemi Enciso







#### **Nohemi Enciso**

LWCF Grant Program Coordinator (503) 480-9092 nohemi.enciso@oprd.oregon.gov





#### Agenda

- -General Overview
  - Program overview
  - Eligibility (applicants, project types)
  - General Application requirements
- -2023 LWCF Application
  - Schedule
  - Available funding and grant requests
  - Open Project Selection Process
  - Scoring criteria
  - Application tips / Common pitfalls
  - Oregon Outdoor Recreation Committee
  - Grantee responsibilities

-Post-Award Responsibilities

- -Contact Us
- -Questions





# Land & Water Conservation Fund Grant Program

- Passed by Congress in 1964
  - To create parks and open spaces
  - Protect wilderness, wetlands, and refuges
  - Preserve wildlife habitat; and
  - Enhance recreational opportunities









# Land & Water Conservation Fund Grant Program

Parks or recreation areas acquired or developed with LWCF assistance (in whole or part) are referred to as "LWCF-assisted areas" and/or "LWCF boundary areas."

The entire LWCF boundary area gets committed to public outdoor recreation use in perpetuity.





# LWCF Act – Conversion Policy

Section 6(f)(3) of the LWCF Act (now codified at 54 U.S.C. § 200305(f)(3)) and its implementing regulations at 36 C.F.R. Part 59 requires that:

no property acquired or developed with LWCF assistance shall be converted to other than public outdoor recreation uses without the approval of the Secretary of the Interior, and

# only if the Secretary finds it to be in accordance with the then existing SCORP

and only upon such conditions as the Secretary deems necessary to assure the **substitution of other recreation properties of at least equal fair market value and of reasonably equivalent usefulness and location**.





#### **One Fund, Two Programs**

#### Federal Side

## State Matching Grant Program

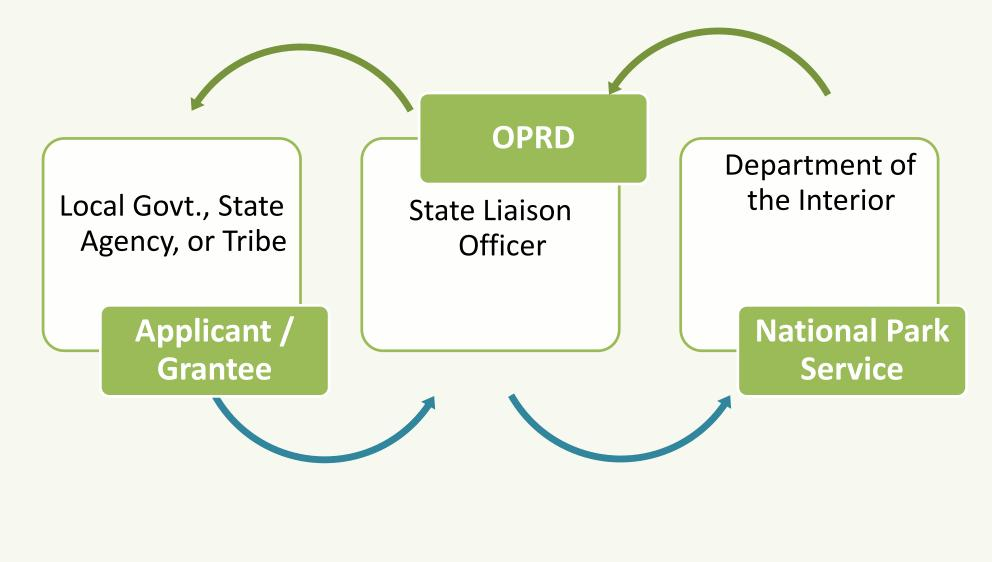
Land acquisition for the natural, cultural, wildlife, and recreation management objectives of federal land management agencies Matching grants to States and through States to local governments for the acquisition and development of public outdoor recreation areas and facilities





LAND & WATE CONSERVATIO

# **LWCF State Matching Grant Program:** Federal, State, Local Partnerships





# Eligibility





#### **Eligible Project Sponsors**

#### Local Government

Not less than 60% of our LWCF funds (after covering administrative costs).

- Cities (Municipal Corporations)
- Counties (Political Subdivisions)
- Parks and Recreation Districts
- METRO
- Port Districts
- Federally recognized Indian Tribes





#### **Eligible Project Sponsors**

State Government

Up to 40% of the remainder to state agencies.

- Oregon Parks and Recreation Department
- Oregon Department of Forestry
- Oregon Department of Fish and Wildlife
- Oregon Department of State Lands






#### **Eligible Project Types**

- Land Acquisition
- Development



- Major Rehabilitation and/or Renovation
- Acquisition & Development (Combination)









# **Ownership / Control of Property**

Facilities may be developed on land and water that is:

- Owned in fee simple by the sponsoring agency (Deed)
- Leased land or Easements that provide permanent control of the property.
  - Leased from Federal Government with no less than 25 years remaining on the lease and is not revocable at will; **OR**
  - Leased from one public agency to another for 25 years or more, provided that safeguards are included to adequately ensure the perpetual use requirement contained in the LWCF Act.





Acquisition of lands and waters, or interests therein may be accomplished through purchase, transfer or by gift.



Keizer Rapids Community Park, City of Keizer





Eligible acquisitions:

- New areas
- Additions to existing parks, forests, wildlife areas, beaches or other similar areas dedicated to public outdoor recreation





- Natural areas and preserves may be acquired but must be open to the general public for outdoor recreation use to the extent that natural attributes of the areas will not be seriously impaired or lost
- LWCF assistance may be used to acquire only modest structures which are to be used primarily for outdoor recreation or outdoor recreation support activities.





- Funding may be used to acquire property for which development of outdoor recreation facilities is planned at a future date.
- In the interim, between acquisition and development, the property must be open for those public recreation purposes which the land is capable of supporting or which can be achieved with minimum public investment.





Ineligible acquisitions:

- Historic sites and structures
- Museums and sites to be used for museums or archeological excavations
- Areas and facilities to meet a public school's minimum site size requirements
- Areas and facilities designed to be used primarily for semi-professional and professional arts and athletics
- Lands, areas, and facilities to be used solely for preservation or production of wildlife; other wildlife areas that exclude the public; and fish hatcheries (such areas may be eligible if they will be open to the public for compatible recreation uses and development)





Ineligible acquisitions:

- Areas for indoor facilities
- Areas with railroad "hardware," trestles, stations, yards
- Site containing luxury lodges, motels, restaurants
- Agricultural land primarily for preservation in agricultural purposes
- Federal surplus property





## **Uniform Relocation and Assistance**

• All acquisitions with LWCF assistance must be conducted in accordance with the applicable provisions of Public Law 91-646, the Uniform Relocation Assistance and Real Property Acquisition Policies Act of 1970, as amended.


• Implementing regulations: 49 CFR Part 24





#### Appraisals

The Uniform Appraisal Standards of Federal Land Acquisitions (UASFLA), commonly referred to as the "Yellow Book," shall be used by state and local appraisers in the preparation of appraisals for federal LWCFassisted acquisitions, donations if used for a federal match, and land exchanges for conversions.







## Appraisals

- Must have been completed within the last 12 months
- Appraisals should be reviewed by a qualified appraisal reviewer (Desk Appraisal)
- Appraisal and the Appraisal Review are due at application deadline
- Waiver valuation may be used instead of an appraisal if the property is valued under \$25,000
- See Federal LWCF manual (chapter 4.7.c.)





## **Appraisals – Important Reminders**

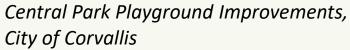
- Appraisal & appraisal review within the last 12 months
- UASFLA (Yellow Book) appraisal
- Proof of willing seller/donor
- Development within 2-3 years of acquisition
- Do not close on the property prior to receiving the grant, unless you have been granted a Waiver of Retroactivity (retroactive costs are incurred at the risk of the applicant).





# **Development / Rehabilitation Projects**









- May consist of one improvement or a group of related improvements designed to provide <u>basic</u> facilities for outdoor recreation including:
  - Facilities for access, safety, health and protection of the area;
  - Required for the outdoor recreation use of the area.
- Construction, renovation, site planning, demolition, site preparation, and architectural services





Eligible projects include but are not limited to:

- Sports and playfields
- Picnic facilities
- Trails
- Swimming facilities
- Boating facilities
- Fishing/hunting facilities
- Camping
- Community gardens
- Support facilities, and more...



River Forks Park, Douglas County





Ineligible projects:

- **Indoor facilities** such as community centers, historic buildings, meeting rooms, maintenance buildings and equipment.
- Routine maintenance / repair includes work such as cleanup, painting, and minor repairs of buildings, structures, equipment and utilities for maintaining facilities.
- **Professional facilities** and areas designed for semi-professional arts or athletics.
- **Exhibit areas** for academic, historic, economic, entertainment or non-recreational purposes.
- Exclusive use areas only open to one particular group / organization
- Acquisition of historic sites, archaeological sites, historic structures and museums.
- Acquisition of land to help meet public schools minimum site size requirement.
- **Equipment** to be used for the maintenance of outdoor recreation areas and facilities, including automotive equipment, tractors, mowers, other machinery, and tools.





Ineligible projects: Support facilities or portions of support facilities which contribute primarily to public indoor activities such as:

- Meeting rooms
- Auditoriums
- Libraries
- Study areas
- Restaurants
- Lodges

- Motels
- Luxury cabins
- Furnishings
- Food preparation equipment
- Kitchens
- Equipment sales areas





#### Rehabilitation

- Major rehabilitation means the repair, restoration, or reconstruction of facilities
  - Facility is beyond its normal **life expectancy** or obsolete
  - Destroyed by fire, natural disaster or vandalism
  - Does not meet health and safety code / requirements (building code changes)
  - Requires rehabilitation to ensure critical natural resource
     protection
  - Does not meet access requirements of the American with Disabilities Act
  - Changing recreational needs dictate a change in the type of recreation area or facility required





#### Rehabilitation

- Major rehabilitation projects **do not** involve routine maintenance or repair work.
- Routine maintenance/repair includes work such as cleanup, painting, and minor repairs of buildings, structures, equipment and utilities merely maintaining portions of such facilities in a sound and useful state.





# Boundary Maps and Site Plans





- The LWCF boundary map must clearly delineate the area to be included under the conversion provisions of Section 6(f)(3) of the LWCF Act.
- LWCF boundary area normally exceeds that actually receiving LWCF assistance so as to assure the protection of a viable recreation area.
- The entire LWCF boundary area gets committed to public outdoor recreation use in perpetuity.





#### Conversions

Situations that trigger a conversion include:

- Property interests are conveyed for private use or non-public outdoor recreation uses.
- Non-outdoor recreation uses (public or private) are made of the project area or a portion thereof, including those occurring on pre-existing rights-of-way and easements, or by a lessor.
- Unallowable indoor facilities are developed within the project area without NPS concurrence, such as unauthorized public facilities and sheltering of an outdoor facility.
- Public outdoor recreation use of property acquired or developed with LWCF assistance is terminated.





 The LWCF boundary area must encompass a viable public outdoor recreation unit that is capable of being self-sustaining without reliance upon adjoining or additional areas not identified in the scope of the project.





#### Must include:

- Official park/site name, location
- Assessor's Parcel Number(s) / Deed References / Sufficient detail to legally identify the park boundary
- LWCF grant(s) number(s)\*
- All known outstanding rights and interests. Known easements, deed/lease restrictions, reversionary interests etc.
- Total acreage of the encumbered area
- North arrow
- Signature of project sponsor\*
- Avoid using color as the only means to delineate areas



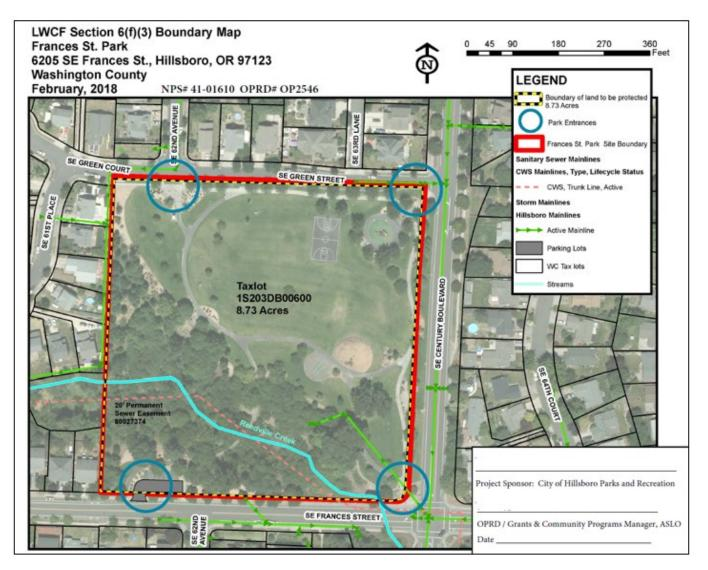


#### **Helpful to Include:**

- Satellite/aerial view
- Key/Legend that clearly identifies map symbols
- Map Scale
- Project Name
- County, State
- Latitude and Longitude point(s) of park entrance(s)
- Other/Previous Park Names
- Parcel/Deed Reference Number
- Previously Encumbered Acres
- Newly Encumbered Acres (Project #)



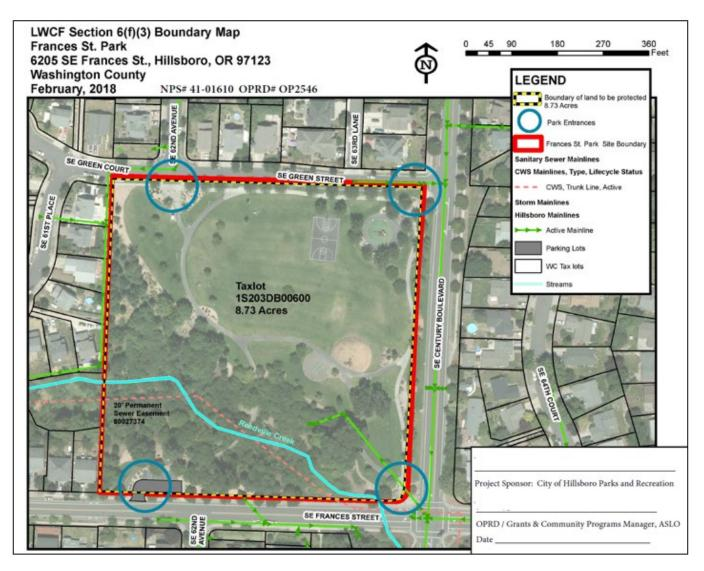
# LWCF Boundary Map – Example 1



#### Must include:

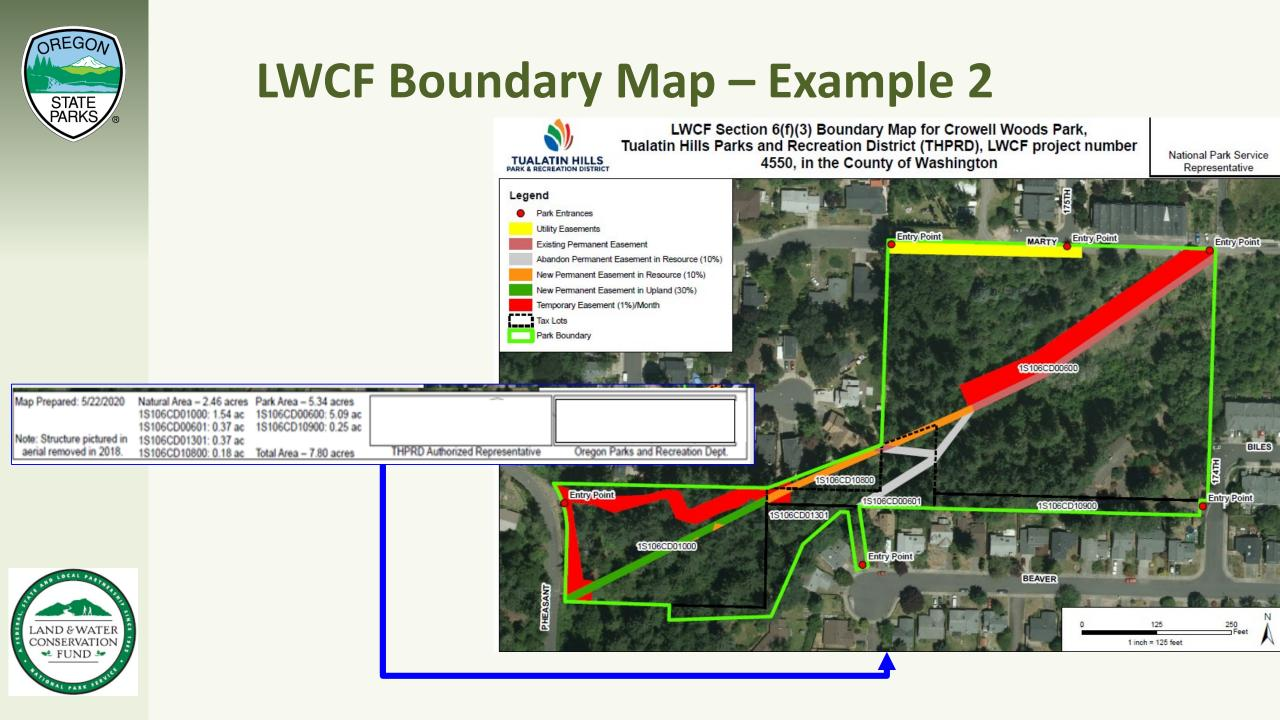
- Park/Site Name
- ✓ Site Location
- ✓ Assessor's Parcel Number(s) / Deed References / Sufficient detail to legally identify the park boundary LWCF Project Number
- ✓ North Arrow
- ✓ (A)SLO Signature and date
- ✓ Known easements, deed/lease restrictions, and reversionary interests
- [] Including areas under lease with name of lessor(s) and lessee(s), and term remaining on the lease(s)
- ✓ Total Acreage of the encumbered area
- $\checkmark$  Avoid use of color as the only means to delineate areas

# LWCF Boundary Map – Example 1



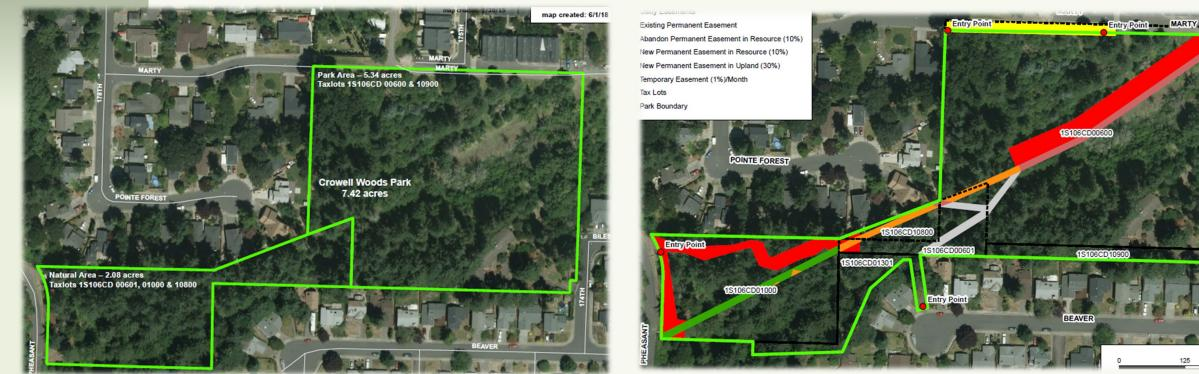
### Helpful to include (but not required):

- ✓ Key/Legend that clearly identifies map symbols
- ✓Map Scale
- [] Project Name
- 🗸 County, State
- [] Latitude and Longitude point(s) of park entrance(s)
- [] Other/Previous Park Names
- [] Parcel/Deed Reference Number
- [] Past LWCF Grant(s) #
- [] Previously Encumbered Acres
- ✓ Newly Encumbered Acres (Project #)





## LWCF Boundary Map – Example 2 cont.



Proposed boundary with grant application, 2018

Final boundary upon project closeout, 2020 (Included additional parkland acquired prior to grant closeout)





# LWCF Boundary Map Example 3





Amazon Community Park Playground Renovation Project NPS# 41-01599 LWCF 6(f)(3) Boundary Map OPRD# OP2535





# **LWCF Boundary Map - Example 4**

#### **Proposed LWCF Boundary Map, Sander Estate Park** LWCF Boundary Billick Park Taxlots Public ROW (50' West, 10' North, 25' East) DUNDEE Public Utilities easement (8') SW 7th St LWCF Boundary derived from 2021 tax lot SW 5th St information Project Sponsor: Chehalem Parks and Recreation District Location: 359 SW 5th Street, Dundee, OR, 97115 Acres: 6.7 LWCF projects within boundary: 41-01635 Chehalem Park and Recreation District Signature of authorized official: Date: Oregon Parks and Recreation Department Signature of authorized official:

140 Feet

Date:







## **Site Plan**

### Helpful to Include (But not required):

- Type and location of proposed facilities and existing facilities
- Area of Potential Effect (APE)
  - All ground disturbing activity to be performed
- Overlay of known Floodplains (if present)
- Overlay of known wetlands (if present)
- Overlay of known archeological sites (if present)
- Overlay of known critical habitat of Threatened and Endangered Species (if present)
- Overlay of known Easements and/or Leases (if present)

### Laws to bear in mind when drafting site development plans

- National Environmental Protection Act (NEPA)
- National Historic Preservation Act (NHPA)
- Endangered Species Act (ESA)
- Floodplain Management and Wetland Protection, Executive Orders 11988 and 11990
- Secretary of the Interior's Standards for Archeology and Historic Preservation





## Site Plan – Example 1

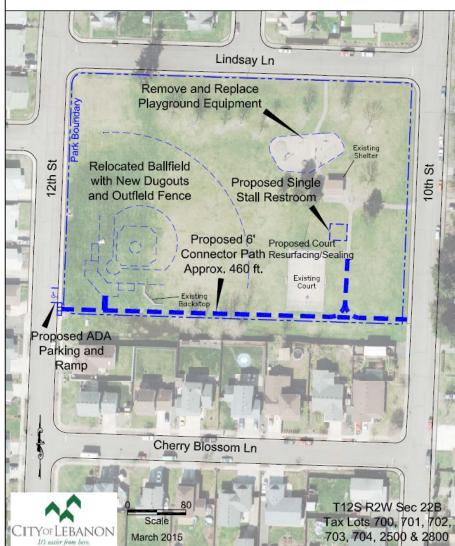




### Site Plan – Example 2

Submitted with grant application

Christopher Columbus Park Playground and Ballfield Rehabilitation Project: Site Map



### Site Development Plan

Area of Potential Effect
 Type and location of proposed facilities

### **Completed Site Plan:**

- ✓ Type and location of fundassisted facilities
- ✓Official park or site name
- Aerial/Satellite view
   Clearly outlined project area
- Labeled facilities
- Basic map components
- 🗸 Legend
- 🗸 North arrow
- 🗸 Scale
- ✓ Labeled cross streets

✓ Pre-existing vs newly constructed facilities and features

### Completed / "As-Built" Site Plan

### Submitted at grant closeout

Christopher Columbus Park Playground and Ballfield Rehabilitation Project: Site Map









### **Intergovernmental Consultation Steps:**

- 1. Complete the Application & Review Form (A&R)
- 2. Complete a Transmittal Memo/State Agency Review Form for each agency (State Natural Agency Review Instructions and Forms).
- 3. Email to each agency:
  - Transmittal Memo
  - Intergovernmental Consultation Form
  - A&R Form
  - Project Location Map and LWCF Boundary Map
- 4. Upload comments received from State Natural Resource Agencies to application.
- 5. Follow up with agencies if additional info is requested.

	ODF&W 🗆 DEQ	□ SHPO
AGENCY	CONTACT	SPECIAL REQUIREMENTS
<ul> <li>Oregon Dept. of Land Conservation &amp; Development (DLCD)</li> </ul>	Jon Jinings Community Dev. Spec. 1011 SW <u>Emkay</u> STE 108 Bend, OR 97702 541-325-6928 Jon Jinings@state.or.us	<ul> <li>Submit by email</li> <li>Contact if a dispute arises between the applicant and Planning Official completing th Land Use Compatibility Statement (LUCS).</li> <li>Jon will forward your packet</li> </ul>
Oregon Division of State Lands (DSL)	Chris Stevenson Jurisdiction Coordinator 775 Summer ST NE STE 100 Salem, OR 97301 503-788-762 christine.stevenson@dsl.state.or.us	the appropriate Regional Rep. * Submit by email * Allow 4 weeks for review Only submit projects with ground alteration * No resubmittals please Please include the following in County • Latitude/Longthue * County • Latitude/Longthue * Range • Tax Lot(s) * Section
Oregon Dept. of Fish & Wildlife (ODF&W)	Joy Vaughan Land Use & Waterway Alterations Coordinator 4034 Fairview Industrial DR SE Salem, OR 97302 503-947-6089 Joy, rvaughan@state.or.us	Submit by email     Allow 4 weeks for review     Joy will forward your review     request to the appropriate     district biologist.
<ul> <li>Dept. of Environmental Quality (DEQ)</li> <li>Northwest Region</li> </ul>	David Kunz 700 NE Multnomah St Ste 600 Portland, OR 97232 503-319-7273 kunz.david@deg.state.or.us	Submit by email     Allow 4 weeks for review     Serving Clatsop, Columbia,     Tillamook, Clackamas,     Multnomah, and Washington     Counties.
Western Region	Mary <u>Camarata</u> 165 E 7 <sup>th</sup> Ave STE 100 Eugene, OR 97401 541-687-7435 <u>mary.camarata@deq.state.or.us</u>	<ul> <li>Submit by email</li> <li>Allow 4 weeks for review</li> <li>Serving Yamhill, Polk, Marion Lincoln, Benton, Linn, Lane, Douglas, Coos, Curry, Jacksol and Josephine Counties.</li> </ul>





- State Natural Resource Agencies required to be contacted:
  - Dept. of State Lands (DSL)
  - Dept. of Fish & Wildlife (ODFW)
  - Dept. of Environmental Quality (DEQ)
  - State Historic Preservation Office (SHPO) OPRD will contact SHPO on your behalf
- Others, based on project type:
  - Example: Dept. of Forestry, State Marine Board, Dept. of Agriculture, etc.
  - Agency Contact list provides more information



State natural resource agencies use the consultation form to communicate requirements, such as permits needed, or other recommendations for improvement



- **Highly recommended** to start this right away!
- Must give agencies at least **30 days** to comment.
- State Natural Resource Agency contact list can be found in the LWCF application (under Files), in the Oregon LWCF Program Manual AND on the <u>LWCF website</u>.
   (Forms will be updated and available by 9/1/2023).

<ul> <li>Project Information</li> </ul>				
<ul> <li>Financial Information</li> </ul>				
<ul> <li>Supplemental Information</li> </ul>				
✓ 19 of 17 Required Attachments				
✓ 16 Files				

		INTERGOVERNMENTAL CONSULTATION FORM
TRAN	ISMITTAL MEMO	STATE AGENCY REVIEW
DATE:		A REVIEW OF A PROPOSED OUTDOOR RECREATION PROJECT FOR WHICH FEDERAL GRANT ASSISTANCE HAS BEEN REQUESTED.
TO:	(State/Federal Natural Resource Agencies)	
FROM:		
SUBJECT:		Project Name:
	requested (Land and Water Conservation Fund Program).	Applicant Agency:
Attached is a 1) an A	a copy of: Application & Revision (A&R) Form,	Requested Return Date: (INSERT DATE NO LESS THAN 30 DAYS FROM SUBMITTAL)
3) a pr	oject location map, oject boundary map, and ank State / Federal Agency Review form for the	To Agency Addressed: Comment is requested as part of a grant application for a federally funded program. Please reply within 30 days of receipt or notify me if additional time is needed. If no response is received, it is assumed that your agency has no comment.
(Project Na	me) project,	STATE AGENCY REVIEW AND COMMENT
in <u>(City or C</u>	County)	We have reviewed the project notice and have reached the following conclusions on its relationship to our
Brief Project	t Description:	plans and programs: thas no effect. We have a comment. Effects, although measurable, would be acceptable. It has adverse effects. (Explain in Remarks Section.) We are interested, but require more information to evaluate the proposal. (Explain in Remarks Section.) Additional comments for project improvement. (Attach if necessary). REVIEW AGENCY REMARKS:
		Agency:
We would and return o	ppreciate your review of the project and the accompanying documents, as well as f the enclosed State / Federal Agency Review form to our agency. If concerns	





- Application & Review Form (A&R) should be used to solicit Natural Resource Agency Comments
  - Can be "mostly complete" to solicit comments
  - Comments received from Natural Resource Agencies can be helpful in updating or completing your A&R Form
- A&R Form must be uploaded to your LWCF application (please submit as a Microsoft Word document)





### A&R Form, Section 3.C, Table 1:

If no impacts are anticipated or if the resource does not exist, please indicate so in the table next to the name of the resource.

#### EXAMPLE:

Table 1 – For each resource indicate if positive impacts or negative impacts are anticipated to result from the action or if further information is needed to determine the potential impact.

- + indicates positive impacts are anticipated to result from the action
- indicates negative impacts are anticipated to result from the action
- ? indicates further information is needed to determine the potential impact

Note from OPRD: if no impacts are anticipated or the resource does not exist, please indicate so in the table below next to the name of the resource.

Site Name:

	How will the project affect the following resources?	+	-	?
1	Air quality			
2	Circulation and transportation			
3	Climate			
4	Contamination or hazardous materials even if remediated			
5	Endangered species: (listed or proposed threatened or endangered) including associated habitat			
6	Environmental justice: minority and low-income populations			
7	Geological resources: soils, bedrock, slopes, streambeds, landforms, etc.			
8	Historic or cultural resources			
9	Invasive species			
10	Land use plans or policies from other agencies including tribes			
11	Lightscapes, especially night sky			
12	Migratory birds			
13	Recreation resources			
14	Socioeconomics: changes to tax base or competition with private sector			
15	Sound (noise impacts)			
16	Unique ecosystems, such as biosphere reserves, World Heritage sites, old growth forests, etc.			
17	Water quality and/or quantity			
18	Water: coastal barrier resources or coastal zones Does not exist			
19	Water: marine and/or estuarine			
20	Water: stream flow characteristics			
21	Water: wetlands and floodplains Does not exist			
22	Other important resources			





### A&R Form, Section 3.C, Table 2:

If you answer "yes" or "?" for any of the mandatory criteria, you must develop an EA or EIS regardless of your answers in table 1. Table 2 – This is a list of mandatory impact criteria that preclude the use of a categorical exclusion. If you answer "yes" or "?" for any of the mandatory criteria, you must develop an EA or EIS regardless of your answers in table 1.

#### Site Name:

	Will your proposal:	Y	N	?
1	Have significant negative impacts on public health or safety?			
2	Have significant negative impacts on unique natural resource or geographic characteristics such as historic or cultural resources; park, recreation, or refuge lands; wilderness areas; wild or scenic rivers; national natural landmarks; sole or principal drinking water aquifers; prime farmlands; wetlands; floodplains; national monuments; migratory birds; and other ecologically significant or critical areas?			
3	Have highly controversial environmental effects or involve unresolved conflicts concerning alternative uses of available resources?			
4	Have highly uncertain and potentially significant environmental effects or involve unique or unknown environmental risks?			
5	Establish a precedent for future action or represent a decision in principle about future actions with potentially significant environmental effects?			
6	Have a direct relationship to other actions with individually insignificant but cumulatively significant environmental effects?			
7	Have significant adverse effects on properties listed or eligible for listing in the National Register of Historic Places as determined by NPS?			
8	Have significant negative impacts to species listed, or proposed to be listed, on the List of Endangered or Threatened Species or have significant impacts on designated critical habitat for these species?			
9	Violate a federal law, or a state, local, or tribal law or requirement imposed for the protection of the environment?			
10	Have a disproportionately high and adverse effect on low income or minority populations (EO 12898)?			
11	Limit access to and ceremonial use of Indian sacred sites on federal lands by Indian religious practitioners or significantly adversely affect the physical integrity of such sacred sites?			
12	Contribute to the introduction, continued existence, or spread of noxious weeds or nonnative invasive species known to occur in the area or actions that may promote the introduction, growth, or expansion of the range of such species?			





### A&R Form, Section 3.C:

- Applicant completes questions 1-5
- OPRD completes the NEPA Pathway Recommendation

- 1. Have there been any previous NEPA/SEPA documents that are relevant to this project or this specific site?
  - a. 🗆 No
  - b.  $\ \square$  Yes Attach and summarize findings and include page number references below

11 of 15

VPS Form 10-904 (Rev. 11/2019) Vational Park Service OMB Control No. 1024-0031 Expiration Date 10/31/2023

- 2. Explain any negative or unknown impacts identified in Table 1 of the Environmental Resources Survey, or any boxes marked "yes" in Table 2 (mandatory criteria).
- 3. How was the information identified in the tables derived and what sources of data were used to justify the impact selection?
- 4. Who contributed to filling out the Environmental Resources Survey (include name, title, agency) and what qualifications do they have that provide the necessary resource expertise to determine impact significance?
- 5. List all required federal, state, and local permits/approvals needed for the proposal and explain their purpose and status.

#### NEPA Pathway Recommendation This is completed by OPRD.

Attach documentation of NPS concurrence with the recommended NEPA Pathway

□ This proposal qualifies for a Categorical Exclusion (CE). List: \_\_\_\_\_

□ This proposal requires an Environmental Assessment (EA), which is attached and has been produced in accordance with the LWCF Manual.

□ This proposal may require an Environmental Impact Statement (EIS).









1. **all iron and steel used in the project are produced in the United States**-this means all manufacturing processes, from the initial melting stage through the application of coatings, occurred in the United States;

2. all manufactured products used in the project are produced in the United States - this means the manufactured product was manufactured in the United States; and the cost of the components of the manufactured product that are mined, produced, or manufactured in the United States is greater than 55 percent of the total cost of all components of the manufactured product, unless another standard for determining the minimum amount of domestic content of the manufactured product has been established under applicable law or regulation; and



3. all construction materials are manufactured in the United States - this means that all manufacturing processes for the construction material occurred in the United States.



Construction materials includes an article, material, or supply that is or consists primarily of:

- non-ferrous metals;
- plastic and polymer-based products (including polyvinylchloride, composite building materials, and polymers used in fiber optic cables);
- glass (including optic glass);
- lumber; or
- drywall.

Construction Materials does not include cement and cementitious materials, aggregates such as stone, sand, or gravel, or aggregate binding agents or additives.

The Buy America preference only applies to articles, materials, and supplies that are consumed in, incorporated into, or affixed to an infrastructure project. As such, it does not apply to tools, equipment, and supplies, such as temporary scaffolding, brought to the construction site and removed at or before the completion of the infrastructure project. Nor does a Buy America preference apply to equipment and furnishings, such as movable chairs, desks, and portable computer equipment, that are used at or within the finished infrastructure project, but are not an integral part of the structure or permanently affixed to the infrastructure project.



For further information on the Buy America preference, please visit <u>www.doi.gov/grants/BuyAmerica</u>. Additional information can also be found at the White House Made in America Office website: <u>www.whitehouse.gov/omb/management/made-in-america/</u>



- Research product availability as part of your application process
- The Buy America preference applies to all project items paid for with LWCF funding, matching funds or donated materials
- Documentation of Buy America compliance must be obtained by Project Sponsors and may include, but is not limited to: heat mill certificates for steel and iron products, letters or statements from manufacturer, or alternate documentation provided by vendor.



• Documentation must be retained in the Project Sponsor's grant files and may be requested by OPRD and/or NPS.



### **Approved General Applicability Waivers:**

- <u>DOI Small Grants Waiver</u>: This general applicability waiver provides approval to waive the Buy America Preference when the total award amount of an agreement does not exceed the Simplified Acquisition Threshold, currently \$250,000. The small grants waiver was approved on February 21, 2023 and expires February 20, 2028.
- <u>DOI De Minimus Waiver</u>: This general applicability waiver provides approval to waive the Buy America Preference for otherwise covered infrastructure project purchases totaling up to 5% of the total applicable project costs, up to a maximum of \$1,000,000. The de minimus waiver was approved on February 21, 2023 and expires February 20, 2028.
- Refer to the Approved DOI General Applicability Waiver website for more information: <u>https://www.doi.gov/grants/BuyAmerica/GeneralApplicabilityWaivers</u>





# **2023 LWCF Application**





Madras Spray Park, City of Madras



## 2023 LWCF Schedule

Online application available	September 1, 2023
Application deadline	November 1, 2023 (11:59 PM)
Grant Committee Meeting	
(project presentations by applicants)	Feb/March 2024 (exact dates TBD)
Oregon State Parks and Recreation	
Commission Approval	April 2024
Applications to NPS for qualification	Next available federal funding
and obligation of funds	opportunity round



### **Projects may not start until Notice to Proceed is received!**



# **Available Funds & Grant Requests**

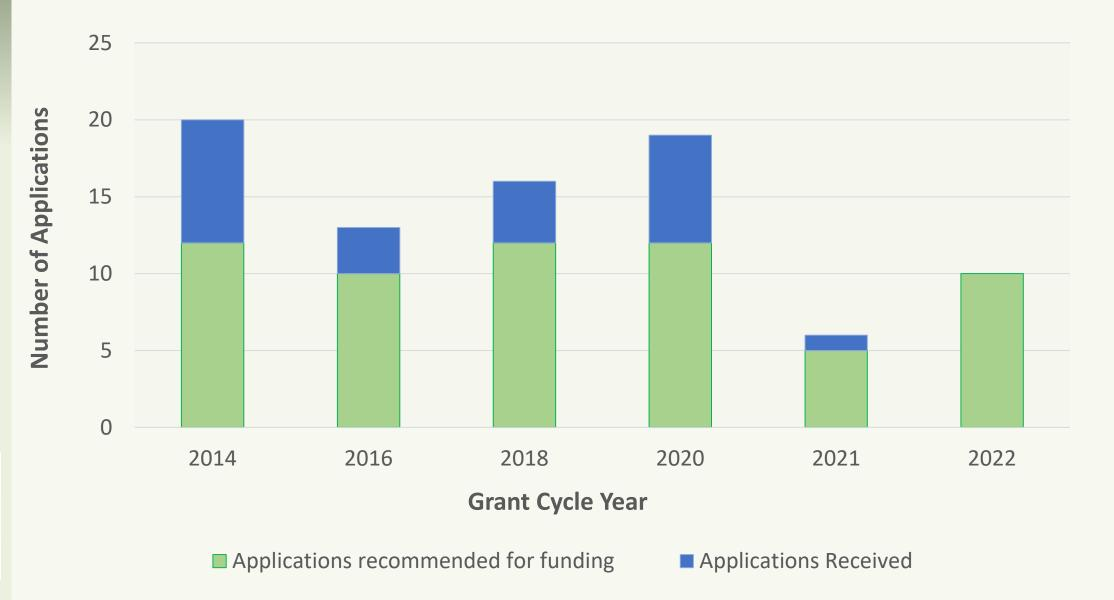
- Available funds: Approximately \$4M
- Minimum grant request: \$50,000 (\$100,000 total project costs)
- Maximum grant request: No fixed amount; however, maximum grant request for a single project shall not exceed the total funds available for the grant cycle





LAND & WATEI CONSERVATION

### **Recent LWCF Grant Cycles**





# **Project Budget**





# **Project Budget**

- Detailed budget
- Include sufficient line items to show all major work elements
- Identify all sources of match (e.g. labor, cash, donations, etc.)
- Do not include "Contingency" as a line item.
- Identify pre-agreement costs and the earliest date the costs were incurred

### **General Cost Principles:**

- Federal LWCF Financial Assistance Manual (chapter 5)
- 2022 Oregon LWCF Grant Program State Manual (chapter 6)

Architectural and Engineerin Permits: Obtain permits	g (pre-award)
•	
General site improvements:	Excavation and grading
General site improvements:	Accessible pathways
General site improvements:	Perimeter fencing
General site improvements:	Erosion control
General site improvements: tree protection	Landscape restoration and
General site improvements: equipment	Removal of existing play
General site improvements:	Site furnishings (benches,
picnic tables, trash receptad	les)
Playground equipment	
Playground installation	
Playground surfacing materi	als
Playground surfacing installa	ation
Restroom materials (pre-fab	restroom unit)
Restroom installation	
Picnic shelter structure	
Picnic shelter installation	





FUND 3

# **Project Budget – adding project costs**

#### 1. Click "Add Worksheet Item" button

<ul> <li>Project Budget Worksheet</li> </ul>	Add Wor	ksheet Item	
Project Budget Worksheet			
Architectural & Engineering (pre-award cost, incurred xx/xx/xxxx)	\$97,000.00	e 🖉 🖉	
Athletic Fields: Baseball field development	\$733,900.00	e 🖉	
Athletic Fields: Intallation of athletic field amenitites	\$74,800.00	e 🖉	
General Site Improvements: Develop circulation paths or access routes \$			
General Site Improvements: Install fencing/barriers \$192			

#### 2. Enter the budget item and the cost, then click "Add Item" button

<ul> <li>Project Budget Worksheet</li> </ul>	Add Worksheet Iter	n
Description * Amount	General Site Improvements: Install site furnishings 10500	
Does this item include Match?	Leave this box unchecked in this step	

### Refer to the **Online Grant Application Instructions** for more details

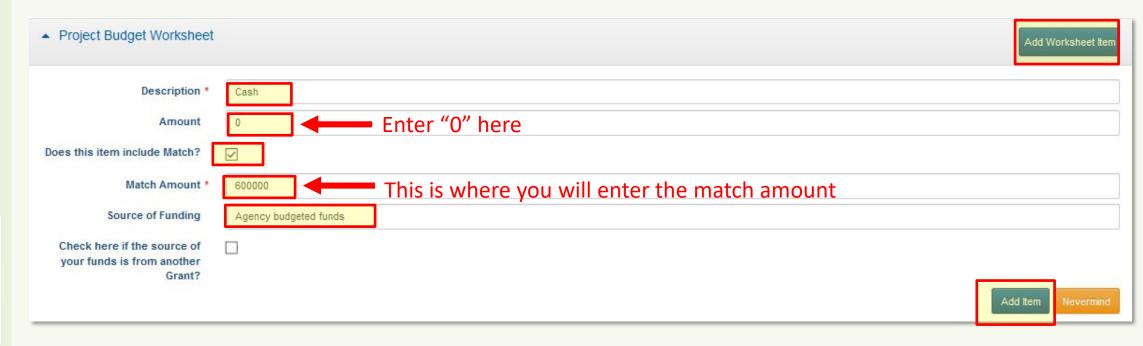


## **Project Budget – adding match (not from another grant)**

#### 1. Click "Add Worksheet Item" button

- a. Enter the match description
- b. Enter "0" in the Amount row
- c. Select "does this item include match" checkbox
- d. Enter the Match Amount
- e. Enter the source of the funding

### 2. Click "Add Item" button





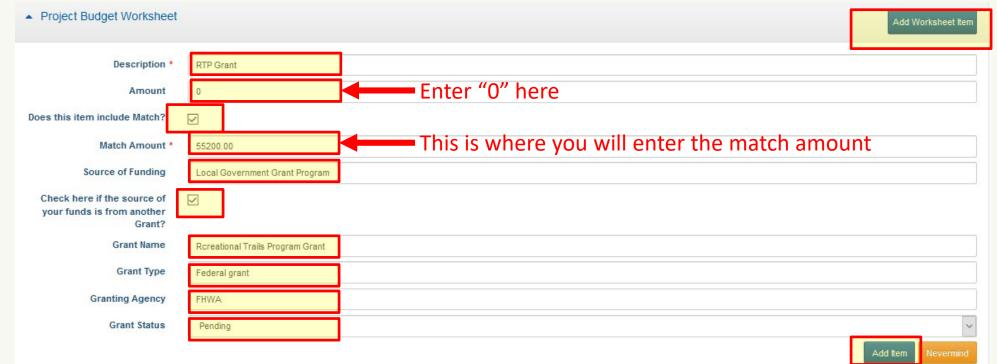


## Project Budget – adding match (from another grant)

#### 1. Click "Add Worksheet Item" button

- a. Enter the match description
- b. Enter "0" in the Amount row
- c. Select "does this item include match" checkbox
- d. Enter the Match Amount and the source of the funding
- e. Check the box to indicate another grant and fill in the new boxes that appear

### 2. Click "Add Item" button







Project Budget

**Grant Funds Requested** 

\$655,200.00

		Requested Amount *	\$655,200.00	
		Match Amount *	\$655,200.00	
Δ.	the filled			
AL	uto-filled	Total Project Cost *	\$1,310,400.00	
		Grant %	50 %	
		Match %	50 %	
<ul> <li>Project Budget</li> </ul>	Worksheet		Add	Worksheet Iter
Project Budget Wor	ksheet			
Architectural & Engin	eering (pre-award cost, i	incurred xx/xx/xxxx)	\$97,000	.00 🖋 😢
Athletic Fields: Basel	ball field development		\$733,900	.00 🖋 😫
Athletic Fields: Intalla	tion of athletic field ame	enitites	\$74,800	.00 🖋 🔕
General Site Improver	ments: Develop circulation	on paths or access rout	es \$42,900	.00 🖋 😫
General Site Improvements: Install fencing/barriers		\$192,800	.00 🖋 🕄	
General Site Improver	ments: Install site furnisł	hings	\$10,500	.00 🖋 🕄
General Site Improver	ments: Landscaping imp	provements	\$73,600	.00 🖋 🕴
Parking: Parking deve	elopment		\$15,000	.00 🖋 🔕
Permits: Obtain perm	its		\$13,000	.00 🖋 🕴
Jtilities: Install power	utilities		\$22,400	.00 🖋 🕴
Utilities: Install storm	water system		\$34,500	.00 🖋 🕄
Source of Funding	Worksheet			
Cash (Agency budgeted funds)		\$600,000	.00 🖋 🕴	
RTP Grant (Grant - Rcreational Trails Program Grant FHWA Federal (		n Grant FHWA Federal	grant(pending)) \$55,200	.00 🖋 🕲
	Total Project Co	\$1,310,400.00		
to-filled	Total Match from Spons	sor \$655,200.00		









- LWCF provides up to 50 percent funding assistance
- Local Match can include:
  - Local budgeted funds



- Agency force account & equipment use
- Donations (Cash, equipment, materials, private property)
- Volunteer labor
- Grants (No federal grants, except CDBG and RTP)
- Everything you use as match has to be an eligible item.





Pre-agreement Planning Costs – Development projects:

- Eligible and must be described in grant application
- The costs of site investigation and selections, site planning, feasibility studies, preliminary design, environmental review, preparation of cost estimates, construction drawings and specifications
- All such pre-award planning costs incurred within three (3) years prior to project are allowable
- Professional costs (whether pre-agreement or not) can only be a maximum of 15% of total project cost





Volunteer labor: must be documented with a volunteer labor timesheet.

- Consistent with those regular rates paid for similar work in other activities of the state
- Valued at the rate paid as a general laborer unless the person is professionally skilled in the work being performed (i.e., plumber doing work on pipes, mason doing work on a brick building).
- Laborer's wages may be charged in the amount of that which the city or cities in the immediate area pay their city employees for performing similar duties.





### **Match Requirements**

- Donated materials: Should be reasonable and should not exceed current market prices at the time they are charged to the project. Records of in-kind contributions of material shall indicate the **fair market value** by listing the comparable prices and vendors.
- Donated equipment: Hourly rate shall not exceed its **fairrental value**. Hourly rates in the annual edition of Rental Compilation or Rental Rate Guide or similar publications that provide the national or regional average rates for construction equipment may be used.





### **Match Requirements**

 Donated property: The value of donated real property shall be established by an independent appraiser in accord with the Uniform Appraisal Standards for Federal Land Acquisitions, or "Yellow Book".

• Donated property must occur within the project period (after Notice to Proceed has been issued by OPRD)





# Open Project Selection Process





## **Open Project Selection Process**

- Applications must be in accord with the priorities in the 2019-2023 SCORP
- Establishes objective scoring criteria and standards
- Connection between planning documents and project proposals
- Address highest priority recreation
   needs
- Ensures public participation

Outdoor Recreation in Oregon: Responding to Demographic and Societal Change



STATE

2019-2023 Dregon Statewide Comprehensive Outdoor Recreation Plan Dregon Parks and Recreation Department







## **2023 LWCF Scoring Criteria**

CRITERIA TYPE	Possible Points
1. Technical Review – OPRD Staff	0
2. SCORP Criteria	
A. Consistency With Statewide Priorities	0-20
B. Consistency With Statewide Issues	0-10
C. Local Needs And Benefits	0-25
D. Physical Activity Benefits	0-5
E. Need For Major Rehabilitation	0-5
F. Accessibility Accommodations	0-5
3. Universal Design / Inclusive Outdoor Recreation	0-5
Opportunities Criteria	0-5
4. Community Support Criteria	0-5
5. Financial Commitment Criteria	0-10
6. Sustainability Criteria	0-5
7. Diversity, Equity, and Inclusion	0-5
8. Discretionary Committee Criteria	0-15
Total Points Possible	115





### **Technical Review**

#### Grant Performance & Compliance

- Is the applicant in compliance with other OPRD grants?
- Serious instances of non-compliance may be cause for denial or for special conditions to be places on the award

#### Minimum Policy Requirements, Project Suitability

- Is the project eligible? Does it meet the intent of federal LWCF guidelines?
- Are all budget and scope elements eligible?
- Is the application complete?





## Oregon Outdoor Recreation Committee Review

- Composed of nine members appointed by the OPRD Director, to serve four year terms
- Establishes priority list for funding LWCF grant applications
- Recommendations to OPRD Director
- List approved by Oregon Parks and Recreation
   Commission





Consistency with Statewide Priorities (0-20 points) Select the statewide priorities that your project will address, using either the Close-To-Home priorities or Dispersed Area priorities.

(See Tables 12.1-12.2, page 216 of the 2019-23 SCORP)

- Close-to-home area: located within an Urban Growth Boundary, unincorporated community boundary, or in a Tribal Community.
- Dispersed area: located outside these boundaries





Consistency with Statewide Priorities (0-20 points)

Table 12.1. Statewide priorities - Oregon public provider survey

Close-To-Home Priorities	Dispersed-Area Priorities
Community trail systems	Restrooms
Restrooms	RV / trailer campgrounds & facilities
Children's playgrounds and play areas built with	Day-use hiking trails
manufactured structures	
Picnic areas and shelters for small visitor groups	Connecting trails into larger trail systems
Trails connected to public lands	Interpretive displays
Picnicking/ day use and facilities	

Table 12.2. Statewide priorities - Oregon resident outdoor recreation survey



Close-To-Home Priorities	Dispersed-Area Priorities
Dirt/ other soft surface walking trails and paths	Dirt/ other soft surface walking trails and paths
More restrooms	Nature and wildlife viewing areas
Children's playgrounds and play areas made of	More restrooms
natural materials (logs, water, sand, boulders, hills,	
trees)	
Nature and wildlife viewing areas	Public access sites to waterways
Public access sites to waterways	More places and benches to observe nature and others



Consistency with Statewide Issues (0-10 points)

Does the project meet outdoor recreation needs of:

- a. An Aging population
- b. An increasingly Diverse population
- c. Families with Children
- d. A Low-Income population

If so, what needs are addressed?



See Tables 12.3-12.20, pages 216-223 of the 2019-23 SCORP.



Consistency with Statewide Issues (0-10 points)

Table 12.3. Young old population high priority counties

Clackamas	Lane	Sherman	Washington
Gilliam	Morrow	Umatilla	
Hood River	Multnomah	Wasco	

#### Table 12.4. Young old population high priority UGBs

Amity	Coquille	Gold Hill	Lafayette
Arlington	Depot Bay	Huntington	Lincoln City
Bay City	Donald	Independence	Lyons
Chiloquin	Estacada	Jordan Valley	Malin
Maupin	Medford	Philomath	Vernonia
McMinnville	Mill City	Reedsport	

Table 12.5. Middle old population high priority counties

Baker	Grant	Sherman	Yamhill
Clackamas	Lane	Union	
Columbia	Morrow	Wallowa	
Gilliam	Multnomah	Washington	



Young-old (age 60-74 years) Middle-old (age 75-84 years) 
 Table 12.7. Young old population SCORP funding priorities – Oregon resident outdoor recreation survey

Camping Opportunities	
Provide drive-in tent campsites	
Actions to Increase Outdoor Recreation Engagement	
Providing more free-of-charge recreation opportunities	
Making parks safer from crime	
Developing walking / hiking trails closer to home	
Expanding park facilities	
Close to Home Priority Projects Within Urban Growth Boundaries – URBAN AREAS	
More restrooms	
Public access sites to waterways	
Nature and wildlife viewing areas	
Dirt / other soft surface trails and paths	
More places and benches to observe nature and others	
Close to Home Priority Projects Within Urban Growth Boundaries – SUBURBAN AREAS	
More restrooms	
Dirt / other soft surface trails and paths	
Nature and wildlife viewing areas	



Local Needs and Benefits (0-25 points)

Needs identified through:

- a. Public Recreation Provider Survey (county level through Tables 12.21-12.56 of the SCORP)
- b. Oregon Resident Survey (tables 12.57-12.60 of the SCORP)
- c. Local Planning (Local Planning Document, Park Master Plan, city or county comprehensive plan, trails master plan, etc.)

Online Grants System

Statewide Trails Plan

Parkland Mapping Proj

Potential Outdoor Recreation

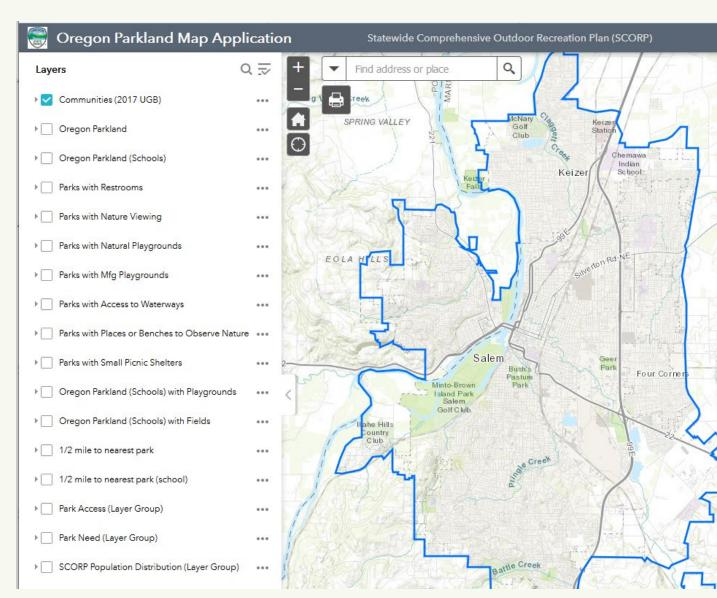
SCORP

d. Public involvement effort (public workshops, public meetings, etc.)



The Parkland Mapping tool can be accessed at: <u>https://www.oregon.gov/oprd/GRA/Pages/GRA-lwcf.aspx</u> Under Resources section on the right side of the page.









**Oregon Parkland Map Application** Statewide Comprehensive Outdoor Recreation Plan (SCORP) QV Find address or place Q Layers -Communities (2017 UGB) ... SPRING VALLEY Golf Oregon Parkland ...  $\bigcirc$ ▶ Oregon Parkland (Schools) hemawa ... Indian ▶ Parks with Restrooms ... ▶ Parks with Nature Viewing ... Parks with Natural Playgrounds ... EOLA HILLS ▶ Parks with Mfg Playgrounds ... ▶ Parks with Access to Waterways ... Parks with Places or Benches to Observe Nature ••• Salem ▶ Parks with Small Picnic Shelters ... Four Corner Oregon Parkland (Schools) with Playgrounds ... Oregon Parkland (Schools) with Fields ... ▶ ✓ 1/2 mile to nearest park ... ▶ 1/2 mile to nearest park (school) ... ▶ Park Access (Layer Group) ... ▶ Park Need (Layer Group) ... SCORP Population Distribution (Laver Group) ...

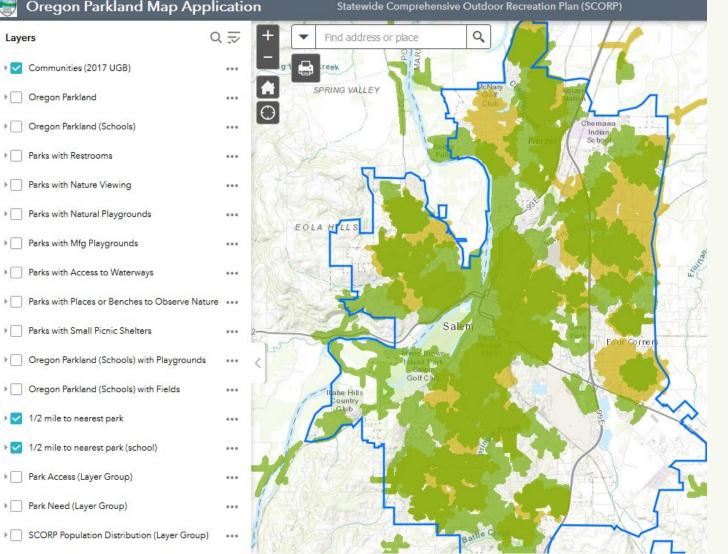
Green layer indicates residents within ½ mile of a park.





**Oregon Parkland Map Application** 

Layers



**Yellow layer** indicates residents within ½ mile of a school park.





**Oregon Parkland Map Application** Statewide Comprehensive Outdoor Recreation Plan (SCORP) QI Q Find address or place -Layers Communities (2017 UGB) ... ▶ Oregon Parkland ... 0 Oregon Parkland (Schools) ... Parks with Restrooms ... ▶ Parks with Nature Viewing ... Parks with Natural Playgrounds .... idway Ave NE ▶ Parks with Mfg Playgrounds ... Parks with Access to Waterways ... Parks with Places or Benches to Observe Nature ••• ▶ Parks with Small Picnic Shelters ... Oregon Parkland (Schools) with Playgrounds .... Oregon Parkland (Schools) with Fields ... Oregon Hudson Ave Correctional Facilities ▶ ✓ 1/2 mile to nearest park ... Four Corners 1/2 mile to nearest park (school) ... ▶ Park Access (Layer Group) Roberts ... High School Park Need (Layer Group) .... SCORP Population Distribution (Layer Group) ...

May indicate area of park land need.





Physical Activity Benefits (0-5 points)

Is the project located within a high-priority area?

Does the project meet one of the four physical activity priorities identified in Table 12.61 (page 231 of the 2019-23 SCORP)?

Table 12.61. Statewide physical activity priorities - Oregon resident outdoor recreation survey

Walking trails or paths	
More parks closer to where I live	
Trails or paths that lead to parks	
Bicycle trails or paths	

Table 12.62. Body Weight Index (BMI) high priority counties

Morrow	Umatilla	Lincoln	Malheur
Coos	Jefferson	Lake	Clatsop
Curry	Linn	Harney	Columbia
Douglas	Klamath	Marion	

#### Table 12.63. Body Weight Index (BMI) high priority UGBs

	0	-0-1	
Jordan Valley	Spray	Waterloo	Garibaldi
Grass Valley	Prescott	Lakeside	Elgin
Huntington	Monroe	Pilot Rock	Willamina
Monument	Chiloquin	Richland	





Need for Major Rehabilitation (0-5 points)

- a. Beyond its normal life expectancy
- b. Destroyed by fire, natural disaster or vandalism
- c. Does not meet health and safety codes/requirements
- d. Requires rehabilitation to ensure critical natural resource protection
- e. Changing recreation needs



f. Does not meet access requirements of the Americans with Disabilities Act



SCORP Criteria: Accessibility Accommodations (0-5 points)

- a. Statewide Accessibility needs facilities
- b. Statewide Accessibility needs demographic groups

Universal Design Concepts / Inclusive Outdoor Recreation Opportunities (0-5 points)

 Describe how your project goes beyond ADA requirements and strives to incorporate Universal Design concepts.





Diversity, Equity, and Inclusion (0-5 points)

- DEI strategies direct organizations to address inequity in the communities they serve, ensure diverse representation in the planning and decision-making process, and promote welcoming environments for all visitors, employees, and volunteers.
- If your organization has an inclusion strategy or is working towards an inclusion strategy, describe that here.
- If applicable, describe your organization's diversity, equity, and inclusion strategy as it relates to this project.





Sustainability (0-5 points)

- Sustainability means using, developing, protecting, and managing resources in a manner that enables people to meet current and future needs from the multiple perspectives of environmental, economic and community objectives.
- Describe how sustainability was considered in the intent, strategies, and long-term management plans for the proposed project.
- Examples may include but are not limited to: sustainable design methods; projects that will have a minimal impact on the surrounding ecosystem; projects that will result in user protection of natural resources such as water quality/conservation, plant conservation, wildlife conservation, energy conservation, pollution control and environmental protection and restoration.





Community Support (0-5 points)

a. Letters of support

b. Survey analysis from park users, neighbors, stakeholders, etc.



Financial Commitment (0-10 points)

- a. Does agency budget demonstrate financial commitment?
- b. Is the match secure?
- c. A Resolution to Apply must be submitted to indicate a commitment of local match funding (and long term maintenance) for the project





### **Application Attachments**

▲ 0 of 16 Required Attachments	Add Attachment						
File * For *	Browse Picture1.jpg						
Description *							
	Additional Attachment						
	Construction Drawings						
Additional Attachment	LWCF Park Boundary Map - 6(f)(3) Map Land Use Compatibility Statement (LUCS) - Completed						
Orandrastian Dravisar	Letters of Support						
Construction Drawings	PD/ESF - Completed						
LWCF Park Boundary Map - 6(f)(3) Ma	Photos Property Deed or Easement or Lease Agreement						
Land Use Compatibility Statement (LU	c Resolution to Apply for Grant	esolution to Apply for Grant					
Letters of Support	5HPO Clearance From - Competed 5HPO Map: 7.5 min. USGS Topo Map or 1 Sq. Mile Map						
PD/ESF - Completed	SHPO Submittal Form - Completed Site Plan						
Photos	State Agency Review - Completed						
Property Deed or Easement or Lease	A <u>Vicinity Map</u>	(	0				
	Land Manager Approval Form - Completed La	nd Manager Approval Form	pdf				
	La	nd Manager Approval	pdf				
	✓ Land Use Compatibility Statement (LUCS) - Completed Land U	Jse Compatibility Statement	pdf				

✓ Letters of Support

- Must submit document for each required attachment.
- Upload a document marked as "N/A" for attachments that don't apply to your project.
- System will not allow you to submit until all mandatory questions are answered and all attachments
   uploaded.

Combine files when possible (such as photos, clearly labeled)

Letter of Support pdf





# Resources, Tips, and Common Mistakes





#### **Resources & Grant Info**

#### Land and Water Conservation Fund

#### Grants Overview

All-Terrain Vehicle Grant Program

County Opportunity Grant Program

Land and Water Conservation Fund

Local Government Grant Program

Recreational Trails Program

Oregon Heritage Grants

Endangered Invertebrates Grants



national grant program has awarded over \$80 million in grant funds for Oregon rec areas and facilities.	reational
Program Overview	
Overview	+

recieves approximately \$4 million appually to award to qualified projects. Since 1964 this

The Land and Water Conservation Fund (LWCF) is a Federally funded grant program administrated by the Oregon Parks and Recreation Department. The program generally

#### Grant Cycle Schedule

2023-24 Schedule

#### Grant Program Guidance and Forms

Policy Manual

Workshops

Application & Forms

Accessibility Guidance

Grant Management & Reporting Requirements

#### Contact:

Nohemi Enciso Land and Water Conservation Fund Program Coordinator 725 Summer St. NE Suite C Salem, OR 97301 503-480-9092

To recieve email updates and information about LWCF, please contact <u>Nohemi Enciso</u> and request to be added to the email distribution list.

#### Resources

- Online Grants System
- SCORP

+

+

+

+

+

+

- Statewide Trails Plan
- Parkland Mapping Project
- Potential Outdoor Recreation Funding Sources
- Potential Trail Funding Sources
- Non-Motorized Trail Cost Estimator
- Interactive Map of Oregon LWCF
   Sites
- PlayCore LWCF Resource Hub

#### • Resources

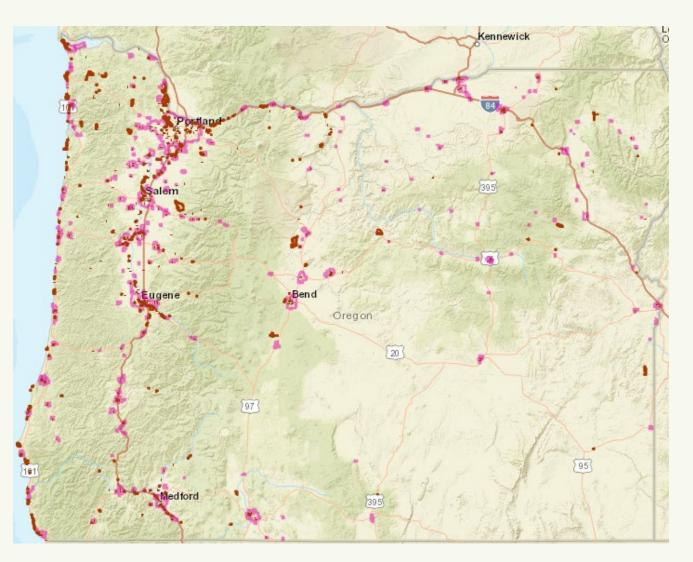
- Guidance
- Forms
- Policies
- LWCF Federal Manual
- SCORP
- Interactive map of LWCF sites
- And more!

https://www.oregon.gov/oprd/GRA/Pages/GRA-lwcf.aspx



#### **Resources & Grant Info**

• Interactive Map of Oregon LWCF Sites







#### **Resources & Grant Info**

Within your application in <a href="https://oprdftants.org">https://oprdftants.org</a> :

- Resources
- Guidance
- Forms
- Policies
- LWCF Federal Manual
- 2019-2023 SCORP
- And more!

▲ 19 Files
ADA Checklist
ADA Quick Reference Guide - Camping
ADA Quick Reference Guide - General
ADA Quick Reference Guide - Parking
ADA Quick Reference Guide - Restrooms and Showers
ADA Site Evaluation Tools
Land Use Compatibility Statement (LUCS) - Blank
Resolution to Apply for a Grant - Blank Form
2019-2023 SCORP
Parkland Mapping Tool
A Guide to Community Park and Recreation Planning
SHPO Clearance Form (Built environment assessment) - Blank
SHPO Submittal Form (Archaeological assessment) - Blank
State Natural Resource Agency Review Instructions and Forms
Application & Revision (A&R) Form
NPS LWCF Manual
Online Grant Application Instructions
Pre-application Worksheet
Oregon LWCF Grant Program Manual





### **Application Tips**

- Get started early: some attachments require an outside entity to reply (State Natural Agency review)
- Start with the <u>Pre-Application worksheets</u>, then copy/paste responses into online application
- Read and follow application instructions carefully
- Save the online application often!





George Miller Skate Park, City of Florence



## **Application Tips**

- Aim to submit early in case of technical issues
- Don't bury key elements
- Be concise use plain language
- Use pictures, diagrams, plans and maps instead of long confusing descriptions
- Avoid voluminous attachments
- Please be patient the LWCF program tends to take longer than our other OPRD recreation grant programs







## What makes a good project?

- Demonstrated financial need
- Good access, visibility
- Inclusive, accessible
- Planning



- Grass-roots community support
- Public Involvement
- Project readiness





## What makes a good project?

- Projects teamed with other dedicated funds, donations/contributions to maximize available funds
- Broad multi-use potential
- Local match available and secured
- Project area that will be in recreation use in perpetuity
- Clear and acceptable LWCF boundary map





#### **Common Pitfalls**

- Compliance issues with previous LWCF projects
- No public access
- Inaccurate maps or documents
- Environmental / Cultural Resources
- Failure to disclose all pertinent information
- Ground disturbance before receiving NPS approval







### **Common Pitfalls**

- Inaccurate or unrealistic budget
- Not requesting enough money
- Ineligible match
- Timing
- No communication







# Next Steps and Responsibilities





## What to Expect if Your Project is Recommended for Funding

- Pre-award inspection
- Finalize all required documents
- Go over timing
- Respond quickly to requests for additional information





## **Grantee Responsibilities**

- Progress reports quarterly
- Accurate record keeping
- Request for reimbursements
- Complete project within project period, usually 2 years
- Amendments/extensions are possible but not guaranteed
- Project area and/or facility must meet ADA requirements
- Plan for staff transitions





## **Post-Award Responsibilities**

- Retention and use LWCF boundary in tact and property being used for outdoor recreation purposes
- Property shall be **maintained** so it appears attractive and inviting to the public.
- Property shall be kept reasonably **safe** for public use.
- Property shall be kept in reasonable repair throughout their estimated lifetime to prevent undue deterioration.
- The facility shall be kept **open** for public use at reasonable hours and times of the year, according to the type of area or facility.





### **Post-Award Responsibilities**

- Signing. Is the area properly signed to allow for user information and safety, and proper acknowledgement of the federal Land and Water Conservation Fund?
- Interim use. Where lands have been acquired but not yet developed, the inspection should determine whether the interim uses of the property are in accordance with agreements with the NPS.





# **Contact Us/More Information**

- OPRD Website: <u>https://www.oregon.gov/oprd/GRA/Pages/GRA-Iwcf.aspx</u>
- NPS Website: <u>https://www.nps.gov/subjects/lwcf/stateside.htm</u>
- Online Grant Application Website (Chrome or Firefox only, do not use Internet Explorer): <u>http://OPRDGrants.org/</u>
- Oregon Parks and Recreation Department 725 Summer St. NE, Suite C, Salem, OR 97301
- Nohemi Enciso, LWCF Grant Program Coordinator nohemi.enciso@oprd.oregon.gov / 503-480-9092



### **Questions?**

