

OREGON AVIATION PLAN AIRPORT SUMMARY MADRAS MUNICIPAL AIRPORT

In 2018, the Oregon Department of Aviation (ODA) updated the Oregon Aviation Plan (OAP v6.0) for the state airport system which includes 95 airports, one heliport and one seaplane base. The study area was statewide and considered both commercial service and general aviation airports. Airports outside of Oregon in proximity to the state were considered as well. The study includes Madras Municipal Airport (S33 or the Airport). This section focuses on the system plan's individual findings and recommendations for this facility as well as documenting the various benefits the Airport provides in Oregon.

Aviation system plans are top down studies that must be implemented from the bottom up by individual airports. The ultimate success of the plan depends on each airport implementing recommendations from the study and following through on any identified improvement actions. Individual airport improvements will result in the enhancement of overall system performance.

Within the statewide system, the Madras Municipal Airport has been designated as a Category IV – Local General Aviation Airport in the 2007 OAP. Within the OAP, a Category IV airport support primarily single-engine general aviation aircraft but are capable of accommodating smaller twin-engine general aviation aircraft. These airports support local air transportation needs and special-use aviation activities.

Some, but not all of the study airports also have federal role definitions from the FAA. Within FAA's ASSET Study and National Plan of Integrated Airport Systems (NPIAS), the Madras Municipal Airport is designated as a Local General Aviation Airport; this designation signifies the Airport's importance to the federal system of public-use airports. From the economic impacts it provides and the volume of business activity it serves, Madras Municipal Airport has all the attributes of a Local General Aviation Airport. Its airfield facilities are in line Local General Aviation Airport; hence the OAP v6.0 recommends that this airport maintain this role within the NPIAS.

From a facilities standpoint, the Madras Municipal Airport meets most of the objectives for an OAP Category IV Airport. It is worth noting, however, that the Airport's own capital improvement plan and/or master plan may recommend additional projects that it will be needed over the coming 10 years. The OAP also does not identify all maintenance, rehabilitation, and replacement costs that could be incurred by the Airport during this period.



EXISTING OREGON AIRPORT SYSTEM 2018



More information on the OAP can be obtained from the ODA Aviation website at https://www.oregon.gov/aviation/pages/index.aspx. In addition to the complete Technical Report, a statewide Executive Summary was produced to support the OAP. More information on all OAP-related products can be obtained from ODA.



OREGON AIRPORT ROLES/CATEGORIES

ODA's Oregon Aviation Plan was last published in 2007. This update to the OAP re-sets the bar for future system performance by evaluating each airport's facilities and services. Since 2007, a number of Oregon airports have made progress toward meeting various performance measures. As part of this study, airport infrastructure data, aviation activity projections and population growth in each airport's environs were used to determine whether the airport should be elevated to a higher OAP Category to improve overall system accessibility and performance. The OAP v6.0 also addressed the need for airports to support resiliency efforts related to a potential Cascadia Earthquake and Tsunami Event.

Recommended categories for airports in the Oregon Aviation Plan are shown below.

OAP AIRPORT CATEGORIES RECOMMENDED OREGON AIRPORT ROLES

Category I	Commercial Service Airport: These airports support some level of scheduled commercial airline service in addition to supporting a full range of general aviation aircraft activities. Commercial service includes both domestic and international destinations. Objectives call for a minimum runway length of 6,000 feet.
Category II	Urban General Aviation Airport : These airports support all general aviation aircraft and accommodate corporate aviation activity, including piston and turbine engine aircraft, business jets, helicopters, gliders, and other general aviation activity. The most demanding user requirements are business-related. These airports service a large/multi-state geographic region or experience high levels of general aviation activity. The minimum runway length objective for Category II airports is 5,000 feet.
Category III	Regional General Aviation: These airports support most twin and single-engine aircraft and may accommodate occasional business jets. These airports support regional transportation needs with a large and often sparsely populated service area. The minimum runway length objective for Category III airports is 4,000 feet.
Category IV	Local General Aviation Airport: These airports support primarily single-engine general aviation aircraft but are capable of accommodating smaller twin-engine general aviation aircraft. These airports support local air transportation needs and special-use aviation activities. The minimum runway length objective for Category IV airports is 3,000 feet.
Category V	Remote Access/Emergency Services (RAES): These airports support primarily single-engine general aviation aircraft, special-use aviation activities, access to remote areas, or provide emergency service access. These airports should have at least 2,500 feet of runway.

Source: Jviation



MADRAS MUNICIPAL AIRPORT OVERVIEW

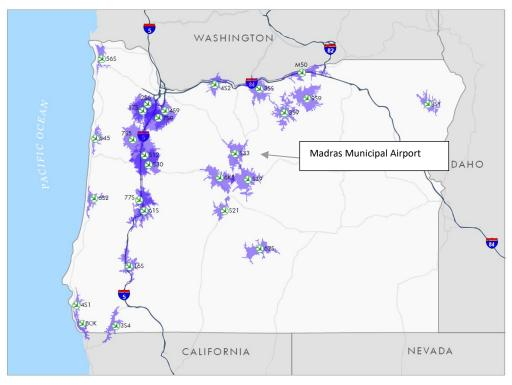
The City of Madras is located in the central portion of Jefferson County in north central Oregon. Madras Municipal Airport, sited on 3,480 acres, is located approximately three miles north of the City. The Airport is approximately 17 miles north of Redmond in the US Highway 97 corridor. Madras Airport is jointly sponsored by the City of Madras and Jefferson County. The Airport is frequently used to support aerial firefighting activity in the region. Major employers in the area include Warm Springs Tribal Government. Bright Wood Corporation Jefferson Co. School District. Warm Springs Natural Resources, and Ridge Correctional Facility. Key industries in Jefferson County include advanced manufacturing, aviation, building products, agriculture and related services, and tribal enterprises.



Madras Municipal Airport's primary runway, Runway 16/34, is oriented in a north-south direction and is 5,090 feet in length and 75 feet in width. This runway is lighted with MIRL and is equipped with VASIs and REILs. This precision approach runway is also served by a full-length parallel taxiway. The Airport handles an estimated 10,635 general aviation operations annually. It is estimated that 19 percent of these operations are itinerant operations. Approximately 67 aircraft are based at the Airport.



30-MINUTE DRIVE TIME SERVICE AREA AND POPULATION OAP CATEGORY IV AIRPORTS



Source: Jviation

Airport roles consider the characteristics of the area the airport serves. Analysis for the OAP was conducted using a geographic information system (GIS) and a 30-minute drive time for each airport. There are approximately 16,079 residents within a 30-minute drive of S33 and a labor force of approximately 7,403.

Madras Municipal Airport			
Population			
2016 30-minute drive	16,079		
2016 Associated city	6,723		
Labor force			
2016 30-minute drive	7,403		

Source: US Census Bureau, Jviation Analysis, Oregon Zoomprospector.com, Oregon Population Center – Portland State University



RECOMMENDED ROLE FOR MADRAS MUNICIPAL AIRPORT

Each airport's level generally reflects the type of aircraft and customers the airport serves as well as the characteristics of the airport's service area. Madras Municipal Airport will remain a Category IV – Local General Aviation Airport within the OAP.

As a Category IV airport, the OAP has identified certain facilities and services that should ideally be in place. These objectives are considered the "minimums" to which the Airport should be developed. Based on local needs and other justifications, it is quite possible that the Airport could exceed its minimum development objectives established in the OAP. Madras Municipal Airport's specific objectives, as they pertain to the Airport's Category IV role in the state airport system, are listed below.

OBJECTIVES FOR CATEGORY IV – LOCAL GENERAL AVIATION MINIMUM STANDARD GENERAL AVIATION AIRPORT

Airside Facilities

» Airport ARC: B-I

» NPIAS: Not an Objective

» Based Aircraft: ≥10 (NPIAS Only); Not an Objective (Non-NPIAS)

» Runway orientation: 95% wind coverage (combined primary/secondary rwy)

» Runway Pavement Type: Bituminous, Concrete, Turf

» PCI: 60

» Runway Pavement Strength: ≥12,500 lbs. (Hard Surface Only)

» Runway length: Minimum 3,000 feet Paved; 2,500 feet Turf

» Runway width: 60 feet Paved; 120 feet Turf

» Taxiway: Exit Taxiway(s)

» Lighting systems: MIRL and MITL

» Approach: Visual

Visual Approach Aids: One Runway End

» Instrument Approach Aids: Not an Objective

» Runway Lighting: LIRL

» Taxiway Lighting: LITL/Reflectors

» Fencing: Not an Objective

General Aviation Facilities

» Rotating Beacon: Yes

» Weather reporting: Not an Objective

» Lighted Wind Indicator: Yes

» Hangared aircraft storage: 75% of based aircraft fleet

» Apron parking/storage: 30% of Daily Transient

Terminal/Building: Not an Objective
 Auto parking: Minimal (tenant/public)

» Fencing: Not an Objective

» Cargo: Not an Objective

» Deicing Facility: Not an Objective

Services

» Fuel: 100 LL

» FBO: Not an Objective

» Transportation: Not an Objective

» Food Service: Not an Objective

» Restrooms: Yes

» Pilot Lounge: Not an Objective

» Snow Removal: Yes (coastal airports exempt)

» Telephone: Not an Objective



MADRAS MUNICIPAL AIRPORT PROJECTIONS OF AVIATION DEMAND

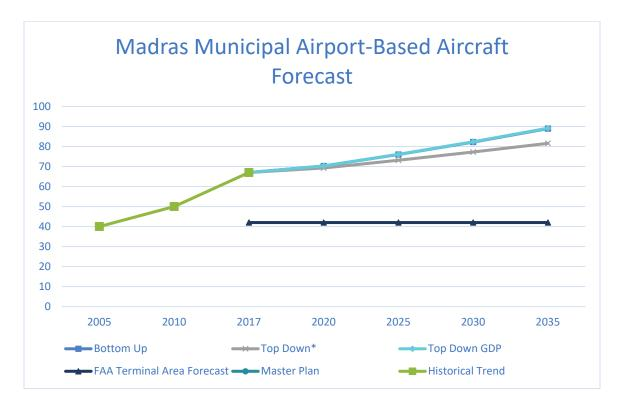
Over the past 10 years, general aviation has experienced a general decline on a nationwide basis and in Oregon. The high cost of acquiring and maintaining a general aviation aircraft, the cost to secure a private pilot's license, competing opportunities for allocation of disposable income, the economic recession, along with significant increases in the cost of aviation fuel, have all contributed to a contraction in general aviation demand.

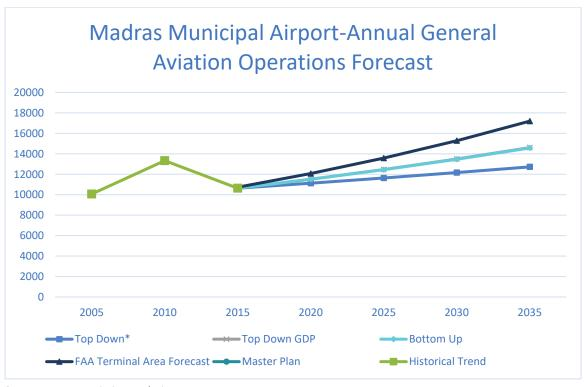
Recent economic recovery and increased use of general aviation as a tool to improve business efficiency have helped to stabilize the general aviation industry. For most airports in Oregon, however, including Madras Municipal Airport, anticipated growth in general aviation demand will be modest at best. The two graphs below show projections of based aircraft and annual general aviation operations for Madras Municipal Airport as they were developed in the OAP v6.0.

Three based aircraft projection methodologies were developed in this forecast. The bottom-up methodology produced an average annual growth rate of 0.8 percent and the top-down methodology based on historical Per Capita Real GDP produced the highest average annual growth rate, of the three projections, at 1.6 percent. The alternative top-down methodology utilizing FAA Terminal Area Forecast (TAF) projections for NPIAS airports in Oregon produced more moderate growth rate. Comparing the results of the forecasts indicated that the historical Per Capita Real GDP projection had the strongest growth, but was considered to be overly optimistic, since sustaining a 1.6 percent GDP growth rate over the planning period is unlikely. Therefore, the more conservative bottom-up growth rate of 1.1 percent, which is based on FAA TAF growth rates for based aircraft, was chosen as the preferred forecast. Based aircraft at Madras Municipal Airport are projected to increase from 67 in 2017 to 82 by 2035.

The results from the three general aviation operations projection methodologies developed in this forecast are compared in the graphs below. The bottom-up methodology produced an average annual growth rate of 1.1 percent while the top-down methodology based on FAA Hours Flown projections produced an average annual growth rate of 0.9 percent. The alternative top-down methodology based on historical GDP growth produced an average annual growth rate of 1.6 percent. The top-down growth rate of 0.9 percent was chosen as the preferred growth rate since it is based on FAA national average growth forecasted for hours flown. Annual aircraft operations at Madras Municipal Airport are projected to increase from 10,635 to 14,609 by 2035.







Source: FAA TAF, Jviation analysis Note: * indicates preferred growth rate



MADRAS MUNICIPAL AIRPORT ECONOMIC IMPACT UPDATE

Annual economic impacts for 97 study airports were estimated as part of ODA's economic impact research. Total annual economic impacts for the Airport are attributed to one or more of the following four economic activity centers: airport management, airport tenants, average annual capital investment, and spending by visitors who arrive on general aviation aircraft.

This study uses three primary measures to express both statewide and airport-specific annual economic impacts:

- » Employment
- » Annual Payroll
- » Sales/Output (or total annual economic activity)

Direct Impacts - Madras Municipal Airport is owned and operated by the City of Madras. General aviation operations at the Airport accounted for approximately 1,932 visitors who arrived in the area via aircraft. The direct employment, payroll, and sales/output impacts relate to the Airport's tenants were derived from survey data. Visitor impacts were calculated using airport-specific expenditure estimates. The total combined direct output stemming from all on-airport aviation-related tenants and visitor-related expenditures was estimated at \$2 million. On-airport tenants and visitors accounted for nearly 17 direct jobs with an estimated direct payroll of \$704,123. Construction impacts related to Capital Improvement Projects (CIP) are included in aggregate with other general aviation airports.

MADRAS MUNICIPAL AIRPORT

	Direct	Indirect/Induced	Total
Employment			
Tenant	15.0	21.9	36.9
GA Visitor	1.7	0.7	2.4
CIP			
Employment Total	16.7	22.6	39.3
Payroll			
Tenant	\$647,000	\$478,128	\$1,125,128
GA Visitor	\$57,123	\$44,860	\$101,982
CIP			
Payroll Total	\$704,123	\$522,988	\$1,227,110
Sales/Output			
Tenant	\$1,870,000	\$1,504,634	\$3,374,634
GA Visitor	\$83,727	\$58,315	\$142,042
CIP			
Sales/Output Total	\$1,953,727	\$1,562,949	\$3,516,676

Source: Mead and Hunt, EDR Group, Jviation, IMPLAN econometric package



Multiplier Impacts - Direct on-airport tenant and general aviation visitor impacts also create multiplier impacts throughout Oregon. These benefits are made up of indirect and induced impacts calculated with IMPLAN multipliers. Induced impacts result from employees on the airports and in the hospitality sector off-airport spending their earnings in Oregon while indirect impacts result from on-airport businesses and hospitality sector businesses spending for goods and services in Oregon. The table above presents the Airport's direct, indirect/induced, and total economic impacts for sales/output, payroll, and employment as they relate to all on-airport tenants and all general aviation visitors.

Total Impacts - The total output (including direct and multiplier impacts) stemming from all on-airport tenants and all general aviation visitors to Madras Municipal Airport was approximately \$3.5 million. Total full-time employment related to all tenants and general aviation visitors, including all multiplier impacts is 39 jobs. A total annual payroll associated with these jobs is estimated at \$1.2 million.







MUNICIPALITIES NEAR MADRAS MUNICIPAL AIRPORT WITH LAND USE CONTROLS

Having land uses adjacent to airports that are compatible with aircraft operations is imperative from a safety standpoint. Airports that accept state and/or federal grants are obligated to take steps to promote compatible land use and activities in the environs of their airport. For the OAP analysis, airports and their immediate or adjacent municipalities in the environs of the airport were identified. Analysis of each airport's airspace were compared to local jurisdiction boundaries on Google Earth. If a jurisdiction was entirely or partly under the airport's airspace local zoning ordinances were reviewed. County land use ordinances related to airports and height restrictions were also analyzed.

Research was undertaken for municipalities identified during the OAP to determine if the municipalities are taking steps to promote compatible land use and protect the operating environments for airports. Municipalities near Oregon airports were investigated to determine the following key land uses controls:

- » Has the municipality adopted land use zoning controls?
- » Does the municipality have an airport-specific overlay zone or district?
- » Does the municipality have a land use map that shows the location of the airport?
- » Has the municipality adopted some type of height zoning?

The following table shows municipalities near Madras Municipal Airport and summarizes the status of land use controls for each. Municipalities and airports throughout Oregon should work together to help ensure airports are protected from incompatible land uses and from the encroachment of obstacles that pose a height hazard to safe airport operations.

LAND USE CONTROL SUMMARY FOR MADRAS MUNICIPAL AIRPORT

Time of Control	Jurisdictions In	Jurisdictions Impacting Airport		
Type of Control	City of Madras	Jefferson County		
Airport Zone	Yes	Yes		
Adopted Height Zoning Restrictions	Yes	Yes		
RPZ Protection	Yes	Yes		
Airport Safety Overlay Zone	Yes	Yes		

Source: Angelo Planning Group, Jviation



AIRPORT REPORT CARD AND RECOMMENDATIONS

This section provides information on ODA facility/service objectives associated with a Category IV airport in the OAP. The "report card" on the following pages shows Madras Municipal Airport's ability to meet its objectives. If the Airport does not meet an objective, an estimated cost to enable the Airport to meet the objective was developed. The report card for Madras Municipal Airport, developed as part of the OAP, is shown below. Only one deficiency, perimeter fencing, was identified as necessary for improving the Airport to meet all the facility objectives. There are no facility and services deficiencies identified at the Airport.

Category IV Performance Criteria		S33	Madras Municipal Airport	Madras	
Facilities	Basic Criteria	Actual	Action Needed to Meet Criteria	Estimated Cost	
Airside Facilities	,			1	
FAA – ARC	B-I	B-II			
NPIAS	Not an Objective	Yes			
Based Aircraft	≥10 (NPIAS Only); Not an Objective	67			
Runway Orientation	95% wind coverage	Yes			
Runway Length	3,000 feet Paved; 2,500 feet Turf	5,090		\$	-
Runway Width	60 feet Paved; 120 feet Turf	75		\$	-
Runway Pavement Type	Bituminous, Concrete, Turf	Bituminous			
Runway Pavement Strength	≥12,500 lbs. (Hard Surface Only)	12,500		\$	-
Runway Pavement PCI	60	57	Reconstruction or overlay		
Taxiways	Exit Taxiway(s)	Full Parallel			
Approach Type	Visual	Precision			
Visual Approach Aids	One Runway End	VASI, REIL			
Instrument Approach	Not an Objective	None			
Runway Lighting	LIRL	MIRL			
Taxiway Lighting	LITL/Reflectors	MITL		\$	-
General Facilities		'		-	
Rotating Beacon	Yes	Yes		\$	-
Lighted Wind Indicator	Yes	Lighted Wind Cone		\$	-
Weather Reporting	Not an Objective	AWOS			
Hangared Aircraft	75% of Based Aircraft	95%			
Apron Parking/Storage	30% of Daily Transient	100%		\$	-
Terminal Building	Not an Objective	Yes			
Auto Parking Spaces	Minimal (tenant/public)	30		\$	-
Fencing	Not an Objective	Partial fencing only			
Cargo	Not an Objective	Any available space on apron			
Deicing Facility	Not an Objective	None			
Services					
Fuel	100 LL	Yes		\$	_
FBO	Not an Objective	Yes			
Ground Transportation	Not an Objective	Onsite rental car,			
Food Service	Not an Objective	No			
Restrooms	Yes	Yes			
Pilot Lounge	Not an Objective	Yes			
Snow Removal	Yes	Yes		\$	_
Telephone	Not an Objective	Yes			
Total				\$	-

Source: Jviation, Century West, Marr Arnold Planning



OTHER IDENTIFIED FACILITY IMPROVEMENT COSTS

Projects identified in the deficiencies analysis from the OAP represent a portion of the total development and maintenance costs that Oregon airports could require in the near term. In order to have a better picture of total investment needs for Oregon's airport system, it is important to also consider projects identified in each airport's current Statewide Capital Improvement Program (SCIP) and in Oregon's most recent Statewide Pavement Maintenance Program (PMP).

SCIP - Current SCIPs were reviewed to provide ODA with a general understanding of what projects are already being considered on the local level that would address deficiencies noted in the OAP. A review was performed to ensure project costs were not duplicated between the OAP and current SCIP projects for each airport. Analysis of 2018 SCIP data indicates that nearly \$3.7 million in improvements for Madras Municipal Airport are identified in the SCIP over the next five to ten years. This estimate does not include transfers or PMP funds.

ODA SCIP Improvements (S33)	Costs
Parallel Taxiway Design	\$268,886
Parallel Taxiway Rehabilitation	\$2,953,003
Master Plan Update & AGIS	\$166,667
Extension EA	\$277,778
Total	\$3,666,334

Source: ODA SCIP 2018, Jviation analysis

PMP - ODA's Pavement Maintenance Program (PMP) identifies maintenance, repair, and rehabilitation projects needed to sustain functional pavements at Oregon airports. The PMP program provides some level of pavement maintenance for all paved airports across the state. For NPIAS airports receiving federal monies, this work assists the airports in meeting their grant assurances. Projects in the PMP for Madras Municipal Airport are estimated at more than \$1.9 million between 2018 and 2023.

Cost Summary - The OAP v6.0 summarized the Airport's development needs over the next five to ten years. Costs to improve and maintain the Airport over that time frame consider not only projects identified by the OAP, but also projects from ODA's Pavement Maintenance Program and the Airport's own locally generated capital improvement plan reported to ODA (SCIP). These three sources indicate an estimated \$5.6 million will be needed to maintain and improve the Airport over the next ten years.

As ODA's Statewide Economic Impact Study has shown, on an annual basis the Madras Municipal Airport supports an estimated \$3.5 million in economic benefit. The Airport's annual economic impact far exceeds its annual financial need for maintenance and improvement. ODA's economic impact analysis shows the Airport is well worth the investment.



This page is intentionally blank.