

Figure C-0-1. Waters where Core Cold Water Use is unattainable due to naturally occurring temperatures, North Fork Smith River and tributaries, South Coast Basin

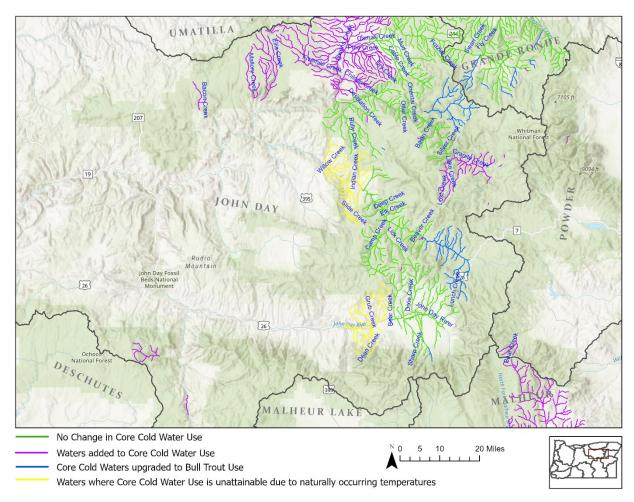


Figure C-0-2. Waters where Core Cold Water Use is unattainable due to naturally occurring temperatures, John Day Basin

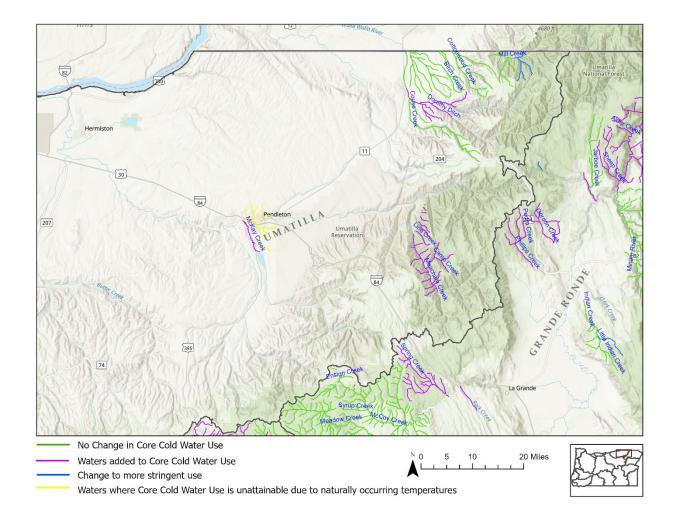


Figure C-0-3. Waters where Core Cold Water Use is unattainable due to naturally occurring temperatures, Umatilla Basin

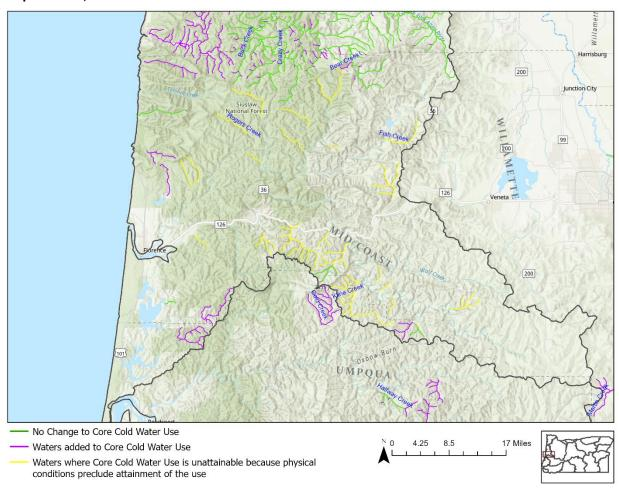


Figure C-0-4. Waters where Core Cold Water Use is unattainable because physical conditions preclude attainment of the use, Mid Coast Basin.

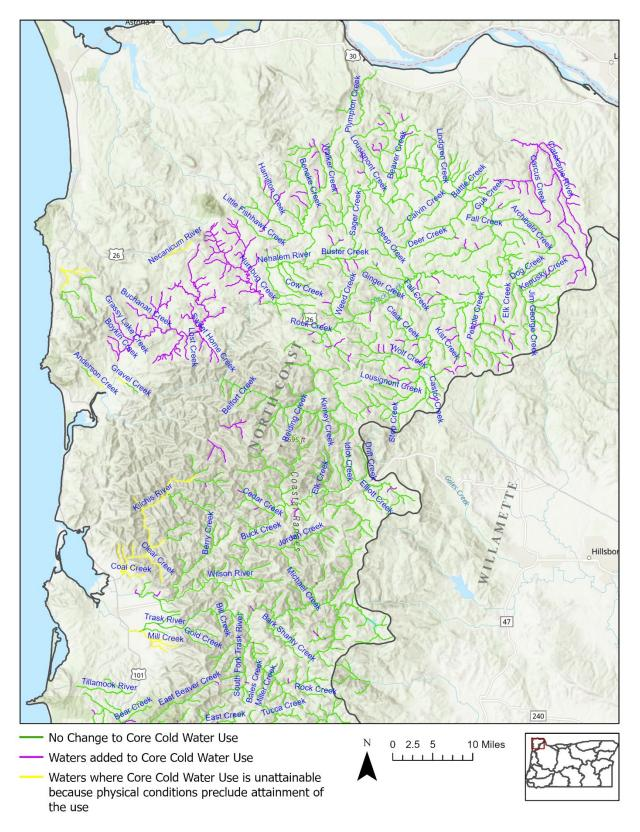


Figure C-5. Waters where Core Cold Water Use is unattainable because physical conditions preclude attainment of the use, North Coast Basin.

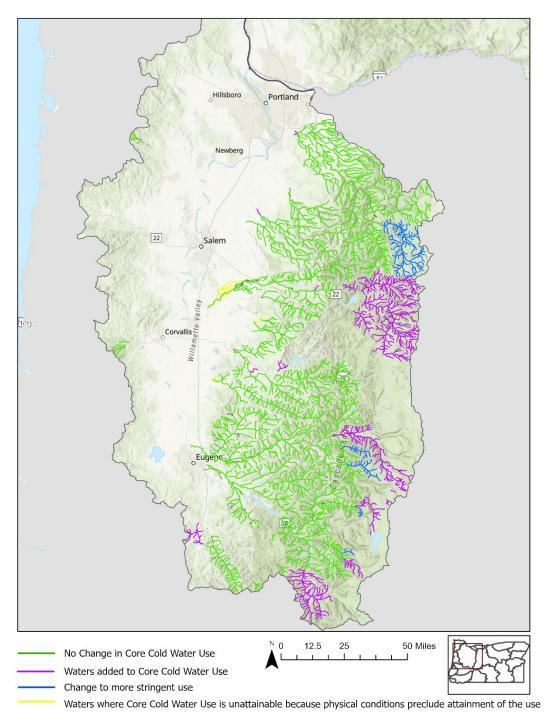


Figure C-6. Waters where Core Cold Water Use is unattainable due to physical conditions, Willamette Basin.

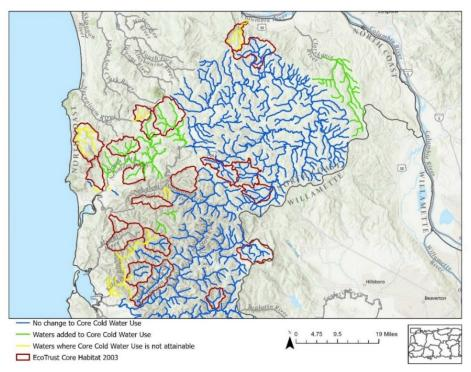


Figure C-0-7. Waters where Core Cold Water Use is not attainable due to physical conditions, North Coast Basin.

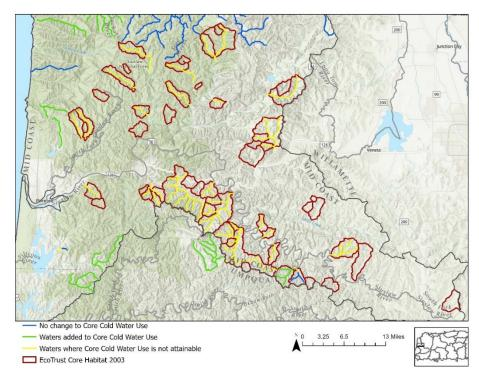


Figure C-0-8. Waters where Core Cold Water Use is not attainable due to physical conditions, Mid Coast Basin.

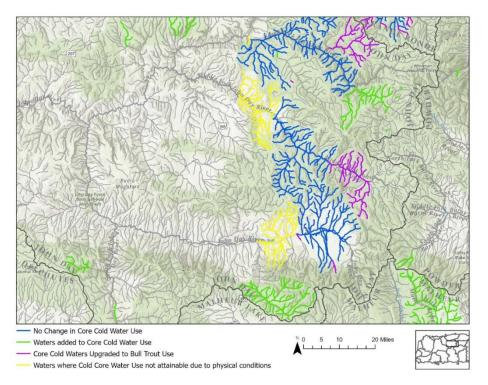
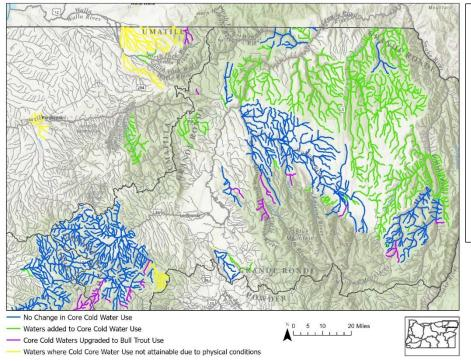


Figure C-0-9. Waters where Core Cold Water Use is Unattainable Due to Physical Conditions, John Day River Basin.



NOTE: We found a couple of errors from this map at the last minute. We are not proposing to change CCW use in the Walla Walla area near the Washington border or the Beaver Creek area, Grand Ronde watershed near the bottom of the map. So the only proposed change on the map is the Umatilla River around Pendleton.

Figure C-0-10. Waters where Core Cold Water Use is Unattainable Due to Physical Conditions, Umatilla and Grand Ronde Basins.

Table C-1. Excerpt from ODFW Timing Table, John Day River above Canyon Creek, indicating Bull Trout FMO Use Does Not Occur During July and August. See Figure C-6.

Waterway ID: JohnDay01																							
Life Stage/Activity/Species	J	an	Feb	Mar		Apr		May		Jun		Jul		Aug		Sep		Oct		Nov		Ď	ес
Adult Fluvial or Adfluvial Migration																							
Bull Trout Fluvial																							
Westslope Cutthroat Trout Fluvial																							
Redband (Native Rainbow) Trout																							
Western Brook Lamprey - Resident																							
	Represents periods of peak use based on professional opinion.																						
		Represents lesser level of use based on professional opinion.																					
		Represents periods of presence, either with no level of use OR uniformly distributed level of use indicated													·								

Table C-2. Excerpts from ODFW Timing Table, Middle Fork John Day River above US Highway 395, indicating Bull Trout FMO Use Does Not Occur During July and August. See Figure C-6.

Waterway ID: JohnDay03																												
Life Stage/Activity/Species	Já	Jan		Jan		an		r Feb		Mar		Apr		May		Jun		Jul		Aug		Sep		ct	Nov		D	ес
Adult Fluvial or Adfluvial Migration																												
Bull Trout Fluvial																												
Red Band Trout Fluvial																												
Western Brook Lamprey - Resident																												
			Represents periods of peak use based on professional opinion.																									
		pro	Represents lesser level of use based on professional opinion.																									
		Represents periods of presence, either with no level of use OR uniformly distributed level of use indicated																										

Table C-3. Excerpts from ODFW Timing Table, Umatilla River, Cayuse to Mouth, indicating Bull Trout FMO Use Does Not Occur During July and August. See Figure C-7.

Timing Unit ID: 10202																							
Life Stage/Activity/Species	J	an	Feb		Mar		Apr		May		Jun		Jul		ug	Sep		Oct		Nov		Dec	
Adult Fluvial or Adfluvial Migration																							
Redband (Native Rainbow) Trout																							
Bull Trout																							
		Represents periods of peak use based on professional opinion.																					
		Represents lesser level of use based on professional opinion.																					
			epresen el of us				ores	ence	e, eitl	her v	vith	no le	evel	of us	e Ol	Run	iforn	nly d	distri	bute	ed		

## **Translation or other formats**

<u>Español</u> | 한국어 | 繁體中文 | <u>Pусский</u> | <u>Tiếng Việt</u> | <u>Munical No.452-4011</u> | TTY: 711 | deginfo@deq.oregon.gov

## **Non-discrimination statement**

DEQ does not discriminate on the basis of race, color, national origin, disability, age or sex in administration of its programs or activities. Visit DEQ's <u>Civil Rights and Environmental Justice page.</u>