Total Maximum Daily Loads (TMDLs): Temperature TMDL Replacement project: **Willamette Subbasins**

Apr. 6, 2023, 1 p.m. PT Rule Advisory Committee meeting #2



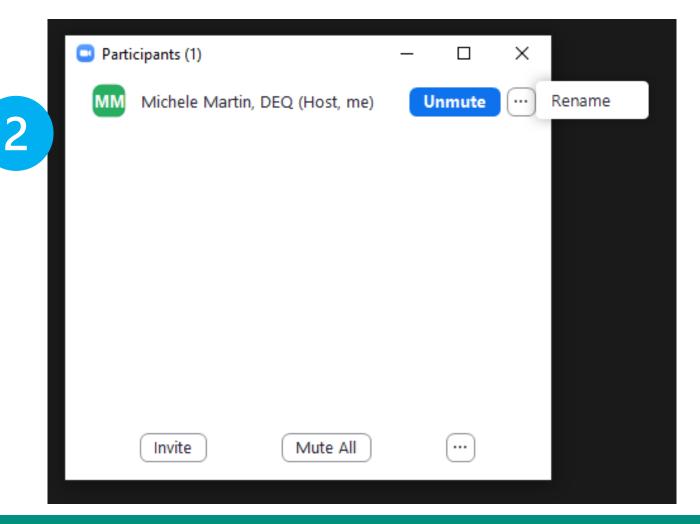


Time	Торіс
1 p.m.	Welcome, introductions, meeting agenda
1:10 p.m.	Draft Total Maximum Daily Load rule, changes from meeting #1
2 p.m.	Draft Water Quality Management Plan, changes from meeting #1
2:50 p.m.	Break (5 min.)
2:55 p.m.	Draft Fiscal and Economic Impact Statement
3:25 p.m.	Wrap up, next steps
3:30 p.m.	Adjourn meeting



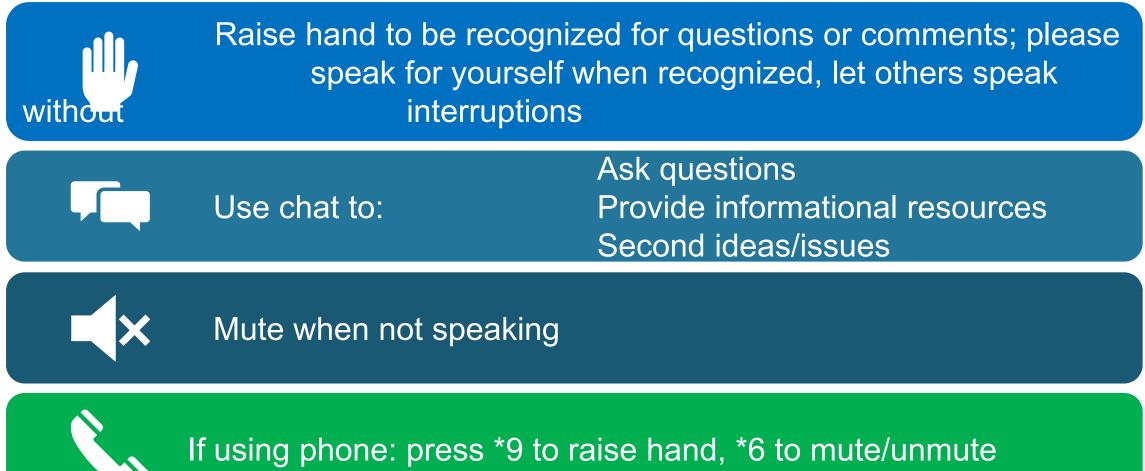
Add "AC" to your name in Zoom to identify you as an advisory committee member, e.g., AC Michele Martin







Zoom logistics and meeting ground rules





Rule advisory committee meeting materials

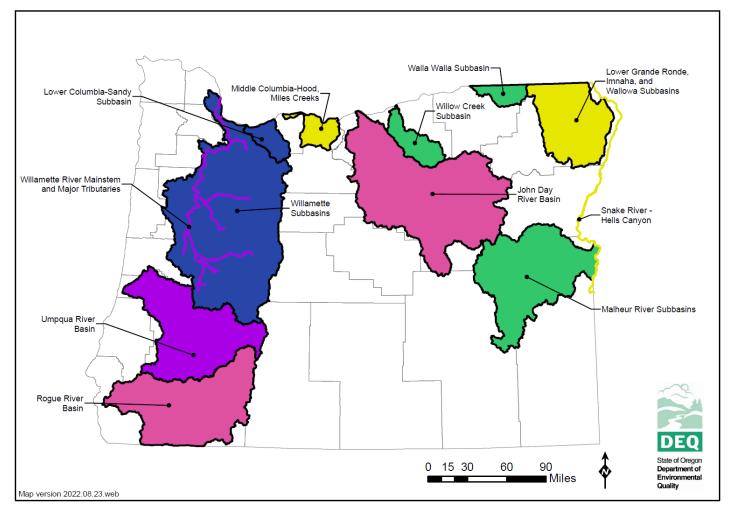
1. Agenda

- 2. Rule Draft Total Maximum Daily Loads for Willamette Subbasins, Temperature (clean copy and redline)
- **3.** Rule Draft Water Quality Management Plan, Willamette Subbasins, Temperature (clean copy and redline)
- 4. Draft Fiscal and Economic Impact Statement, Willamette Subbasins (clean copy and redline)
- 5. Draft TMDL Technical Support Document (TSD)

Meeting materials are online:

https://www.oregon.gov/deq/rulemaking/Pages/willamettetempTMDL.aspx

Temperature TMDL Replacement project areas



Project website: https://www.oregon.gov/deq/wq/tmdls/Pages/tmdlreplacement.aspx



Key dates for **EPA approval or disapproval** of Temperature TMDLs

Jan. 15, 2024

- Willamette Subbasins*
- Lower Columbia-Sandy Subbasin

Feb. 28, 2025

- Willamette River Mainstem and Major Tributaries*
- Umpqua River Basin

April 17, 2026

- Rogue River Basin
- John Day River Basin

May 29, 2028

- Walla Walla Subbasin
- Willow Creek Subbasin
- Malheur River Subbasins

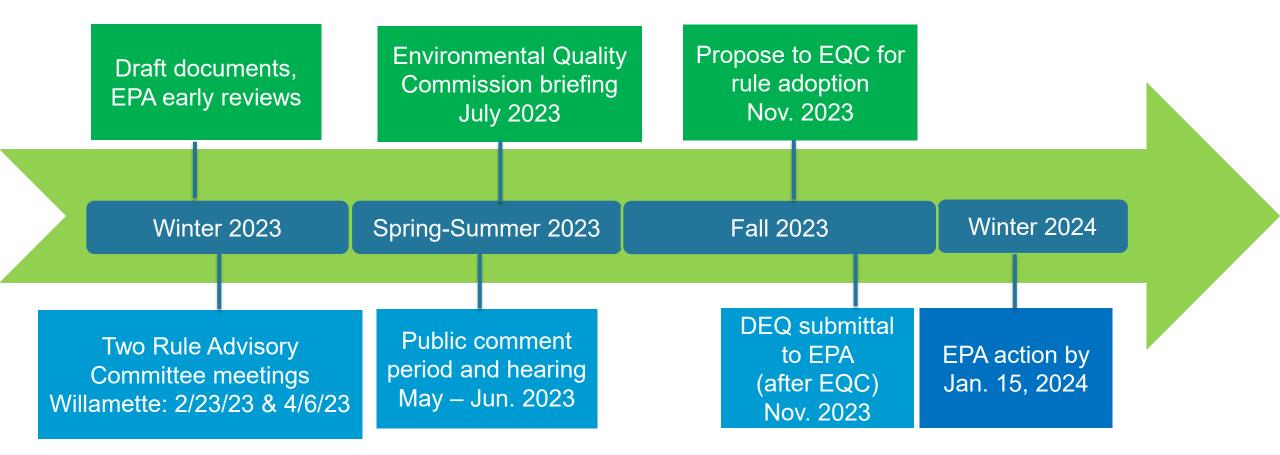
June 4, 2027

- Snake River Hell's Canyon
- Lower Grande Ronde, Imnaha, and Wallowa Subbasins
- Middle Columbia-Hood, Miles Creeks

*The Willamette temperature TMDL replacement will occur in two waves: Jan. 15, 2024, and Feb. 28, 2025



Willamette Subbasins Temperature TMDL Replacement rulemaking milestones



Project website: https://www.oregon.gov/deq/wq/tmdls/Pages/tmdlreplacement.aspx



Abbreviations – partial list

- **BLM** Bureau of Land Management
- **DMA** Designated Management Agency
- **DOGAMI** Dept. of Geology and Mineral Industries
- **DSL** Dept. of State Lands
- **FIS** Fiscal Impact Statement
- HUA Human Use Allowance
- **ODA** Oregon Dept. of Agriculture
- **ODF** Oregon Dept. of Forestry
- **ODFW** Oregon Dept. of Fish & Wildlife
- **OSMB** Oregon State Marine Board

OWEB – Oregon Watershed Enhancement Board **RAC 1** – rule advisory committee meeting 1 **RAC 2** – rule advisory committee meeting 2 **RP** – Responsible Person **SWCD** – Soil and water conservation district **TMDL** – Total Maximum Daily Load(s) **USFS** – U.S. Forest Service WLA – waste load allocations **WQMP** – Water Quality Management Plan **WWTP** – waste water treatment plant



Total Maximum Daily Loads – Willamette Subbasins





Total Maximum Daily Load – changes from RAC 1

- 1. Addition of cool water species narrative criteria (Section 4, Table 4.2)
- 2. Overview of temperature water quality data evaluation (Section 6)
- 3. Clarification that human use allowance includes existing buildings and existing utility infrastructure (Section 9.1)
- 4. Updates to NPDES point source human use allowance (Section 9.1) and waste load allocations (Section 9.1.1)
- 5. Addition of dam and reservoir surrogate measure (Section 9.1.2.1.1)
- 6. Addition of equation to allow recalculation of site specific effective shade targets (Section 9.1.2.1.2)
- 7. Removal of Lower Columbia-Sandy TMDL table (hidden table reference). (Section 9.1.2.1.2)
- 8. Margin of safety narrative (Section 9.2)
- 9. Moved long effective shade tables to Section 12

Human use allowance and waste load allocation changes from RAC 1

- 1. Updated HUA for some point sources from 0.10 to 0.075 deg-C. Consistent with allocations in 2006 TMDL and with NPDES permit limits.
- 2. Cumulative NPDES point source HUA increased to 0.15 deg-C for streams with two NPDES discharges. Reserve Capacity reduced to 0.08 deg-C. Addresses potential cumulative warming.
- 3. Added allocation for International Paper Springfield (outfall 003).
- 4. Removed allocations for some point sources that no longer hold an a NPDES permit.
- 5. All other allocations remain the same as presented in the draft at RAC 1.



Effective shade curve surrogate measure

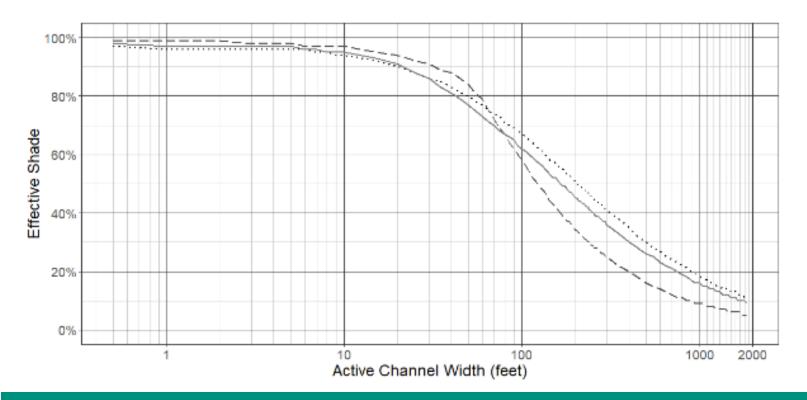
Table 9.12. Vegetation height, density, overhang, and horizontal distance buffer widths used to derive generalized effective shade curve targets for each mapping unit.

Mapping Unit	Height (m)	Height (feet)	Density (%)	Overhang (m)	Buffer Width (m)
Qff1	40.7	134	70%	4.9	36.8

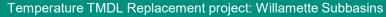
Qff1

E-W Stream Aspects --- N-S Stream Aspects

NW-SE, NE-SW Stream Aspects



TMDL section 9.1.2.1.1





Effective shade curve surrogate measure table

Table 12.1 Effective shade targets for stream sites in the Qff1 mapping unit.

Active Channel Width (m)	Active Channel Width (feet)	Effective Shade Target for E-W Stream Aspects	Effective Shade Target for NW-SE, NE-SW Stream Aspects	Effective Shade Target for N-S Stream Aspects
0.2	0.5	97%	98%	99%
0.3	1	96%	97%	99%
0.6	2	96%	97%	99%
0.9	3	96%	97%	98%
1.2	4	96%	97%	98%
1.5	5	96%	97%	98%
1.8	6	96%	96%	97%
2.1	7	95%	96%	97%
2.4	8	95%	95%	97%
2.7	9	94%	95%	97%
3	10	94%	95%	97%
4.6	15	92%	93%	95%
6.1	20	90%	91%	94%
7.6	25	88%	88%	92%

TMDL section 12

Vegetated buffer width literature review

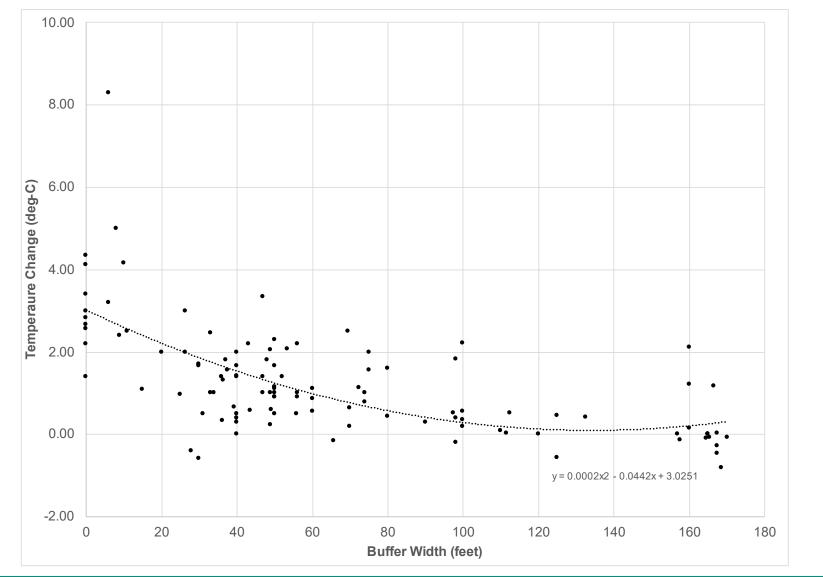
Question: What buffer width treatment minimizes stream temperature increases?

- Buffer treatment and temperature or shade response extracted from published articles or reports; or obtained directly from authors. See "Temperature and Shade Values" listed under technical support document <u>https://www.oregon.gov/deq/rulemaking/Documents/wstTMDLm2TSV.pdf</u>
- Temperature response from buffer width treatments
- Shade response from buffer width treatments
- Temperature response from shade reduction

Buffer recommendation of 120 feet based upon no increase in temperature or reduction in shade

Acknowledgements: Cowan et al. 2019, Leinenback, 2013

Temperature response from buffer width treatments

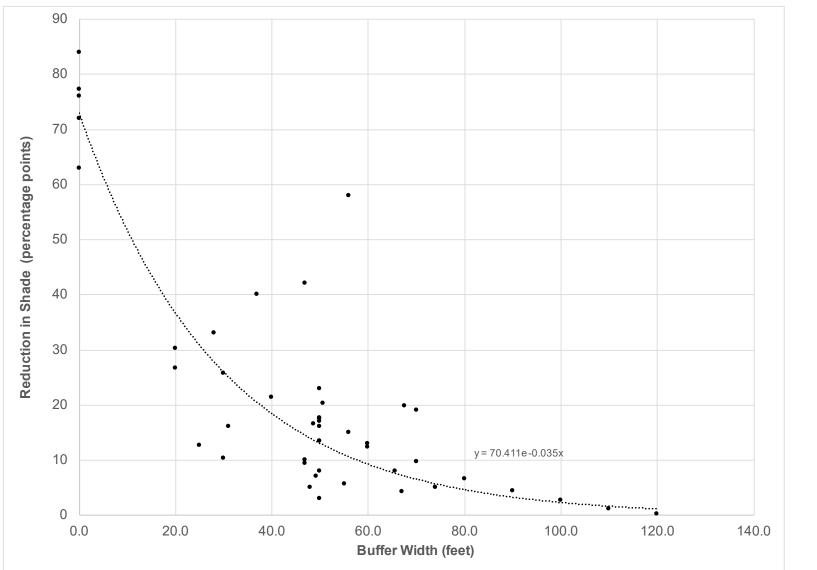


N = 112 studies = 12



16 **DEQ**

Shade response from buffer width treatments

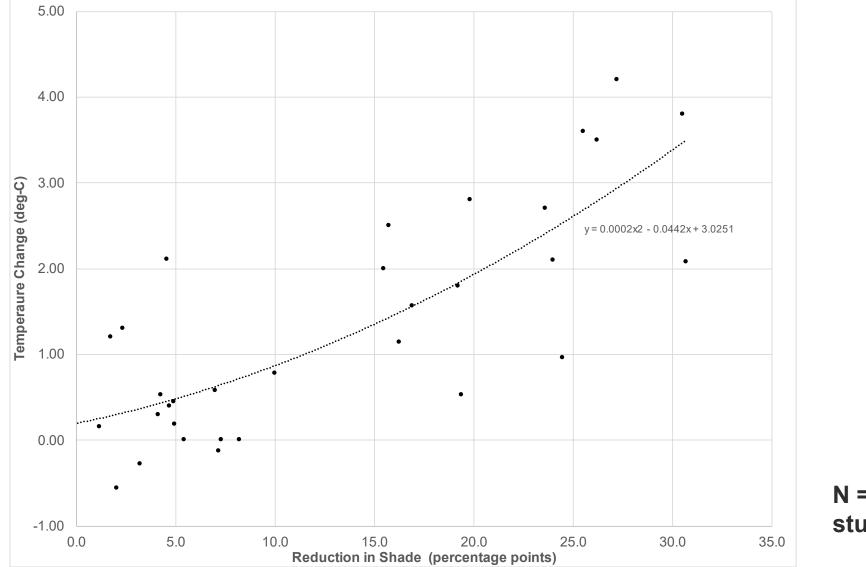


N = 80 studies = 7



17 DEQ


Temperature response from shade reduction





Total Maximum Daily Loads Willamette Subbasins

Questions?





Water Quality Management Plan – Willamette Subbasins





Water Quality Management Plan components

What the slides will cover...

- 1. Summary of responsible persons, including Designated Management Agencies
 - RPs and DMAs removed from WQMP following RAC 1
- 2. Responsible persons, including Designated Management Agencies not required to submit implementation plans
- 3. Management strategies responsible persons, including Designated Management Agencies will use to reduce pollutant loading and achieve load allocations
 - Shade assessment
- 4. Timeline for strategy implementation and a schedule for completing measurable milestones
- 5. Timelines for performance monitoring and Water Quality Standards

Water Quality Management Plan proposed Responsible Persons and Designated Management Agencies

Responsible person/ DMA Type	Count
Cities	70
Water Conveyance Entities	20
Counties	12
Railways	12
State Agencies	9
Federal Agencies	5
Public and Private Utilities	3
Special Districts	2
Transportation	2

Responsible persons and Designated Management Agencies removed from Appendix A

- Sovereign Tribal Nation
- Unincorporated cities
- Did not have ownership or jurisdiction of a streamside area within the TMDL project area
- The general ownership of a streamside area was identified but unable to identify the specific responsible person/ DMA



Upper Coast Fork Willamette River



Proposed Responsible persons and Designated Management Agencies removed from Appendix A

Responsible person/ DMA Type	Count
Cities	8
Water Conveyance Entities	3
Railways	3
State Agencies	4
Federal Agencies	2
Tribal Government	1

Responsible persons and Designated Management Agencies not required to submit an implementation plan



Amazon Creek, tributary to Long Tom River

- Unclear what measures they need to and can implement to address the TMDL shade measures
- Existing DMAs that implement another temperature TMDL throughout their jurisdiction
- Few riparian acres of jurisdiction or jurisdiction also under authority of another DMA, such as ODA or ODF
- May be required to submit implementation plan in future



Proposed Responsible Persons and Designated Management Agencies not required to submit an implementation plan

Responsible person/ DMA Type	Count
Cities	1
Counties	3
Water Conveyance Entities	20
Railways	12
State Agencies	4
Public Utility	2



Management strategies - minor edits based on RAC input WQMP section 2.0

- Added identification and protection of cold water refuges to Table 2
- Noted permits are often needed for channel modification work
- Added that DMAs need to conduct sitespecific evaluations of streams (rather than DEQ guidance in WQMP)



U.S. Fish & Wildlife staff re-seeding wetland Photo credit: Johnson Creek Watershed Council

Prioritizing areas for restoration and protection

WQMP section 5.3.2, page 19

No changes from RAC 1

- Shade gap percent difference between current effective shade and site potential effective shade (restored condition)
- Compare current riparian vegetation characteristics to a restored riparian condition



McKenzie River, Oregon



Proposed shade assessment tools requirement WQMP section 5.3.2, page 19

- Measure effective shade at the stream surface using standard stream monitoring equipment, such as the Solar PathfinderTM, or advanced methods using hemispherical imagery. Determine vegetation type, canopy density, stream width and stream orientation.
- Confirm and protect or establish overstory, woody vegetation in a 120-foot width buffer zone from the stream bank.
- Conduct modeling using the Heat Source model (as used in this TMDL) or another method approved by DEQ through the implementation plan approval process.
- Assessment to be completed by:
 - Year 3 of implementation for Federal and State agencies that must submit an implementation plan
 - Year 5 of implementation for all other DMAs

Designated Management Agency required performance monitoring and water quality monitoring WQMP sections 5.3 and 6.1

- All Responsible Persons, including DMAs are required to track and monitor implementation
- DEQ monitors and assesses stream temperatures overtime to determine status of water quality and landscape conditions
- DEQ anticipates developing a temperature monitoring plan to assess attainment of temperature standards over time <u>that will also include DMA monitoring data.</u> ODA, ODF, BLM and USFS are required to work with DEQ in developing and implementing this plan.



HOBO Tidbit temperature logger

Oregon Watershed Restoration Inventory

Should responsible persons and DMAs be required to enter restoration data into **OWRI**?

- The RAC 2 version of the WQMP proposes to require DMAs to enter temperature related restoration activities into OWRI, or other DEQ-approved publicly accessible databases (Section 5.3.4, page 20)
- It is DEQ's expectation that DMAs would enter project information, rather than landowners
- Privacy concerns: DMA/OWEB can attribute a project to a public entity, such as a SWCD, ۲ rather than a specific landowner if needed
 - More specific location information increases DEQ's ability to report on restoration and implementation actions



Schedule for implementation plan submittal WQMP section 5.4, page 24

Plans proposed to be due 18 months after EQC adoption of the Willamette Mainstem Temperature TMDL and must include:

- Management strategies that the entity will use to achieve load allocations and reduce pollutant loading
- Timeline for strategy implementation and a schedule for completing measurable milestones
- Performance monitoring and a plan for periodic review and revision of implementation plans; annual and Year Five reporting
- Shade Assessment and timeframe to complete



Soap Creek, tributary to Luckiamute River



Timeline for attaining water quality standards

- A required element in the WQMP
- Modeling used in some TMDLs to quantify and literature reviews in other TMDLs for the relationships between the implementation of management strategies to achieve allocations and water quality standards
- Water quality monitoring required to determine progress toward meeting water quality standards
- Adaptive management will be used to develop effective implementation plans and achieve water quality standards



Water Quality Management Plan Willamette Subbasins

Questions?





Break – back at 2:50





Fiscal impact analysis

Oregon APA (ORS Chapter 183)

- Public notice must include a Statement of Fiscal Impact
- DEQ must solicit input from a rule advisory committee on:
 - Whether the rule has fiscal impact
 - The extent of that impact
 - Whether the rule will have a significant adverse impact on small businesses
- Racial equity statement <u>ORS 183.335(2)(b)(F)</u>

https://www.oregonlegislature.gov/bills_laws/ors/ors183.html

- Environmental justice consideration <u>ORS 182.545</u>
 https://www.oregonlegislature.gov/bills_laws/ors/ors182.html
- Land use compatibility statement



Fiscal impact analysis: updates from RAC 1

- 1. Added acknowledgement of potential monitoring costs for the USFS, BLM, ODA, and ODF
- 2. Updated percent land adjacent to stream managed by BLM, ODA, and ODF
- 3. "May" to "will" require TMDL implementation plans for ODA and ODF
- 4. Added comment from one RAC member that acknowledges financial incentive programs can be challenging for individual landowners or operators to navigate
- 5. Removed DSL, DOGAMI, and OSMB from FIS since DEQ proposes these agencies will not need to develop a TMDL implementation plan
- 6. Updated city and county numbers to reflect updated DMA list
- 7. Added comment from RAC member about significant adverse impact on small businesses
- 8. Environmental Justice considerations: recommend bilingual and physical educational materials be provided to the public

Fiscal impact analysis, questions for feedback

- 1. Will the draft rule have a significant adverse impact on small businesses?
- 2. If a significant impact is identified, how could DEQ reduce the fiscal impact on small business (ORS 183.333 and 183.450)
- 3. Will the proposed rule impact racial equity?
- 4. What are additional considerations for environmental justice for this draft rule?
- 5. What types of entities will be impacted by the proposed rule?
- 6. How and to what extent will the proposed rule have a positive, negative, or no impact on these entities?



Questions and discission








Rule advisory committee input - meeting #2 email <u>Willamette.TemperatureTMDL@DEQ.oregon.gov</u>	Due Apr. 14, 2023
Public notice (45 days)	May 2023 – Jun. 2023
Environmental Quality Commission meeting	Nov. 2023
EPA approval / disapproval due date	Jan. 15, 2024





Contacts and resources

Gene Foster, Water Quality Manager <u>eugene.p.foster@deq.oregon.gov</u> **Ryan Michie**, Water Quality Analyst lead <u>ryan.michie@deq.oregon.gov</u> **Michele Martin**, Project Manager <u>Michele.martin@deq.oregon.gov</u>

Andrea Matzke, Basin Coordinator <u>Andrea.matzke@deq.oregon.gov</u> Grace Goldrich-Middaugh, Basin Coordinator <u>grace.goldrich-</u> <u>middaugh@deq.oregon.gov</u> Evan Haas, Basin Coordinator <u>Evan.haas@deq.oregon.gov</u> Priscilla Woolverton, Basin Coordinator Priscilla.woolverton@deq.oregon.gov

Web pages (links to rulemaking pages, Quality Assurance Project Plans, more)

Project page:

https://www.oregon.gov/deq/wq/tmdls/Pages/tmdlRwillamette.aspx **Rulemaking page:** https://www.oregon.gov/deq/rulemaking/Pages/willamettetempTMDL.aspx **Committee input and rulemaking email:** Willamette.TemperatureTMDL@DEQ.oregon.gov

Title VI and alternative formats

DEQ does not discriminate on the basis of race, color, national origin, disability, age or sex in administration of its programs or activities.

Visit DEQ's Civil Rights and Environmental Justice page.

<u>Español</u> | <u>한국어</u> | <u>繁體中文</u> | <u>Pycский</u> | <u>Tiếng Việt</u> | <u>i</u> Contact: 800-452-4011 | TTY: 711 | <u>deqinfo@deq.state.or.us</u>

