



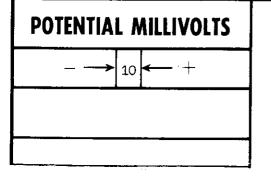
## ACOUSTIC VELOCITY

Service Ticket No. 04449 Remarks:

						T					
Change in Mud Type or Additional Samples						SCALE CHANGES					
Date Sample No.	1				Type Log		Depth	Scale Up Hole		Scale Down Hole	
Depth—Driller									1	-	
Type Fluid in Hole											
Dens. Visc.				I	···						
ph Fluid Loss	1	ı	ml	1					· · · · · · · · · · · · · · · · · · ·		
Source of Sample					EQUIPMENT DATA						
R <sub>m</sub> @ Meas. Temp.		@	å	@	°F	Run No.	Tool Ty	pe and No.	Pad Type	Tool Position	Other
R <sub>mt</sub> @ Meas. Temp.		@	۰È	@	°F	ONE				FREE	6 1/4 HOLE
R <sub>mc</sub> @ Meas. Temp.		@	۰Ę	@	°F						
Source: R <sub>mf</sub> R <sub>mc</sub>		F		1							
R <sub>m</sub> @ BHT	2.6 @100°F		@	°F						,	
R <sub>m</sub> , BHT	1.9	@1	00°F	@	°F						
R <sub>mc</sub> BHT	2.3	@1	00°F	@	°F						

Welex does not guarantee the accuracy of any interpretation of log data, conversion of log data to physical rock parameters, or recommendations which may be given by Welex personnet or which may appear on the log or in any other form. Any user of such data, interpretations, conversions, or recommendations agrees that Welex is not responsible, except where due to gross negligence or wilful misconduct, for any loss, damages, or expenses resulting from the use thereof.

5"= 100'

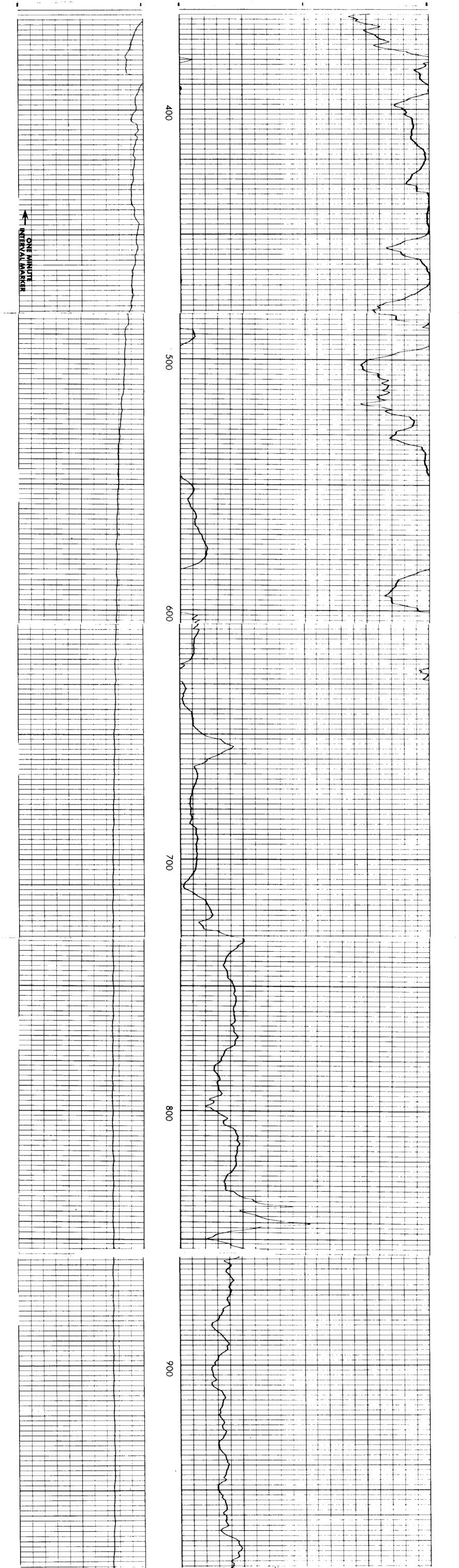


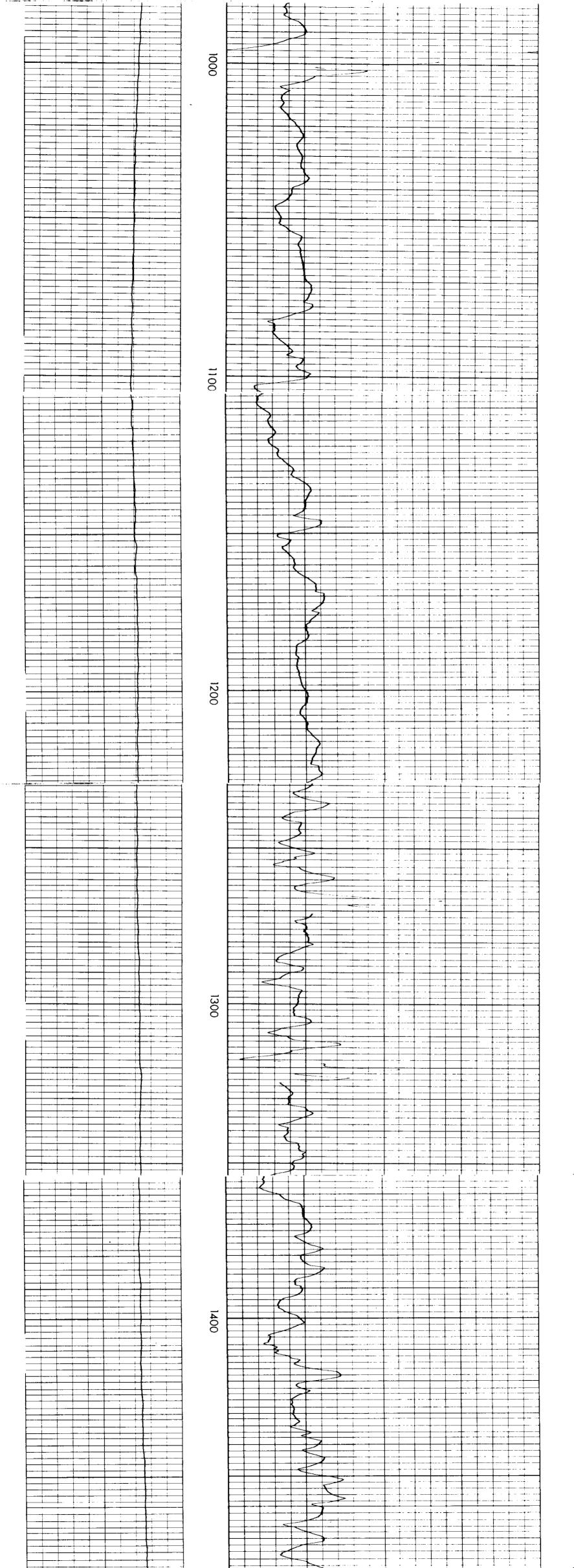
## TRAVEL TIME

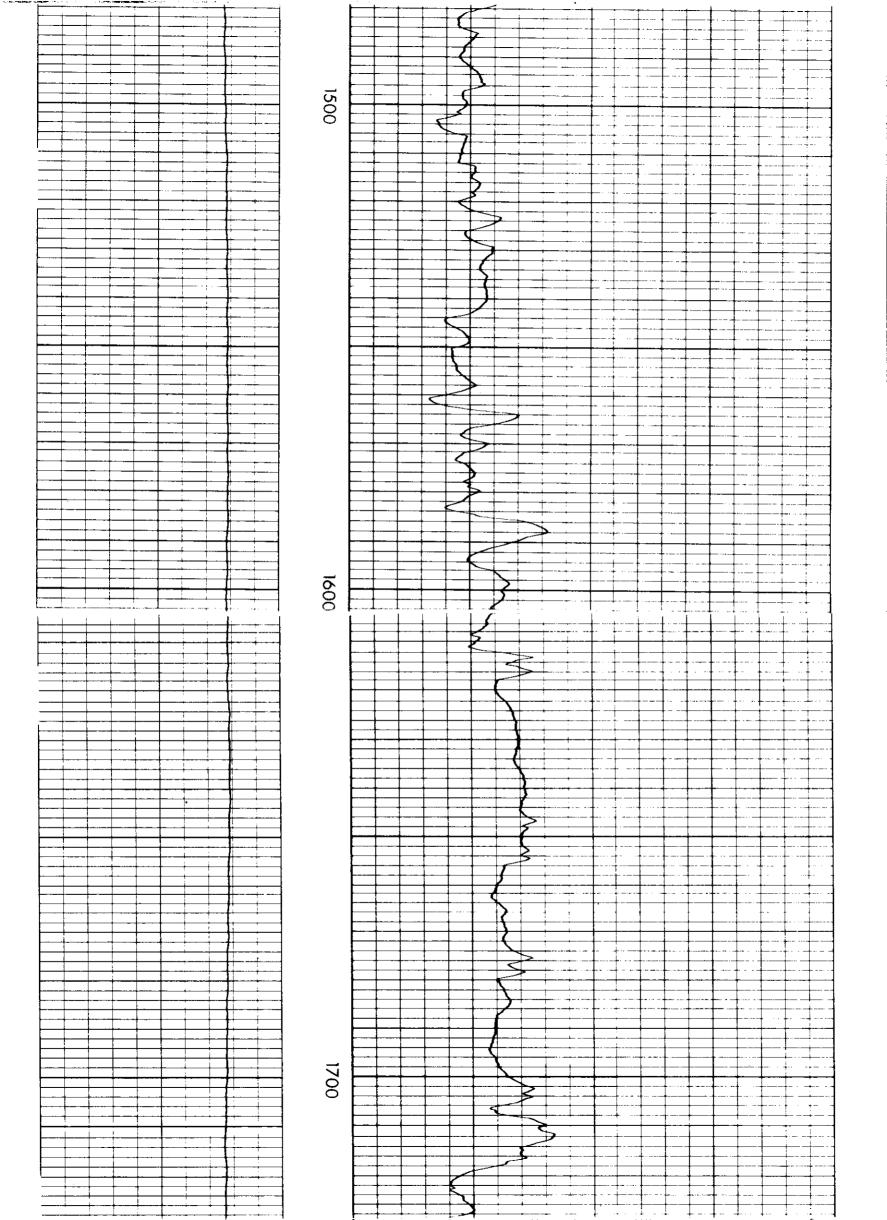
MICROSECONDS, PER FT.  $T \stackrel{3}{\longrightarrow} R_1 \stackrel{3}{\longrightarrow} R_2$ 

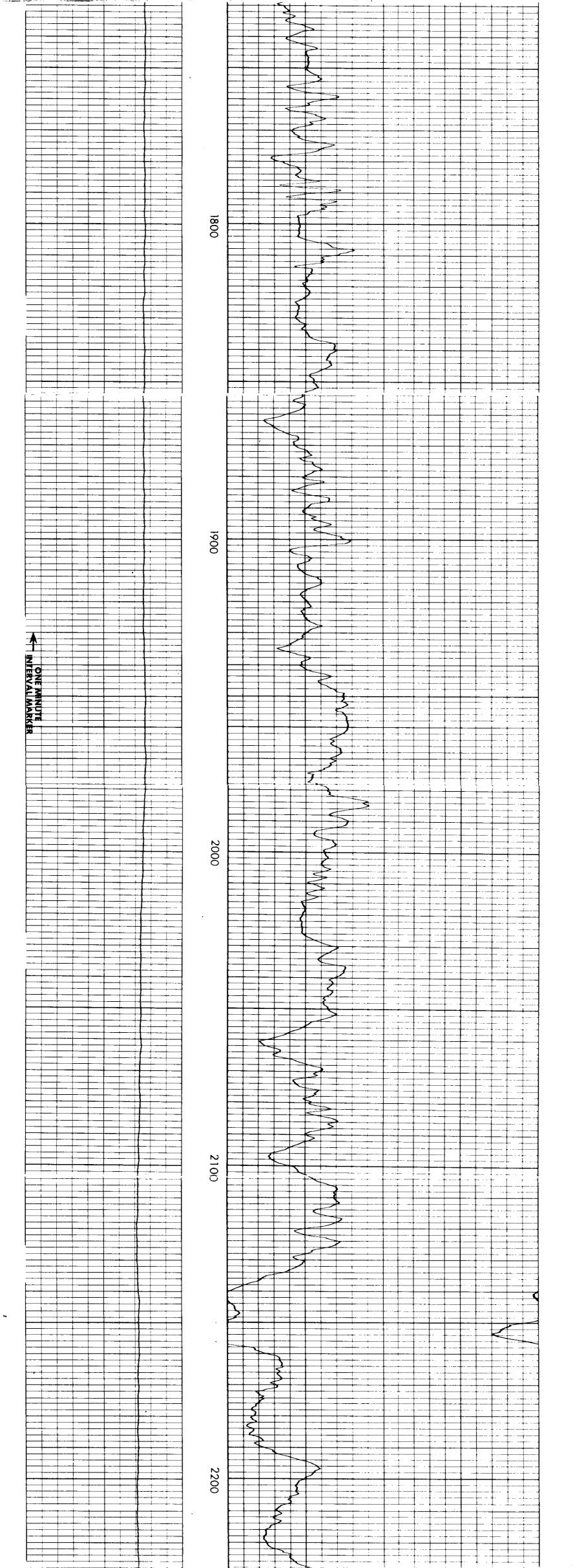
150 100 250 200

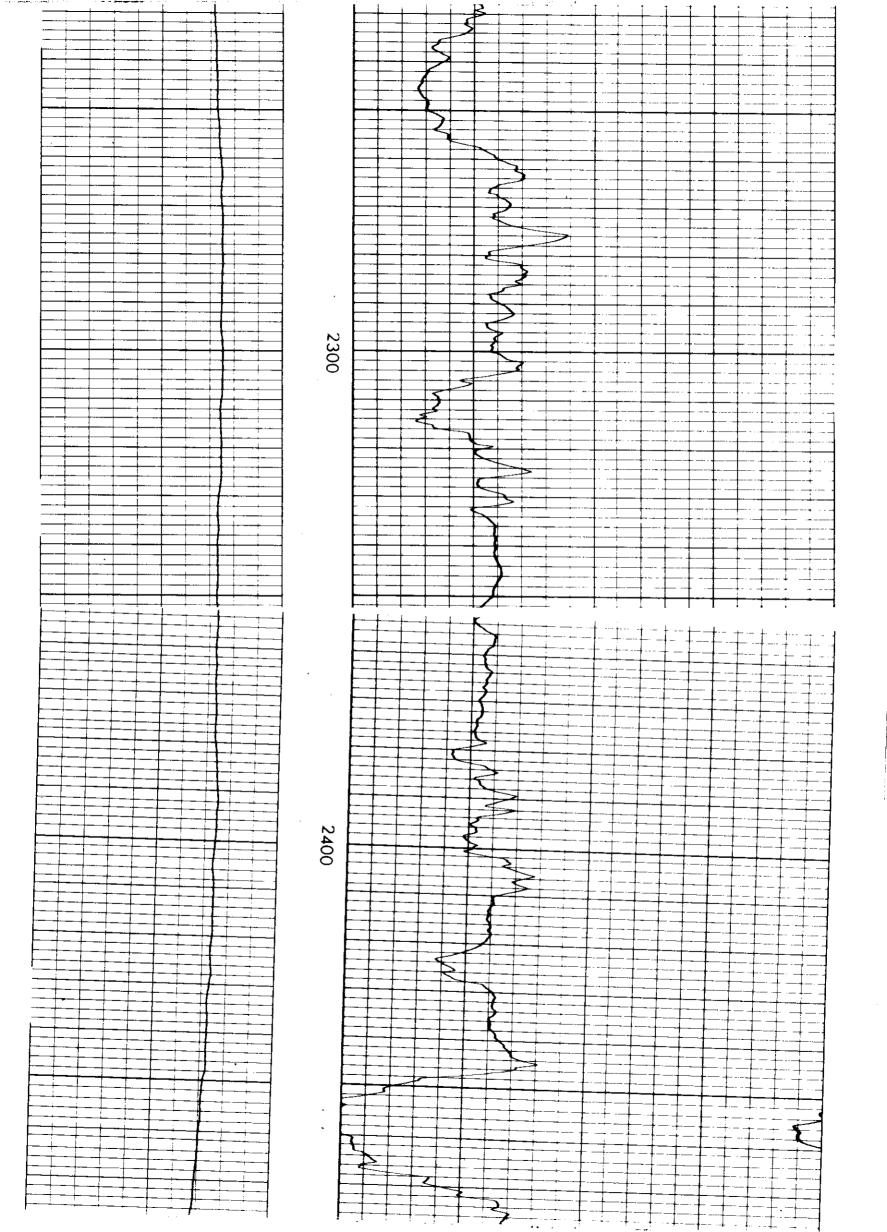
\_\_\_\_\_\_50

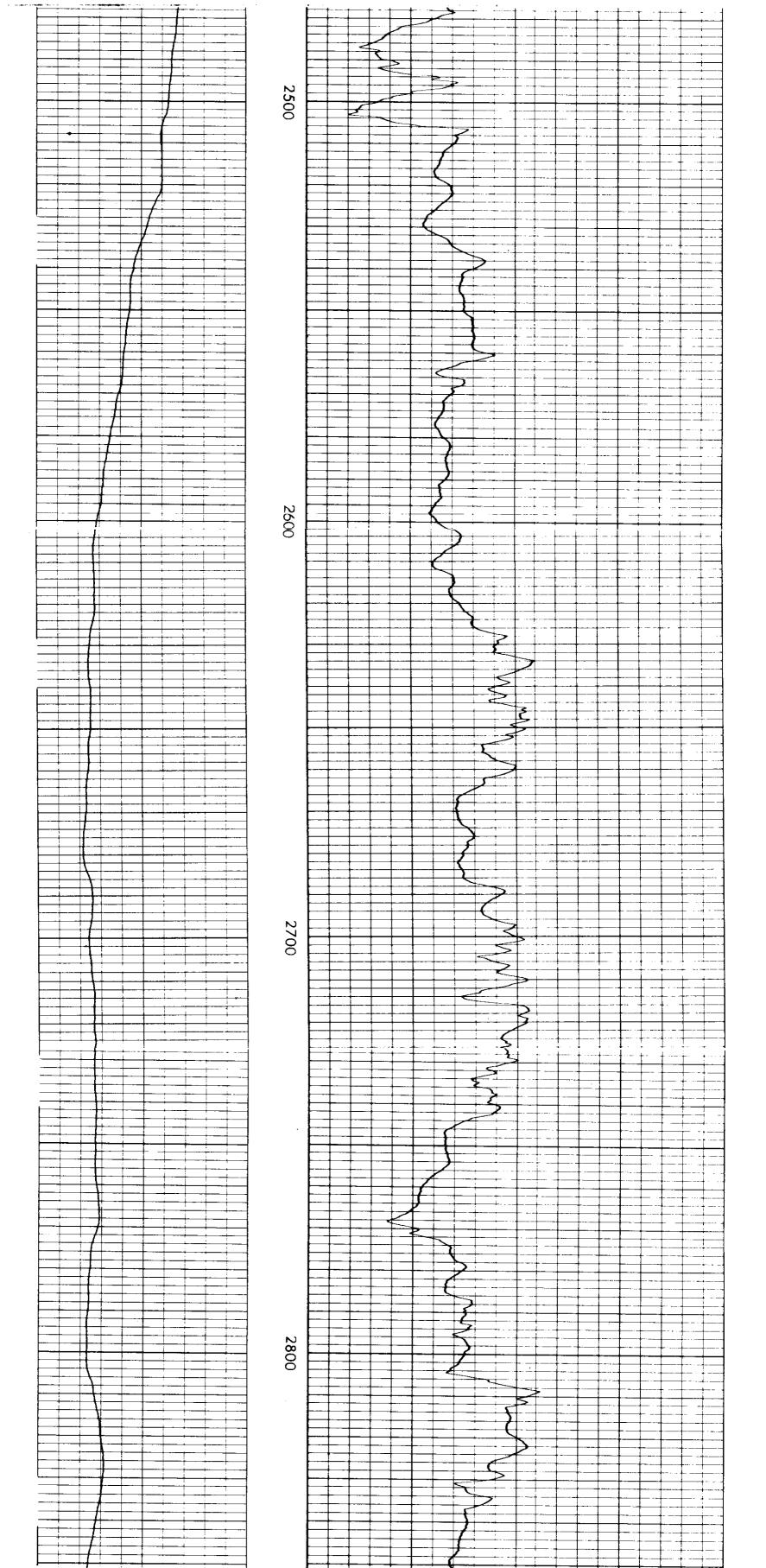


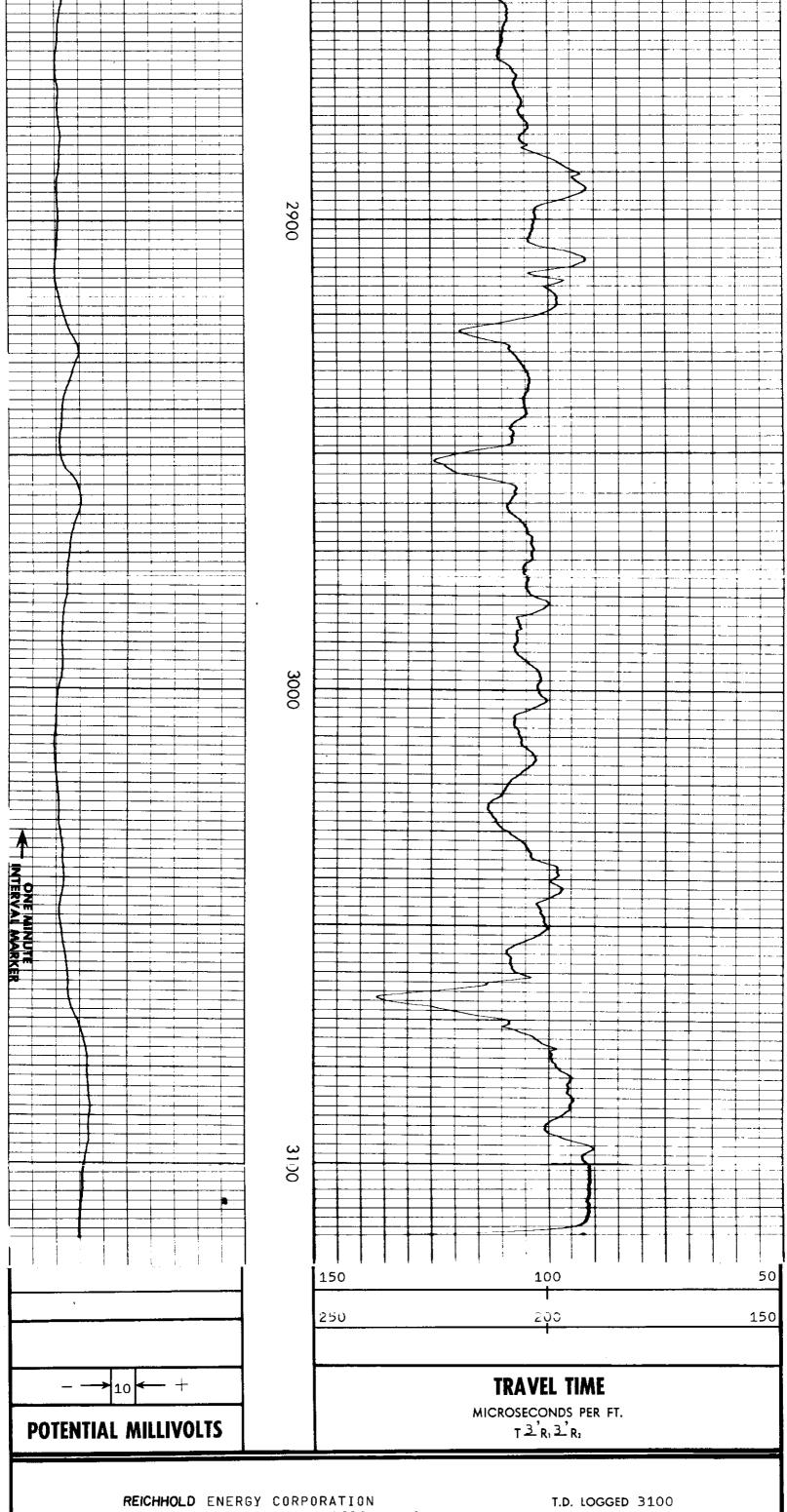












REICHHOLD ENERGY CORPORATION
COLUMBIA COUNTY NO. 1 REDRILL NO. 1
NEHALEM BASIN
COLUMBIA COUNTY, OREGON

T.D. LOGGED 3100
T.D. DRILLER 3105
T.D. WELEX 3105