



Eastern Oregon Economic Development Planning Project

Presentation to the
House Agriculture and Land
Use Committee

January 15, 2020

Palmer Mason, Senior Policy Advisor Kirstin Greene, Deputy Director Jon Jinings, Rural Specialist



Economic Opportunity Analyses (EOA)

<u>2018 – HB 5201</u>

The bill allocates \$300,000 "for the purpose of providing technical assistance grants to eastern Oregon counties for economic opportunity analyses (EOAs)."

Purpose

Provide assistance to Eastern Oregon communities for economic development planning

Objectives

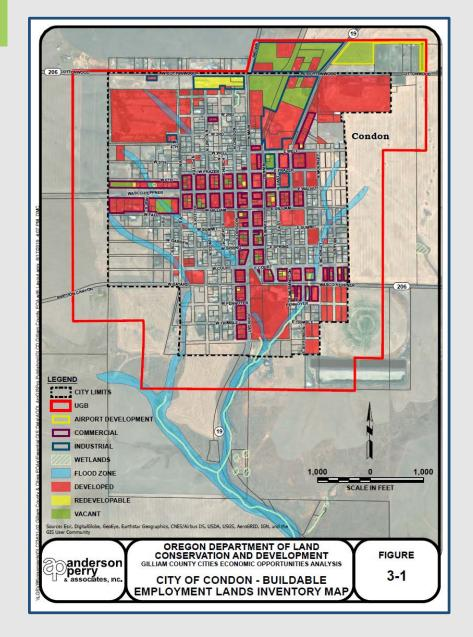
Effectively invest \$300,000 in 11 months



EOA Basics

Establish Land Supply

- Review Employment Trends
- Identification of Site Types
- Land Inventory
- Community Economic Development Potential
- Community Visioning



Working Draft City of Condon Economic Opportunities Analysis Anderson Perry, June 2019





EOAs ensure 20-year land supply

- Right type
- Right location

EOAs help in the expansion and recruitment of business



Photo credit: OregonLive



HB 5201 Eligibility

Who was eligible?

All cities and counties in Eastern Oregon

How did we prioritize?

Counties with population < 20,000 in a distressed area*



2018 Awards – County Wide Approach

32 cities in seven counties (26 adoption-ready EOAs)

BAKER

Baker City

Haines

Halfway

Huntington*

Richland

Sumpter

Unity

<u>GRANT</u>

Canyon City*

Dayville

Granite*

John Day

Long Creek*

Monument

Mt. Vernon

Prairie City

Seneca

HARNEY

Burns

Hines

LAKE

Lakeview

Paisley

WHEELER

Fossil

Mitchell

Spray

SHERMAN

Grass Valley

Moro

Rufus

Wasco

GILLIAM

Arlington*

Condon

Lonerock*

CITIES in WALLOWA

COUNTY

Lostine

Joseph

* Buildable Land Inventory (BLI) and qualitative assessment of land need only due to lack of staff capacity or interest.

Maupin was added as a contracted community, funded with traditional technical assistance rather than HB 5201 funds. That brings the total to 33 cities in eight counties, 27 adoption ready.



Investment **Outcomes**

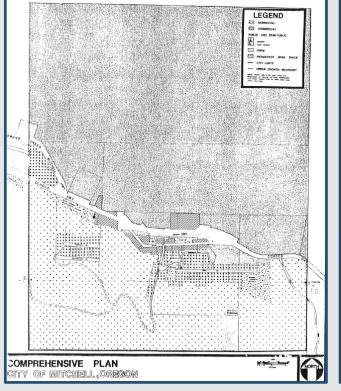
32

Buildable Lands Inventories

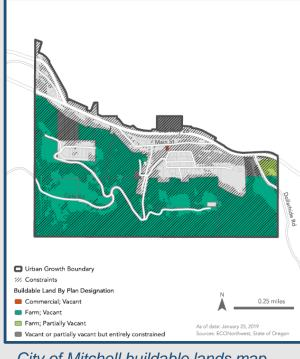
Digitized data

Nimble for future use

Provides updated factual information base



City of Mitchell old Comprehensive Plan map



Mitchell Buildable Lands Inventory

Buildable Land

City of Mitchell buildable lands map



Students from Mitchell School help clear the roadway on Saturday, April 20, 2019. (Photo courtesy of Patrick Farrell)



Investment Outcomes

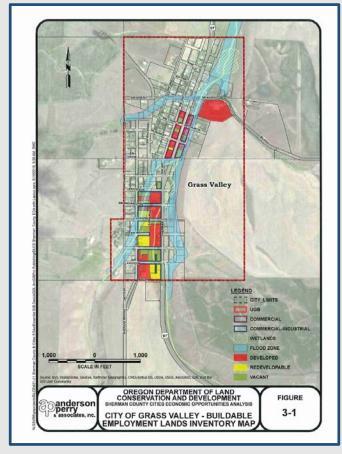
27

Economic Opportunity Analyses

Addresses infrastructure deficiency

20-year land supply; can serve as information base for UGB





City of Grass Valley buildable lands map

1000s

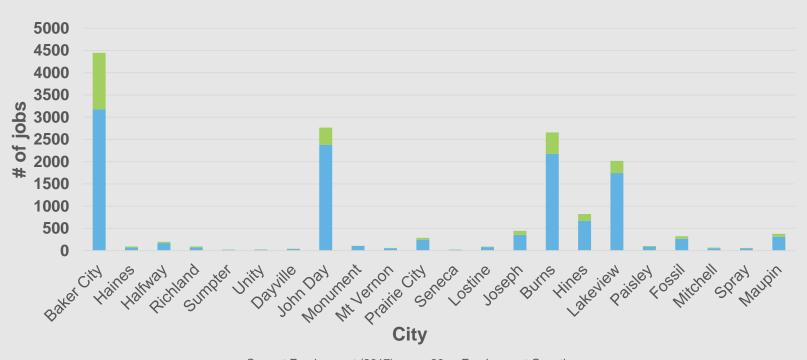
Volunteer hours, dozens of community conversations



Key Findings

Assumes Adequate Land Supply and Infrastructure

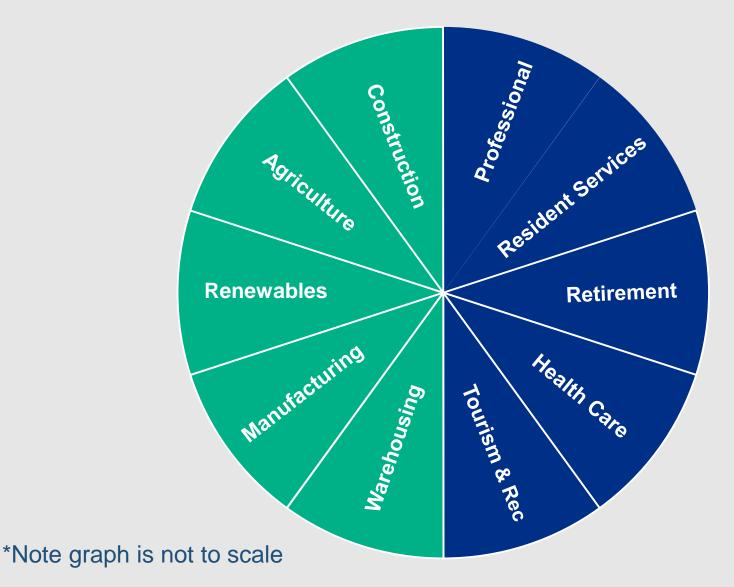
- EOA reports project the employment base of the participating cities to grow by 3,755 jobs across all industries in the next 20 years. This graphic shows growth in the larger cities.
- Land supply not the overriding constraint.





Target Industries


High Local Variability



Lessons Learned

Good first step

- Seven (7) counties now have baseline data for their cities
- 32 digitized inventories
 of buildable land
- Communities want more
 - Deeper dive
 - Customized economic development strategies
 - More capacity





Next Steps

- Undertake targeted work to implement strategies with other agencies and local partners such as:
 - Main Street program / investments
 - Re-zoning
 - Marketing
- Pursue additional infrastructure + modernization projects
- Help communities adopt EOAs
- Increase boots on the ground capacity





DLCD

Department of Land Conservation & Development

January 15, 2020

Palmer Mason, Senior Policy Advisor Kirstin Greene, Deputy Director Jon Jinings, Rural Specialist

Thank You!