Agenda Item No.: B

Work Plan: State Forests Work Plan

Topic: Status of Portions of Sun Pass and Yainax Butte as Common

School Forest Land

Presentation Title: Decertification Actions by ODF on Klamath-Lake area CSFL

Date of Presentation: November 16, 2022

Contact Information: Mike Wilson, Chief - State Forests Division

503-945-7351; Michael.Wilson@odf.oregon.gov

#### **SUMMARY**

The Board of Forestry is requested to make findings to decertify 4,907 acres of forestlands within the Klamath-Lake District as Common School Forest Lands, effective July 1, 2023, in order to complete the statutory requirements to return these lands to their original status and ensure all applicable procedures are addressed pursuant to ORS 530.470(2). The State Land Board voted to decertify these acres at its August 9, 2022 meeting.

#### **CONTEXT**

Lands owned by the State of Oregon and under the jurisdiction of the Department of State Lands (DSL) that are "primarily suited for the growing of timber and other forest products" are required to be designated and set apart as "Common School Forest Lands" (CSFL) by the Department of State Lands and the State Board of Forestry, and such lands are withdrawn from sale (ORS 530.460).

The process by which such lands are designated is through the adoption of separate board resolutions of the State Land Board and the Board of Forestry, describing the lands to be set aside as CSFL (ORS 530.480). A copy of each board resolution, certified by the Director of DSL and the State Forester, respectively, together with a description of the lands involved, are to be filed with the Secretary of State.

Periodically as necessary, DSL and the Board of Forestry are to designate and set aside CSFL "as rapidly as forestry data and information are obtained ... of the lands eligible for dedication under ORS 530.450 to ORS 530.520" (ORS 530.470(1)).

After such designations, the State Forester, under supervision of the Board, is authorized to manage the CSFL lands (ORS 530.490).

These designated lands "may, at any time, be returned to their original status by similar actions of said agencies, if said lands are to be used for higher and better use for the general public, including the sale of said lands where lawful" (ORS 530.470(2); emphasis added). This has consistently been done by separate complementary resolutions of the State Land Board and the Board of Forestry (ORS 530.480).

### **BACKGROUND AND ANALYSIS**

Approximately 21 percent of DSL's certified forestlands are in ODF's Klamath-Lake District. There are two large blocks of certified forestland in Klamath-Lake District, one in Sun Pass (3,663 acres) and another in the Yainax Butte area (3,164 acres), totaling 6,827 acres (See maps and table in Attachment 1, DSL Staff Report to the State Land Board, Appendices A through E).

DSL projected that the State Common School Fund would realize a cost savings of up to \$200,000 annually (Attachment 1).

DSL proposed, and the State Land Board approved on August 9, 2022, initially decertifying 4,907 of these acres effective July 1, 2023. The remaining 1,920 acres of the Sun Pass tract are planned to be submitted to the respective Boards to be decertified at a later date after upcoming timber sales are completed.

The Division concurs with the DSL Staff Report to the State Land Board (Attachment 1) and the maps contained therein, and recommends the Board of Forestry here adopt the proposed decertification Resolution and Order.

#### RECOMMENDATION

The Department recommends that the Board approve the decertification of 4,907 acres designated Common School Forest Lands in Klamath-Lake District as identified on the DSL Staff Report to the State Land Board, Attachment 1 Appendix E, pursuant to the proposed Resolution and Order, Attachment 2.

#### **NEXT STEPS**

Upon decertification, no further action is required of the Board. The State Forester, as Secretary of the Board, is required to send a certified copy of the Resolution and Order to the Director of the Department of State Lands and the Secretary of State pursuant to ORS 530.480.

#### **ATTACHMENTS**

- 1. DSL Staff Report to the State Land Board (August 9, 2022)
- 2. Resolution and Order of Board Reclassifying Common School Forest Lands
- 3. Certification by State Forester Regarding Resolution and Order of Board of Forestry on Decertification



## **Department of State Lands**

775 Summer Street NE, Suite 100 Salem, OR 97301-1279 (503) 986-5200 FAX (503) 378-4844 www.oregon.gov/dsl

#### **State Land Board**

State Land Board

Regular Meeting August 9, 2022 Agenda Item 6 Kate Brown Governor

Shemia Fagan Secretary of State

> Tobias Read State Treasurer

## **SUBJECT**

Request to decertify 4,907 acres of Common School Forest Lands within the Klamath District.

## **ISSUE**

Whether the State Land Board should approve the decertification of 4,907 acres of forestlands within the Klamath District for the purposes of cost savings to the Common School Fund.

## <u>AUTHORITY</u>

- Oregon Constitution, Article VIII, Sections 2 and 5; pertaining to the Common School Fund and land management responsibilities of the State Land Board.
- ORS 273.141; relating to the nature of services provided by other agencies
- ORS 273.171; relating to the duties and authority of the Director
- ORS 273.523; relating to the sale of forest products
- ORS 530.460; relating to the designation of Common School Forest Lands
- ORS 530.470; relating to the determination of the designation of Common School Forest Lands
- ORS 530.480; relating to the filing of resolutions made by the boards
- Real Estate Asset Management Plan (REAMP) adopted by the Land Board; February 2012.

### **SUMMARY**

For several decades, the Oregon Department of Forestry has managed and sustainably harvested Department of State Lands certified forestlands on behalf of DSL. Approximately 33,005 acres of DSL lands are currently classified as certified forestlands, meaning they are primarily suited for growing timber and other forest

products. Timber harvests and other sales of forest products generate revenue for the Common School Fund.

Annual revenue generated by certified forestlands is dependent upon the costs of management and quantity and value of harvested forest products. Certified forestlands cost approximately \$40 per acre annually to manage. The financial performance of certified forestlands is impacted by parcels that are not capable of producing reliable long-term timber revenue, but still contribute to annual management costs.

Decertification of certified forestland parcels is one option DSL considers when costs of management exceed long-term revenues. If forestlands are decertified, DSL takes over land management, reducing overall costs of the forests, as overhead associated with ODF's management of certified forestlands is no longer necessary.

### **Klamath District Forestlands**

Approximately 21 precent of DSL's certified forestlands are in ODF's Klamath district. There are two large blocks of certified forestland in the Klamath district, known as Sun Pass (3,663 acres) and Yainax Butte (3,164 acres) (See maps in Appendices A through D). Although the Klamath district has produced an average of 903 thousand board feet (MBF) of timber volume annually between 2010 and 2020, it has the lowest return per MBF compared to other districts.

ODF has been managing these forestlands effectively; however, over the last 5 years (FY 2017 – FY 2021) the Klamath District has produced less than \$60,000 in annual revenue, while costing nearly \$200,000 annually to manage. These costs include direct (variable) expenses for on-the-ground management and indirect (fixed) expenses such as service and supply, personnel services, and administrative prorate, as identified by ODF. The budgeted 2022 fiscal year costs for management of DSL's certified forestland in the Klamath District is \$228,891, or \$33.52 per acre.

Revenues for these forestlands have been low due to poor timber markets, low-value species mix, and low volume per acre harvests. In addition to low productivity, these forestlands also have few near-term harvest opportunities.

It is projected that decertifying these 6,827 acres of forestlands would save the Common School Fund up to \$200,000 in costs annually, while having little effect on revenue.

<sup>&</sup>lt;sup>1</sup> Direct expenses are variable costs including Personnel Services and Service and Supply for on-the-ground management work.

<sup>&</sup>lt;sup>2</sup> Indirect expenses are fixed costs including Personnel Services, Service and Supply for District management and office/administrative staff, Salem staff and Administration Prorate.

## **Future Management of Klamath District Forestlands**

If decertified, DSL would take over management of these parcels. Since hiring a forester in 2019, DSL has established internal capacity to manage the Klamath forestlands. These lands would fit into a larger portfolio of noncertified forestlands east of the Cascade Range managed by the Department. Much of the future maintenance needs will be for forest health improvement and fuels reduction thinning. These management needs are expected to occur once a decade and costs associated with these treatments will be minimal.

The single fixed expense that would remain for the Department upon transfer of management of the Klamath forestland parcels is annual fire protection for wildfire response provided by the Klamath-Lake ODF Fire Protection District, as required by law. The current rate for ODF fire protection in this district is \$3.86 per acre totaling \$25,155 annually. This rate is subject to change based on ODF fire protection district costs. If fires occur on DSL lands, under the agreement with ODF there will be no further costs billed to the Department after these annual fees have been paid.

The long-term management goal for the parcels would be to reduce fuels and improve forest health. Additionally, the Department would seek to continue to generate income from authorizations, including grazing leases managed jointly by DSL Forestry and Rangelands programs. Currently, the Yainax Butte Tract is under a grazing lease and earning approximately \$3,000 annually.

Revenue generated from most future forestry projects would cover harvesting and DSL personnel costs. Anticipated management costs would be absorbed into the forester's personnel costs, with harvest income projected to cover all non-fixed expenditures. Long-term capital investment needs for the Klamath forestlands are projected to be minimal.

#### Decertification

The proposed transfer of management of the Klamath parcels would take place in two separate decertification processes. The first decertification, which would be effective July 1, 2023, would total 4,907 acres (Appendix E), would include all of Yainax Butte and some sections of the Sun Pass tract. A portion of the Sun Pass tract is scheduled for an upcoming harvest in 2022 and 2023. The remaining 1,920 acres of the Sun Pass tract would be decertified at a later date, leaving them under ODF management until the upcoming timber sales are completed (Appendix B). DSL staff will work with ODF to ensure legal access is acquired for decertified properties.

The process for decertification of Common School Forest Lands requires approval of the State Land Board and Oregon Board of Forestry. This recommendation for the first decertification process is being submitted to the State Land Board prior to being submitted to the Board of Forestry.

## **RECOMMENDATION**

The Department recommends that the State Land Board approve the decertification of 4,907 acres of Common School Forest Lands within the Oregon Department of Forestry's Klamath District, as described in Appendix E, to be effective July 1, 2023. This decertification will include 3,164 acres of the Yainax Butte tract, and 1,743 acres of the Sun Pass tract.

## **APPENDICES**

Appendix A – Map of Klamath District parcels

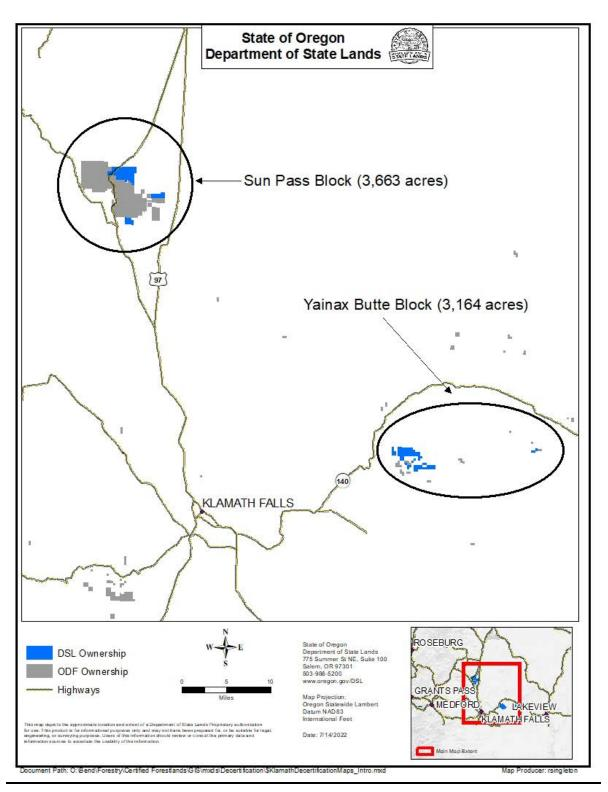
Appendix B – Map of Sun Pass parcels

Appendix C – Map of Yainax Butte main parcels for decertification

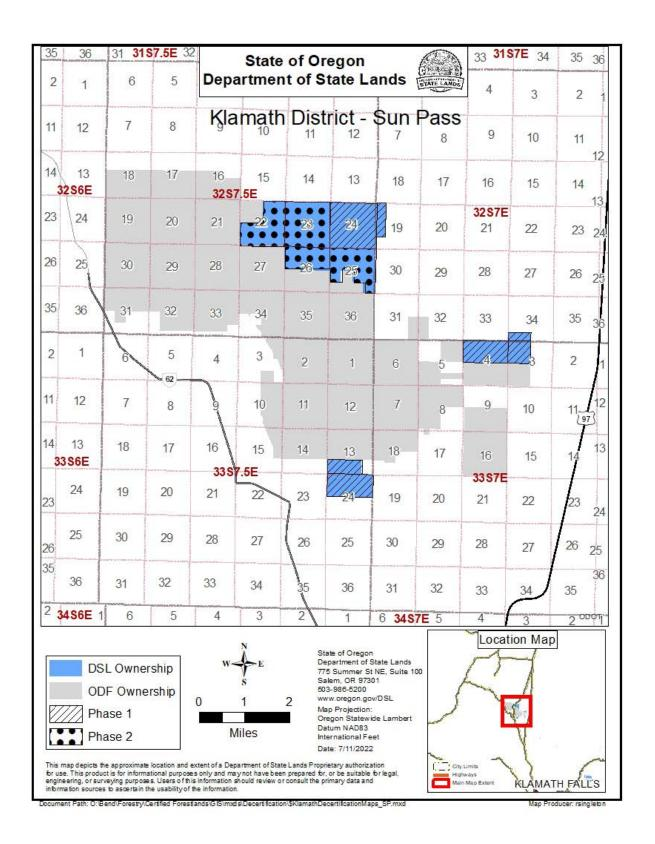
Appendix D – Map of Yainax Butte east parcels for decertification

Appendix E – Table of parcels for first decertification

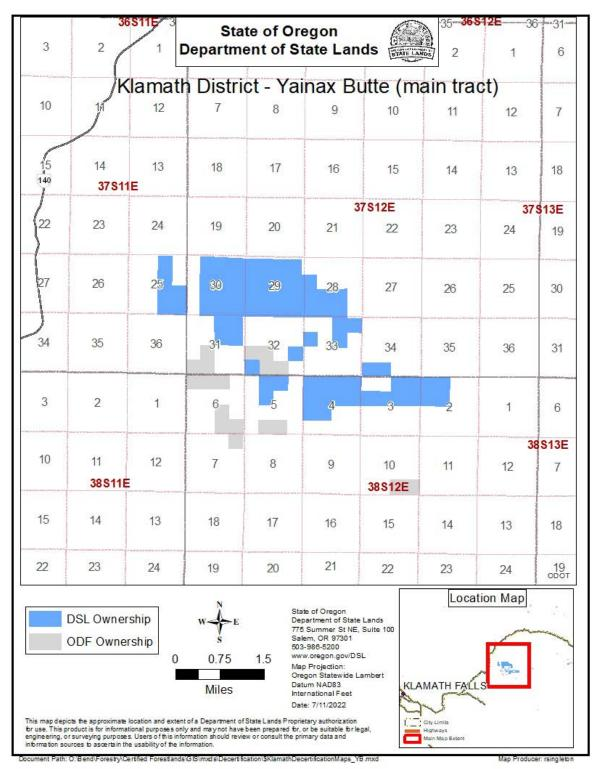
APPENDIX A Map of Klamath District parcels for decertification showing in blue.



APPENDIX B Map of Sun Pass parcels depicting decertification 1 and 2.

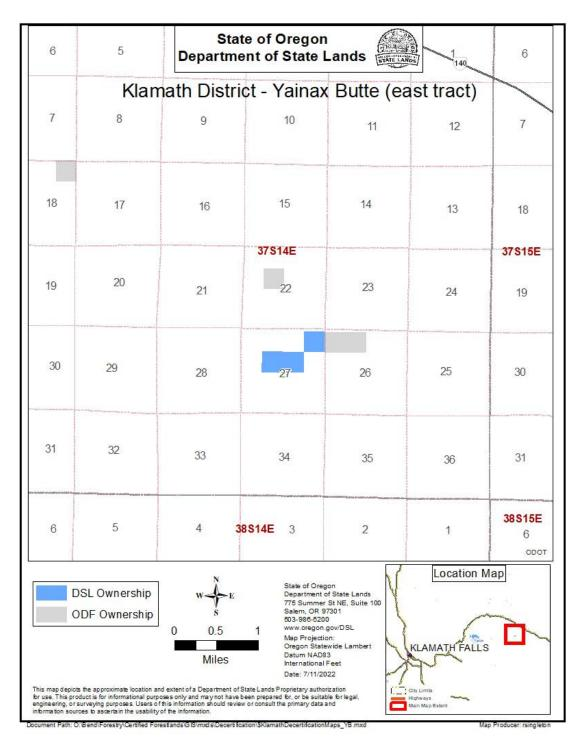


APPENDIX C
Map of Yainax Butte main tract decertification parcels.



APPENDIX D

Map of Yainax Butte east decertification parcels.



APPENDIX E

Parcels for first decertification, effective July 1, 2023.

| DSL Parcel | Tax  | TS   | Rang  | Sectio   | Legal Description            | Acres*  | Tract     |
|------------|------|------|-------|----------|------------------------------|---------|-----------|
| 267        | 0210 | 33   | 07.5E | 24       | N2                           | 320     | Sun       |
| 268        | 0210 | 33   | 07.5E | 13       | LOTS 5, 6, 7                 | 143.66  | Sun       |
| 1194       | 0050 | 32   | 07.5E | 24       | ALL                          | 640     | Sun       |
| 1195       | 0090 | 32   | 07E   | 19       | LOTS 7, 8, 13                | 100.22  | Sun       |
| 2215       | 0040 | 32   | 07E   | 34       | FR S2SW4                     | 60      | Sun       |
| 2220       | 0110 | 33   | 07E   | 4        | N2                           | 319.2   | Sun       |
| 2221       | 0110 | 33   | 07E   | 3        | NW4                          | 160     | Sun       |
| 1641       | 0090 | 37   | 11E   | 25       | SE4                          | 160     | Yainax    |
| 1642       | 0170 | 37   | 12E   | 30       | NE4SW4, W2SE4, SE4SE4        | 123.87  | Yainax    |
| 1642       | 0170 | 37   | 12E   | 30       | NE4SW4, W2SE4, SE4SE4        | 36.13   | Yainax    |
| 1644       | 0170 | 37   | 12E   | 30       | NE4SE4                       | 40      | Yainax    |
| 1646       | 0170 | 37   | 12E   | 29       | W2SW4, NE4SW4                | 120     | Yainax    |
| 1647       | 0170 | 37   | 12E   | 29       | NW4SE4                       | 40      | Yainax    |
| 1870       | 0170 | 37   | 12E   | 30       | SW4SW4                       | 40      | Yainax    |
| 1871       | 0170 | 37   | 12E   | 29       | SE4SW4                       | 40      | Yainax    |
| 1877       | 0170 | 37   | 12E   | 29       | S2SE4, NE4SE4                | 79.05   | Yainax    |
| 1877       | 0170 | 37   | 12E   | 29       | S2SE4, NE4SE4                | 40.95   | Yainax    |
| 2133       | 0410 | 37   | 14E   | 27       | NE4NE4                       | 40      | Yainax    |
| 2134       | 0170 | 37   | 12E   | 30       | SE4NW4                       | 40      | Yainax    |
| 2135       | 0170 | 37   | 12E   | 28       | SW4NW4                       | 40      | Yainax    |
| 2136       | 0410 | 37   | 14E   | 27       | SW4NE4, SE4NW4               | 80      | Yainax    |
| 2137       | 0170 | 37   | 12E   | 28       | SW4, NW4SE4                  | 117.3   | Yainax    |
| 2137       | 0170 | 37   | 12E   | 28       | SW4, NW4SE4                  | 82.7    | Yainax    |
| 2396       | 0250 | 37   | 12E   | 33       | SW4NW4                       | 40      | Yainax    |
| 2397       | 0250 | 37   | 12E   | 32       | NE4SE4                       | 40      | Yainax    |
| 2400       | 0240 | 37   | 12E   | 32       | LOT 4                        | 39.23   | Yainax    |
| 2576       | 0170 | 37   | 12E   | 31       | NE4                          | 160     | Yainax    |
| 2578       | 0170 | 37   | 12E   | 33       | N2NE4, SW4NE4                | 120     | Yainax    |
| 2612       | 0260 | 37   | 12E   | 34       | LOTS 3, 4                    | 77.08   | Yainax    |
| 2618       | 0020 | 38   | 12E   | 5        | LOTS 2, 3, SE4NW4            | 123.44  | Yainax    |
| 2710       | 0090 | 37   | 11E   | 25       | W2NE4                        | 80      | Yainax    |
| 2711       | 0170 | 37   | 12E   | 30       | NE4NW4, W2NE4, SE4NE4        | 42.71   | Yainax    |
| 2711       | 0170 | 37   | 12E   | 30       | NE4NW4, W2NE4, SE4NE4        | 117.29  | Yainax    |
| 2712       | 0170 | 37   | 12E   | 30       | NE4NE4                       | 40      | Yainax    |
| 2713       | 0170 | 37   | 12E   | 29       | N2                           | 82.29   | Yainax    |
| 2713       | 0170 | 37   | 12E   | 29       | N2                           | 237.71  | Yainax    |
| 2718       | 0170 | 37   | 12E   | 28       | SW4SE4                       | 40      | Yainax    |
| 2725       | 0030 | 38   | 12E   | 4        | LOTS 1, 2, 3, 4, S2N2, N2SW4 | 404.21  | Yainax    |
| 2732       | 0030 | 38   | 12E   | 3        | LOTS 1, 2                    | 80.32   | Yainax    |
| 2733       | 0030 | 38   | 12E   | 2        | LOTS 3, 4, S2NW4             | 159.6   | Yainax    |
| 2735       | 0030 | 38   | 12E   | 3        | S2NW4                        | 80      | Yainax    |
| 2736       | 0030 | 38   | 12E   | 3        | S2NV4<br>S2NE4               | 80      | Yainax    |
| TOTAL      | 0000 | 1 30 | IZL   | <u> </u> | OZINL4                       | 4906.96 | i aii iax |

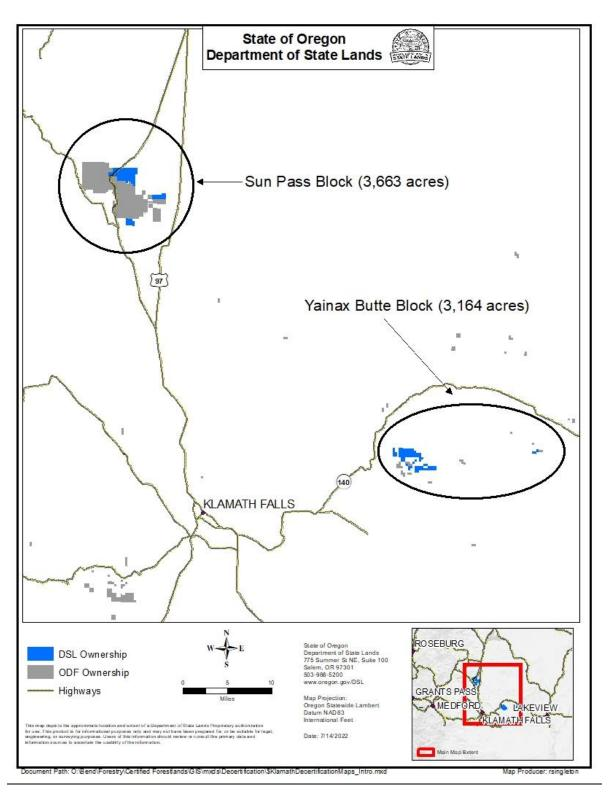
<sup>\*</sup>Acres are compiled from Oregon Department of Forestry's 2017 Managed Common School Forestlands report.

# **BEFORE THE OREGON BOARD OF FORESTRY**

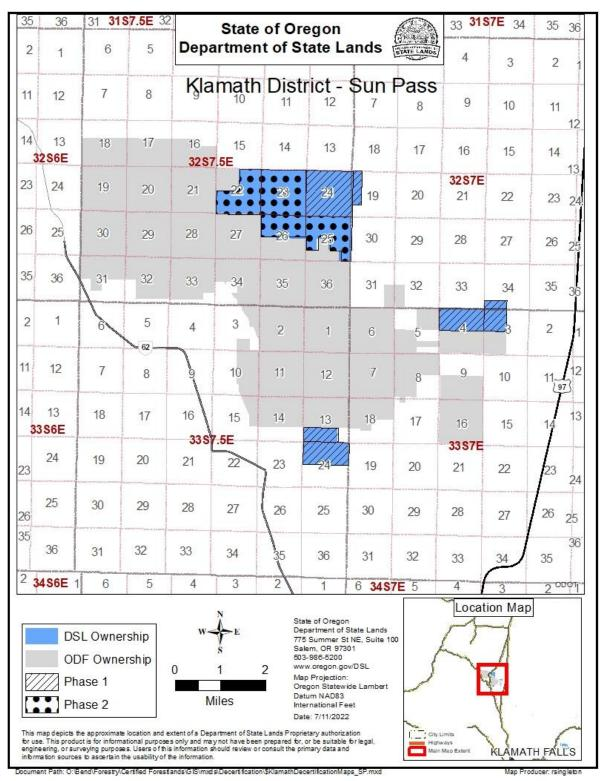
| In the Matter of the Decertification of 4,907 acres in Klamath-Lake District as Common School Forest Lands  | )<br>)<br>)                                     | ORDER RECLASSIFYING COMMON SCHOOL FOREST LANDS   |  |  |  |  |  |
|---|---|--|--|--|--|--|--|
| WHEREAS, ORS 530.460, 530.470 and decertifying Common School Forest Lands, white forest products; and   |   | 0 provide a process for identifying, certifying and rimarily suited for growing timber and other                                   |  |  |  |  |  |
| WHEREAS, by separate resolution each lands;   | ı board i                                       | s required to so designate and set aside such  |  |  |  |  |  |
| WHEREAS, ORS 530.470(2) states that any lands so designated and set aside may, at any time, be returned to their original status by similar actions of said agencies, if said lands are to be used for higher and better use for the general public, including the sale of said lands where lawful; |   |  |  |  |  |  |  |
| WHEREAS, on August 9, 2022, the Staless, of Common School Forest Lands in Oregor effective July 1, 2023;  |   | Board voted to decertify 4,907 acres, more or ment of Forestry's Klamath-Lake District, to be                                      |  |  |  |  |  |
|   | adopt a c                                       | tutory actions have been completed by both concurring resolution and order decertifying these prest Lands, effective July 1, 2023. |  |  |  |  |  |
| that the 4,907 acres of forestland parcels identificate Land Board of August 9, 2022 (DSL Staff be decertified by the State Land Board on August decertified by this Board pursuant to ORS 530.4  | ted in the<br>Report)<br>st 9, 202<br>470(2) ar | , Appendices A through E, previously ordered to  |  |  |  |  |  |
| The State Forester, as Secretary of this band Order to the Director of the Department of S  |   | hereby directed to send a copy of this Resolution and and the Secretary of State.  |  |  |  |  |  |
| Adopted by the Board of Forestry at its   | meeting   | on   |  |  |  |  |  |
| State Board of Forestry   |   |  |  |  |  |  |  |
| Cal Mukumoto, Secretary   |   | Date   |  |  |  |  |  |

APPENDIX A

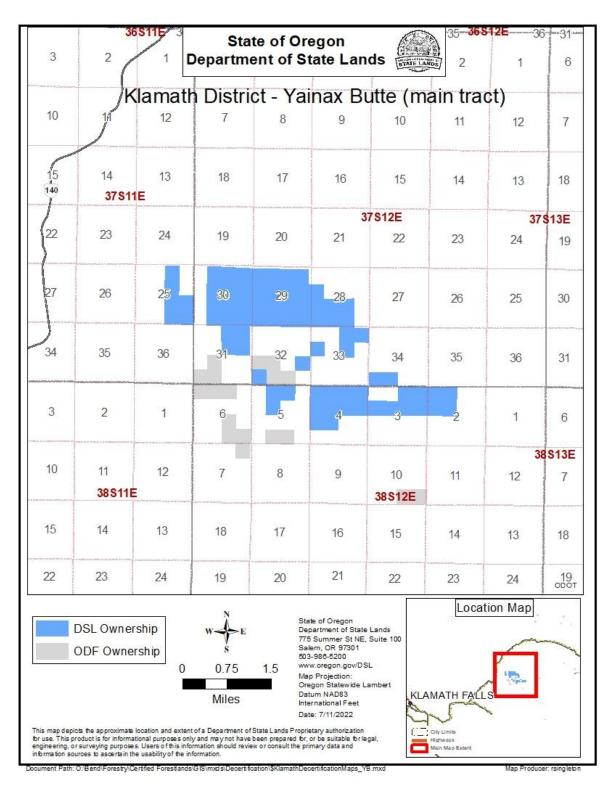
Map of Klamath District parcels for decertification showing in blue.



APPENDIX B Map of Sun Pass parcels depicting decertification 1 and 2.



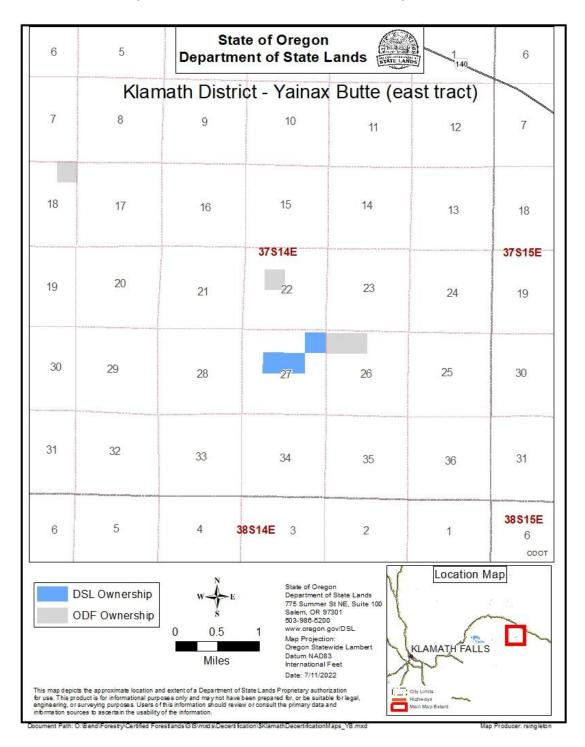
APPENDIX C
Map of Yainax Butte main tract decertification parcels.



AGENDA ITEM B Attachment 2 Page 4 of 6

APPENDIX D

Map of Yainax Butte east decertification parcels.



APPENDIX E Parcels for first decertification, effective July 1, 2023.

|   | Parcels for first decertification, effective July 1, 2023. |    |       |        |                              |        |        |  |
|---|--|----|-------|--------|------------------------------|--------|--------|--|
| DSL Parcel  | Tax  | TS | Rang  | Sectio | Legal Description Acres* Tra |        | Tract  |  |
| 267   | 0210   | 33 | 07.5E | 24     | N2                           | 320    | Sun    |  |
| 268   | 0210   | 33 | 07.5E | 13     | LOTS 5, 6, 7                 | 143.66 | Sun    |  |
| 1194  | 0050   | 32 | 07.5E | 24     | ALL                          | 640    | Sun    |  |
| 1195  | 0090   | 32 | 07E   | 19     | LOTS 7, 8, 13                | 100.22 | Sun    |  |
| 2215  | 0040   | 32 | 07E   | 34     | FR S2SW4                     | 60     | Sun    |  |
| 2220  | 0110   | 33 | 07E   | 4      | N2                           | 319.2  | Sun    |  |
| 2221  | 0110   | 33 | 07E   | 3      | NW4                          | 160    | Sun    |  |
| 1641  | 0090   | 37 | 11E   | 25     | SE4                          | 160    | Yainax |  |
| 1642  | 0170   | 37 | 12E   | 30     | NE4SW4, W2SE4, SE4SE4        | 123.87 | Yainax |  |
| 1642  | 0170   | 37 | 12E   | 30     | NE4SW4, W2SE4, SE4SE4        | 36.13  | Yainax |  |
| 1644  | 0170   | 37 | 12E   | 30     | NE4SE4                       | 40     | Yainax |  |
| 1646  | 0170   | 37 | 12E   | 29     | W2SW4, NE4SW4                | 120    | Yainax |  |
| 1647  | 0170   | 37 | 12E   | 29     | NW4SE4                       | 40     | Yainax |  |
| 1870  | 0170   | 37 | 12E   | 30     | SW4SW4                       | 40     | Yainax |  |
| 1871  | 0170   | 37 | 12E   | 29     | SE4SW4                       | 40     | Yainax |  |
| 1877  | 0170   | 37 | 12E   | 29     | S2SE4, NE4SE4                | 79.05  | Yainax |  |
| 1877  | 0170   | 37 | 12E   | 29     | S2SE4, NE4SE4                | 40.95  | Yainax |  |
| 2133  | 0410   | 37 | 14E   | 27     | NE4NE4                       | 40     | Yainax |  |
| 2134  | 0170   | 37 | 12E   | 30     | SE4NW4                       | 40     | Yainax |  |
| 2135  | 0170   | 37 | 12E   | 28     | SW4NW4                       | 40     | Yainax |  |
| 2136  | 0410   | 37 | 14E   | 27     | SW4NE4, SE4NW4               | 80     | Yainax |  |
| 2137  | 0170   | 37 | 12E   | 28     | SW4, NW4SE4                  | 117.3  | Yainax |  |
| 2137  | 0170   | 37 | 12E   | 28     | SW4, NW4SE4                  | 82.7   | Yainax |  |
| 2396  | 0250   | 37 | 12E   | 33     | SW4NW4                       | 40     | Yainax |  |
| 2397  | 0250   | 37 | 12E   | 32     | NE4SE4                       | 40     | Yainax |  |
| 2400  | 0240   | 37 | 12E   | 32     | LOT 4                        | 39.23  | Yainax |  |
| 2576  | 0170   | 37 | 12E   | 31     | NE4                          | 160    | Yainax |  |
| 2578  | 0170   | 37 | 12E   | 33     | N2NE4, SW4NE4                | 120    | Yainax |  |
| 2612  | 0260   | 37 | 12E   | 34     | LOTS 3, 4                    | 77.08  | Yainax |  |
| 2618  | 0020   | 38 | 12E   | 5      | LOTS 2, 3, SE4NW4            | 123.44 | Yainax |  |
| 2710  | 0090   | 37 | 11E   | 25     | W2NE4                        | 80     | Yainax |  |
| 2711  | 0170   | 37 | 12E   | 30     | NE4NW4, W2NE4, SE4NE4        | 42.71  | Yainax |  |
| 2711  | 0170   | 37 | 12E   | 30     | NE4NW4, W2NE4, SE4NE4        | 117.29 | Yainax |  |
| 2712  | 0170   | 37 | 12E   | 30     | NE4NE4                       | 40     | Yainax |  |
| 2713  | 0170   | 37 | 12E   | 29     | N2                           | 82.29  | Yainax |  |
| 2713  | 0170   | 37 | 12E   | 29     | N2                           | 237.71 | Yainax |  |
| 2718  | 0170   | 37 | 12E   | 28     | SW4SE4                       | 40     | Yainax |  |
| 2725  | 0030   | 38 | 12E   | 4      | LOTS 1, 2, 3, 4, S2N2, N2SW4 | 404.21 | Yainax |  |
| 2732  | 0030   | 38 | 12E   | 3      | LOTS 1, 2                    | 80.32  | Yainax |  |
| 2733  | 0030   | 38 | 12E   | 2      | LOTS 3, 4, S2NW4             | 159.6  | Yainax |  |
| 2735  | 0030   | 38 | 12E   | 3      | S2NW4                        | 80     | Yainax |  |
| 2736  | 0030   | 38 | 12E   | 3      | S2NE4                        | 80     | Yainax |  |
| TOTAL 4906.96   |  |    |       |        |                              |        |        |  |
| 'Acres are compiled from Oregon Department of Forestry's 2017 Managed Common School |  |    |       |        |                              |        |        |  |

<sup>\*</sup>Acres are compiled from Oregon Department of Forestry's 2017 Managed Common School Forestlands report.

# **CERTIFICATION**

| I, Cal Mukumoto,                      | State Forester | r of the Oregon State I         | Department of Forestry and        |       |
|---------------------------------------|----------------|---------------------------------|-----------------------------------|-------|
| Secretary of the Oregon S             | tate Board of  | Forestry, do certify th         | at the attached is a true and con | rrect |
| copy of the Resolution an             | d Order of the | e Oregon State Board            | of Forestry made at its regular   |       |
| meeting held on                       |                | , which pertains to             | the decertification of certain s  | tate- |
| owned forest lands under              | provisions of  | ORS 530.470.                    |                                   |       |
|                                       |                |                                 |                                   |       |
|                                       |                |                                 |                                   |       |
|                                       |                | Cal Mukumoto,                   | Secretary                         |       |
| STATE OF OREGON                       | )              |                                 |                                   |       |
| County of Marion                      | ) 33.          |                                 |                                   |       |
| Signed and sworn to befo<br>Mukumoto. | re me this     | day of                          | , 20 by Cal                       |       |
|                                       |                |                                 |                                   |       |
|                                       |                | Notary Public for My Commission | or Oregon                         |       |