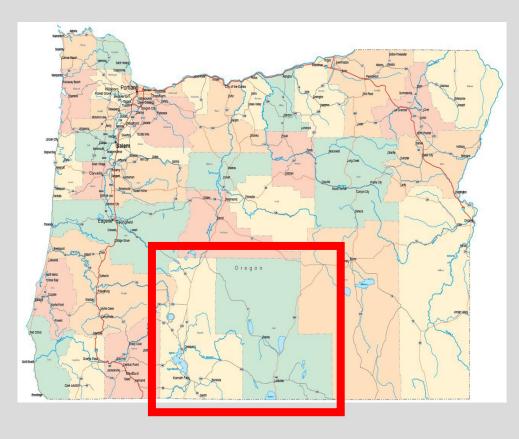
A Model for Shared Stewardship &

Landscape-Scale Cross-Boundary Restoration

Leigh Ann Vradenburg, Klamath Watershed Partnership Amy Markus, Fremont-Winema National Forest

Mission: To facilitate restoration projects on public and private forestland in Klamath and Lake Counties through education, outreach, and diverse partnerships.

- 501 (c)(3) non-profit
- Very simple bylaws
- No paid staff
- Shared facilitation & administration
- Operate through subcommittees
- Monthly meetings with all partners
- All key partners are involved
- Focus getting acres treated!



Shared Stewardship MOUs

State Level (2019)

Local Level (2020)









MEMORANDUM OF UNDERSTANDING On SHARED STEWARDSHIP

Between the

STATE OF OREGON OREGON DEPARTMENT OF FORESTRY

And the

U.S. DEPARTMENT OF AGRICULTURE USDA FOREST SERVICE, PACIFIC NORTHWEST REGION

This MEMORANDUM OF UNDERSTANDING (MOU) is hereby made and entered into by and between the State of Oregon through its Department of Forestry, hereinafter referred to as the "State," and the U.S. Department of Agriculture through its Forest Service, Pacific Northwest Region, hereinafter referred to as the "Forest Service."

Background:

The purpose of this MOU is to document the commitment of the State, represented by the Governor's Office and Oregon Department of Forestry, and the Forest Service to work collaboratively to create a shared stewardship approach for implementing land management activities in the state of Oregon.

The Forest Service and the State have a long history of collaboration. The Forest Service is a critical partner in Oregon's complete and coordinated fire protection system. The State and Forest Service use grant programs to cooperatively manage forest health issues across all forested lands in Oregon, provide technical and financial assistance to nonindustrial landowners, and support urban and community forest protection and management. The State and Forest Service collaborate on multiple monitoring and research projects. The State and Forest Service collaboration extends to the National Forest System with Oregon's Federal Forest Restoration Program; we jointly implement Joint Chief's Landscape Restoration Partnership projects, Landscape Scale Restoration projects, and Good Neighbor Authority (GNA) projects. Shared Stewardship is a logical evolution of this relationship.

Oregon is home to 26 forest collaborative groups that work to bring together diverse interests, find common ground, and build greater support for large-scale forest restoration projects. This local work is the foundation of what is known as the "Oregon Model." Financial support of local collaborative groups by both the State and the Forest Service is critical to achieving an increase in the pace, scale, and quality of restoration efforts. Needed restoration work spans forest types and ownership boundaries, and the current level of available funding requires prioritization.

SHARED STEWARDSHIP IN KLAMATH AND LAKE COUNTIES

MEMORANDUM OF UNDERSTANDING





















MEMORANDOM OF UNDERSTAIN

Between the

Klamath-Lake Forest Health Partnership
U.S. Forest Service Fremont-Winema National Forest

Oregon Department of Forestry (Klamath-Lake District)

Natural Resources Conservation Service (Klamath/Lake Counties)

Oregon State University Extension (Klamath/Lake Counties)

Lake County Umbrella Watershed Council

Klamath Watershed Partnership

Lake County Resources Initiative

Klamath County

Lake County

The Nature Conservancy (Sycan Marsh Preserve)

Bureau of Land Management (Lakeview District)

Forest Stewards Guild

Oregon Department of Fish & Wildlife (Klamath/Lake Counties)

Lakeview Soil and Water Conservation District

Klamath Soil and Water Conservation District

Lake County Cooperative Weed Management Area

Oregon Prescribed Fire Council

Collins Pine Companies

Green Diamond Resource Company

Red Rock Biofuels Holdings, Inc.

Ouicksilver Contracting Company



Shared Stewardship in Klamath and Lake Counties

Memorandum of Understanding











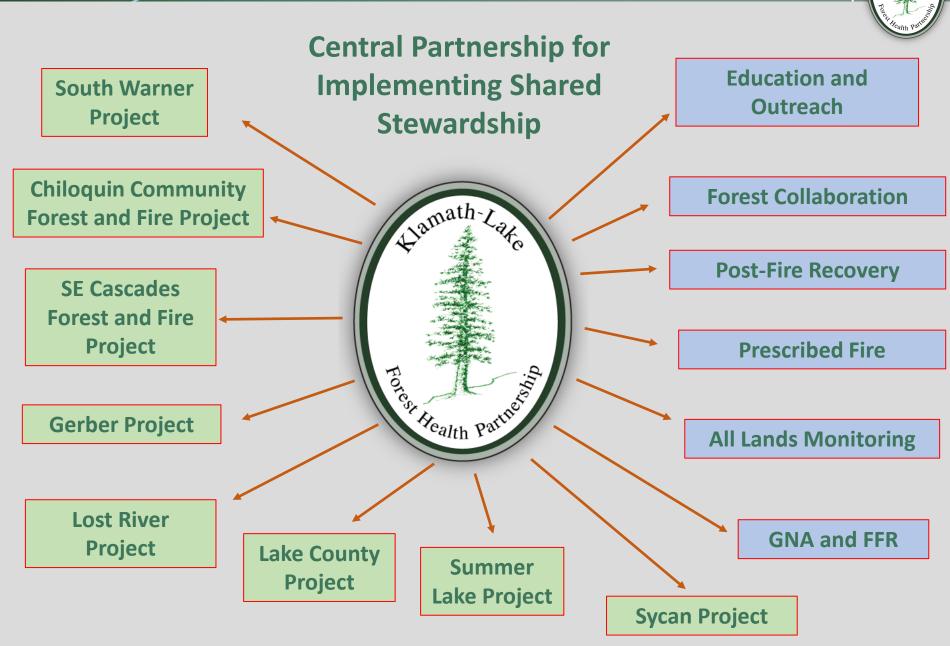




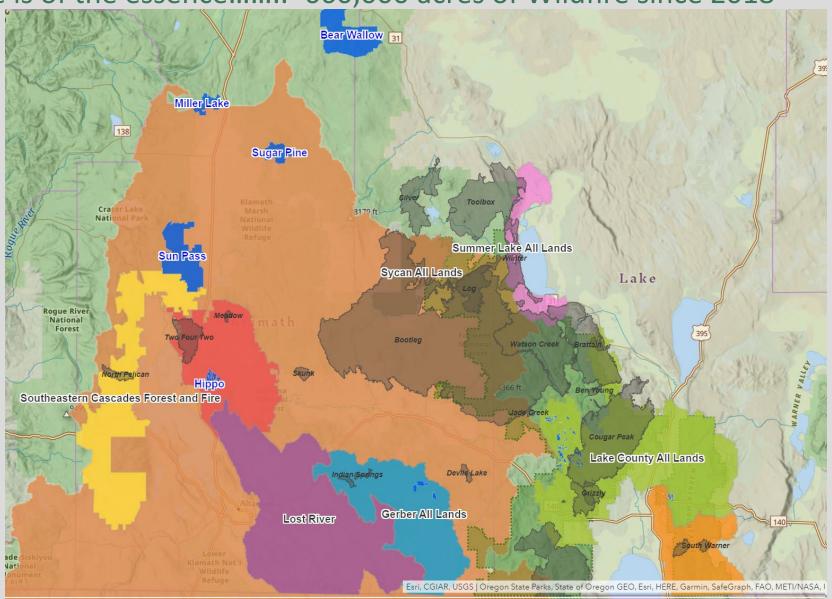




0



Time is of the essence......~660,000 acres of Wildfire since 2018





Planning and Implementing Cross-boundary, Landscape-scale Restoration and Wildfire Risk Reduction Projects

A Guide to Achieving the Goals of the National Cohesive Wildland Fire Management Strategy

Daniel Lewell, Amy Markus, Craig Bienz, Kellie Carlson, Emily Jane Davis, Michael Douglas, David F. Forguson, Lee Fledderjohann, Kasey Johnson, Ned Livingston, Jason Pottigrow, Gone Rogers, Marci Schreder, Dan Shoun, and Leigh Ann Vradenburg











Oregon State University • University of Ideho • Washington State University
PNW 707 • October 2018

- 1. Identification of a landscape
- 2. Landowner outreach and education
- 3. Mapping and inventory
- 4. Support to private landowners
- 5. Grant writing for implementation
- 6. Agreements
- 7. Implementation
- 8. Ecological, social, and economic benefits

KLFHP Achievements:

- Forest inventory 144,000+ acres of non-industrial private land
- Competitive funding \$50,000,000+ leveraged
- Removing barriers prescribed fire on private land
- Local capacity long-term maintenance
- Key partners industrial private landowners
- Treating acres! 36,000+ acres of private land
 50,000+ acres of USFS land





KLFHP Keys to Success:

- It starts with a partnership....
- Keep it simple and local
- Roles and responsibilities
- Boots on the ground & landowner connection
- Use of every tool & agreement
- Stay focused on getting acres treated!





Challenges to Significantly Increasing Pace and Scale:

- Capacity and funding
- Lack of biomass utilization
- Laws, policy, and culture are from a different era
- Maintenance of investments
- Restoring landscapes before they burn
- Post-fire restoration





























PRIVATE LANDOWNERS









