

DRIVER AND MOTOR VEHICLE SERVICES OREGON DEPARTMENT OF TRANSPORTATION

SNO-PARK PERMITS

Do you like to play in the snow, ski, snowshoe, snowboard, or snowmobile? Oregon's Sno-Park Program helps provide parking at many winter recreation areas.

You must have a valid Sno-Park permit displayed near the lower left corner of the windshield of your vehicle if you park in a designated winter recreation parking area (Sno-Park) beginning November 1 and ending April 30. Each of these areas is posted with signs identifying it as a Sno-Park. You will find Sno-Parks in Oregon's mountain passes and at most recognized ski, snowmobile, and snow play areas.

Oregon's Sno-Park Program is funded entirely by the sale of Sno-Park permits. The program provides funds for snow removal in Sno-Parks and enforcement of the permit requirement. Any money remaining may be used for maintenance and development of Sno-Parks or carried over for use in a following year.

There are three types of permits: an annual permit which costs \$25, a 3-day permit which costs \$9, and a 1-day permit which costs \$4. Daily, 3-day, and annual permits are sold in DMV field offices and by permit sales agents at various locations like winter resorts, sporting goods stores and other retail outlets. Sales agents may charge an additional service fee for each permit they sell. Annual permits are sold online at *DMV2U.Oregon.gov*. If you buy an annual permit online, a printable interim permit will be emailed to you. You can use this interim permit for up to 14 days, until you receive the permanent annual permit in the mail.

The cost of the annual permit provides a discount to frequent Sno-Park users over the three day and daily permits. A survey of Sno-Park users indicated that most annual permits are used more than 13 times per winter.

Sno-Park permits issued by California and Idaho are honored in Oregon, and Oregon permits (except interim annual permits) are honored in those states. Parking in an Oregon Sno-Park without a permit may result in a \$30 fine.

CHAIN AND TRACTION TIRE REQUIREMENTS

When you travel in winter conditions you must carry chains or traction tires in or on your vehicle, and must use them, when required by the signs posted. Under some conditions, four-wheel and all-wheel drive vehicles may be exempt from the requirements to use chains.

"Chains" include link chains, cable chains, or any other device that attaches to the wheel, vehicle or outside of the tire that is specifically designed to increase traction on ice and snow.

"Traction Tires" are studded tires, retractable studded tires, or other tires that meet the tire industry definition as suitable for use in severe snow conditions.

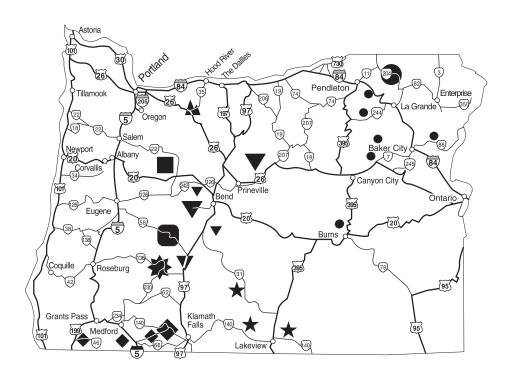
- Tires designated by the tire industry display an emblem on the tire sidewall like this:
- "Retractable Studded Tires" are tires with embedded studs that retract to at or below the wear bar of the tire and project not less than .04 inch beyond the tread surface of the tire when extended.
- "Studded Tires" are tires with studs that wear at the same rate as the tire tread and extend at least .04 inch but not more than .06 inch beyond the tread surface of the tire. Studded tires are only legal in Oregon from November 1 through March 31.

Drivers who don't follow the signs requiring chains or traction tires to be carried are subject to a Class C traffic violation. Not using chains or traction tires when signs require them could result in a specific fine traffic violation with an \$880 fine.

For more information on Oregon's chain and traction tire requirements, go to ODOT's travel web page at *www.tripcheck.com*

OREGON SNO-PARKS

Most of Oregon's Sno-Parks are on U.S. Forest Service land. Oregon Sno-Park Land Managers provided the information on activities available at or near each Sno-Park for this brochure. For questions on the activities available or to obtain trail maps please contact the appropriate land manager. A list of Sno-Park land managers is included on page 16.



A	Mt. Hood	page	4
	Santiam Pass	page	6
	Willamette Pass	page	7
*	Crater Lake / Diamond Lake	page	8
*	Southeast Oregon	page	9
, ,	Lake of the Woods / Siskiyou Summit		
V	Central Oregon	page	12
	Northeast Oregon	page	14







Downhill Skiing



Mt. Hood

A. Timberline

6 miles north of Government Camp. Mt. Hood National Forest.

B. Glacier View 🔯

1/2 mile west of Government Camp on US 26. Mt. Hood National Forest.

C. Ski Bowl West 🛂 🔝

Across from Government Camp off US 26. Mt. Hood National Forest.

D. Ski Bowl East 🛂 🗓

South of Government Camp off US 26. Mt. Hood National Forest.

E. Mirror Lake 🚮

South of Government Camp off US 26. Mt. Hood National Forest.

F. Summit & & B

Located at Government Camp on US 26. Mt. Hood National Forest.

G. Government Camp

Government Camp Loop Road. Mt. Hood National Forest.

H. Government Camp Maintenance Station

1/4 mile east of Government Camp on US 26. Mt. Hood National Forest.

I. Snow Bunny Lodge 🚨 🗓

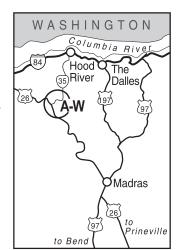
3 miles east of Government Camp on US 26. Mt. Hood National Forest.

J. Trillium Lake 🚨 🚄

3 miles east of Government Camp on US 26. Mt. Hood National Forest.

K. Barlow Pass

2 miles north of US 26 on ORE 35. Mt. Hood National Forest.









Sledding/Snow Play

L.	Boy Scout Camp 🔯
	4 miles north of US 26 on ORE 35. Mt. Hood National Forest

- M. White River West 4 miles north of US 26 on ORE 35. Mt. Hood National Forest.
- N. White River East 4 miles north of US 26 on ORE 35. Mt. Hood National Forest.
- O. Bennett Pass 5 5 6 miles north of US 26 on ORE 35. Mt. Hood National Forest.
- P. Mt. Hood Meadows 38 miles south of Hood River on ORE 35. Mt. Hood National Forest.
- Q. Hood River Meadows 37 miles south of Hood River on ORE 35. Mt. Hood National Forest.
- R. Teacup Lake 36.5 miles south of Hood River on ORE 35. Mt. Hood National Forest.
- S. Pocket Creek 33. 34.5 miles south of Hood River on ORE 35. Mt. Hood National Forest.
- T. Little John 2 3 3 miles south of Hood River on ORE 35. Mt. Hood National Forest.
- U. Cooper Spur 2 2 2 30 miles south of Hood River off ORE 35. Mt. Hood National Forest.
- V. Frog Lake 4.5 miles east of ORE 35 on US 26. Mt. Hood National Forest.
- W. Skyline Road 25 10 miles east of ORE 35 on US 26. Mt. Hood National Forest.





Dog Sledding

Downhill Skiing



Santiam Pass

A. Tombstone Summit 🚨 🚨

11 miles west of Santiam Junction on US 20. Willamette National Forest.

B. Lava Lake 🗗 🖆

4 miles west of Santiam Junction on US 20. Willamette National Forest.

C. Little Nash 🚨

1 mile west of Santiam Junction on US 20. Willamette National Forest.

D. Maxwell Butte

3.5 miles west of Santiam Junction on ORE 22. Willamette National Forest.

E. Big Springs 🗗 🖺

3 miles west of Santiam Junction on ORE 22. Willamette National Forest.

to Portland 35 The Dalles 97 (197) (197) (26) Madras A-I (26) (197) (26) Madras (26) Prineville Bend (126) (197) (26) Prineville

F. Ikenick 🟂 🚄

3.5 miles south of US 20 on ORE 126. Willamette National Forest.

G. Potato Hill

 $1\ \mathrm{mile}$ east of Santiam Junction on US 20. Willamette National Forest.

H. Ray Benson 🏂 🖾 조

5 miles east of Santiam Junction on US 20. Willamette National Forest.

I. Santiam Pass 🗗 🗓

5 miles east of Santiam Junction on US 20. Willamette National Forest.





Dog Sledding

Downhill Skiing



Willamette Pass

A. Salt Creek Falls

21 miles east of Oakridge on ORE 58. Willamette National Forest.

B. Waldo Lake Road 🚨 🖺

23 miles east of Oakridge on ORE 58. Willamette National Forest.

C. Gold Lake Road 🔯

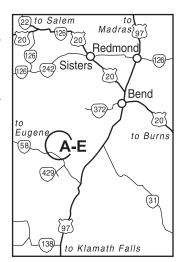
26.5 miles east of Oakridge on ORE 58. Willamette National Forest.

D. Junction 🖺 🗖

0.5 miles south of ORE 58 on ORE 429. Deschutes National Forest.

E. Crescent Lake 🖾 🖆

 $2.5~\mathrm{miles}$ south of ORE 58 on ORE 429. Deschutes National Forest.









Downhill Skiing

(138)

to Medford

(58)



∠to Bend

Klamath,

Falls

CALIFORNIA

Crater Lake / Diamond Lake

- A. Mt. Thielsen 1 mile north of ORE 230 on ORE 138. Umpqua National Forest.
- B. Cinnamon Butte On Forest Road 4793 adjacent to ORE 138, 5 miles north of ORE 230. Umpqua National Forest.
- C. North Crater Lake 3.5 miles south of ORE 230 on ORE 138. Umpqua National Forest.
- D. South Diamond At the intersection of ORE 230 and ORE 138. Umpqua National Forest.
- E. Three Lakes (West Diamond Lake) 3 miles west of ORE 138 on ORE 230. Umpqua National Forest.
- F. Claude Lewis Trailhead 12 miles west of ORE 138 on ORE 230. Rogue River-Siskiyou National Forest.
- G. Farewell Bend 1/4 mile west of ORE 230 on ORE 62. Rogue River-Siskiyou National Forest.
- H. Union Creek 2 2 2 2 miles west of ORE 230 on ORE 62. Rogue River-Siskiyou National Forest.
- I. Thousand Springs 5 5 6 miles east of ORE 230 on ORE 62. Rogue River-Siskiyou National Forest.





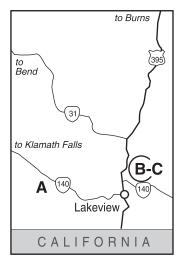






Southeast Oregon

- A. Quartz Mountain 30 miles west of Lakeview on ORE 140. Fremont-Winema National Forest.
- B. Warner Mountain Ski Area 9 miles east of Lakeview on ORE 140. Lake County.
- C. Camas 25 2 13 miles east of Lakeview on ORE 140. Fremont-Winema National Forest.





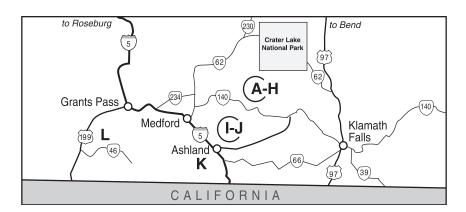








Lake of the Woods / Siskiyou Summit



A. Summer Homes 🗗 🖺

28.5 miles east of ORE 62 on ORE 140. Rogue River-Siskiyou National Forest.

B. Fish Lake 🚨 🚄

 $30.5~\mathrm{miles}$ east of ORE 62 on ORE 140. Rogue River-Siskiyou National Forest.

C. Lake of the Woods Summit

32.5 miles east of ORE 62 on ORE 140. Fremont-Winema National Forest.

D. Ichabod Spring 🚨 🖆

35.5 miles east of ORE 62 on ORE 140. Fremont-Winema National Forest.

E. Four Mile Lake Road 🗗 🖾 🔤

36 miles east of ORE 62 on ORE 140. Fremont-Winema National Forest.

F. Rainbow Bay 🗗 🖺

36.6 miles east of ORE 62 on ORE 140. Fremont-Winema National Forest.









Sledding/Snow Play

G. Great Meadows 🗗 🖾 🔤

37.5 miles east of ORE 62 on ORE 140. Fremont-Winema National Forest.

H. Dead Indian 🗗 🖾 🗖

38 miles east of ORE 62 on ORE 140. Fremont-Winema National Forest.

I. Buck Prairie 🚨 🚨

13 miles east of Ashland on Dead Indian Memorial Road Jackson County.

J. Big Elk 🖾 🚄

22 miles east of Ashland on Dead Indian Memorial Road Jackson County.

K. Mt. Ashland 🛂 🔝

7 miles west of I-5 at Siskiyou Summit. Rogue River-Siskiyou National Forest.

L. Page Mountain 🗗 🚨 🚨

10 miles east of US 199 on Happy Camp Road. Rogue River-Siskiyou National Forest.



Snowmobiling



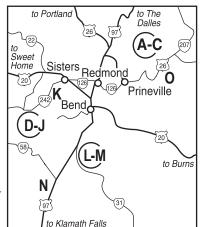
Downhill Skiing

Sledding/Snow Play

Central Oregon

- A. Sled Hill/Marks Creek 28 miles east of Prineville on US 26. Ochoco National Forest.
- B. Bandit Springs 30 miles east of Prineville on US 26. Ochoco National Forest.
- C. Ochoco Divide 30.5 miles east of Prineville on US 26. Ochoco National Forest.
- D. Virginia Meissner 2

 12 miles west of Bend on Century
 Drive. Deschutes
 National Forest.



E. Wanoga 🛂 🗷 🖪

15.5 miles west of Bend on Century Drive. Deschutes National Forest.

F. Swampy Lake 16 miles west of Bend on Cent

16 miles west of Bend on Century Drive. Deschutes National Forest.

G. Vista Butte

18 miles west of Bend on Century Drive. Deschutes National Forest.

H. Dutchman Flat 🟂 🖆 🔤

21 miles west of Bend on Century Drive. Deschutes National Forest.

I. Kapka Butte 🖺

On Sunriver Road (Forest Road 45) just south of Century Drive. Deschutes National Forest.

J. Edison Butte 🗗 🖾 🖸

 $4~\rm miles$ south of Century Drive on Sunriver Road (Forest Road 45). Deschutes National Forest.

K. Three Creek Lake Road 💆 🖆

9.5 and 10.5 miles south of Sisters on Three Creek Lake Road. Deschutes National Forest.











L. Paulina Lake 🚨 🖾

6 miles east of US 97 on Newberry Crater Road. Deschutes National Forest.

M. East Lake 🛣 🚨

10 miles east of US 97 on Newberry Crater Road. Deschutes National Forest.

N. Walt Haring 🗗 🖾 🚾

1 mile north of Chemult on US 97. Fremont-Winema National Forest.

O. Walton Lake 🚨 🖺

16 miles east of Prineville on Forest Service Road 22. Ochoco National Forest.







Downhill Skiing



Northeast Oregon

- B. Dixie Mountain 5 5 6 miles west of ORE 7 on US 26. Malheur National Forest.
- C. Starr Ridge 2 10 16 miles south of John Day on US 395. Malheur National Forest.
- D. Idlewild 15 miles north of Burns on US 395. Malheur National Forest.
- E. Four Corners 20 miles east of Ukiah on ORE 244. Umatilla National Forest.
- WASHINGTON

 to Arlington (23) (11) (20) (G-P

 (3) (23) (11) (20) (G-P

 (3) (24) (G-P

 (3) (G-P

 (4) (G-P

 (5) (G-P

 (6) (G-P

 (7) (G-P
- F. Salt Creek Summit 28 L 28 miles southeast of Joseph on Forest Road 39. Wallowa-Whitman National Forest.
- G. Tollgate On ORE 204 at Tollgate. Umatilla National Forest.
- H. Langdon Lake 1 mile east of Tollgate on ORE 204. Umatilla National Forest.
- I. Milepost 20 1 mile east of Tollgate on ORE 204. Umatilla National Forest.
- J. Morning Creek 2 2 miles east of Tollgate on ORE 204. Umatilla National Forest.
- K. Spout Springs Ski Area 3.5 miles east of Tollgate on ORE 204. Umatilla National Forest.









L. Milepost 22

On ORE 204 across from Spout Springs Ski Area. Umatilla National Forest.

M. Woodland 🗳 🜆

5.5 miles east of Tollgate on ORE 204. Umatilla National Forest.

- N. Horseshoe Prairie Road 7.5 miles east of Tollgate on ORE 204. Umatilla National Forest.
- O. Andies Prairie 25 18 8 miles east of Tollgate on ORE 204. Umatilla National Forest.
- P. Milepost 27 \(\frac{\mathbf{A}}{2} \)
 8.5 miles east of Tollgate on ORE 204. Umatilla National Forest.
- Q. Oregon Trail-Blue Mtn. Crossing 1 mile south of I-84, exit 248 on old US 30. Wallowa-Whitman National Forest.
- R. Mt. Emily 5 5 6 miles east of Meacham on Forest Service Road 31. Umatilla National Forest.
- T. Ferguson Ridge 10 miles south of Joseph on Tucker Down County Road 633. Wallowa County.
- V. Huddleston 22 miles east of Prairie City on County Road 62. Malheur National Forest.
- W. Blue Mountain Summit 31 miles east of Prairie City on Forest Road 343. Malheur National Forest.

OREGON SNO-PARK LAND MANAGERS

BAKER COUNTY

1995 Third Street Baker City, OR 97814

Phone: 541-856-3277 x10 www.bakercounty.org

JACKSON COUNTY

10 S Oakdale Medford, OR 97501

Phone: 541-774-6029 www.jacksoncountyor.org

LAKE COUNTY

513 Center Street Lakeview, OR 97630 www.lakecountyor.org

WALLOWA COUNTY

101 South River Street Enterprise, OR 97828

Phone: 541-426-4543 www.co.wallowa.or.us

DESCHUTES NATIONAL FOREST

63095 Deschutes Market Road Bend, OR 97701

Phone: 541-383-5300 www.fs.usda.gov/deschutes

FREMONT-WINEMA NATIONAL FOREST

1301 South G Street Lakeview, OR 97630

Phone: 541-947-2151

www.fs.usda.gov/fremont-winema

MALHEUR NATIONAL FOREST

431 Patterson Bridge Road John Day, OR 97845

Phone: 541-575-3000 www.fs.usda.gov/malheur

MT. HOOD NATIONAL FOREST

16400 Champion Way Sandy, OR 97055

Phone: 503-668-1700

http://www.fs.usda.gov/mthood

OCHOCO NATIONAL FOREST

3160 NE 3rd Street Prineville, OR 97754

Phone: 541-416-6500 www.fs.usda.gov/ochoco

ROGUE RIVER-SISKIYOU NATIONAL FOREST

3040 Biddle Road Medford, OR 97504

Phone: 541-618-2200

www.fs.usda.gov/rogue-siskiyou

UMATILLA NATIONAL FOREST

72510 Coyote Road Pendleton, OR 97801

Phone: 541-278-3716 www.fs.usda.gov/umatilla

UMPQUA NATIONAL FOREST

2900 NW Stewart Parkway Roseburg, OR 97471

Phone: 541-957-3200 www.fs.usda.gov/umpqua

WALLOWA-WHITMAN NATIONAL FOREST

1550 Dewey Avenue, Suite A Baker City, OR 97814

Phone: 541-523-6391

www.fs.usda.gov/wallowa-whitman

WILLAMETTE NATIONAL FOREST

3106 Pierce Parkway, Suite D Springfield OR 97477

Phone: 541-225-6300 www.fs.usda.gov/willamette

OREGON'S HIGHWAY ADVISORY TELEPHONE

24 HOUR ROAD REPORT

In Oregon dial:

511

(1-800-977-6368 if 3-digit dialing is not available from your phone service provider)



When calling from outside of Oregon dial:

1-503-588-2941

DMV Related Questions: (503) 945-5000

This information can be made available in an alternative format by contacting a local ODOT/DMV field office.

ODOT does not discriminate on the basis of disability in admission or access to our programs, services, activities, hiring, and employment practices.

To report any complaints or concerns related to discrimination, please contact our Office of Civil Rights:

Discrimination Complaint Form (Form 734-5008): https://www.oregon.gov/odot/Business/OCR/SiteAssets/Pages/ OCR_DIS_CMPLNT_FORM/734_5008_Accessible.pdf Email: ODOT.TITLEVI@odot.oregon.gov Toll Free Phone: 1-855-540-6655

