Action Requested: Informational Only Adoption Adoption/Consent Agenda

ISSUE BEFORE THE BOARD: Baker and Bend-LaPine School Districts submitted a revised supplemental plans for approval of the State Board of Education.

BACKGROUND: ORS 327.006 includes supplemental plans approved by the State Board of Education as part of "Approved Transportation Costs". Also, ORS 327.043 requires districts to provide transportation to students identified in a supplemental plan approved by the State Board of Education.

Bend-LaPine School District's original supplemental plan was approved in 1992 and updated in 2001, 2003, 2005 and 2010.

This new plan will amend the current plan and update for changes in the district since 2010, including changing attendance boundaries and new schools.

Baker School District's original supplemental plan was approved in 1992.

This new plan will amend the current plan and update for changes in the district's attendance boundaries.

POLICY QUESTIONS: Whether to approve the supplemental plan.

STAFF RECOMMENDATION: Pupil Transportation & Fingerprint Staff recommends approving the supplemental plan.

EFFECT OF YES VOTE: (if applicable) If approved, the district will be able to claim reimbursement for transporting students in the identified areas to and from school beginning with the current school year.

EFFECT OF NO VOTE: (if applicable) If the plan is not approved, then the current supplemental plan will remain in effect.

EILISS BEND ELAPINE Schools EDUCATING THRIVING CITIZENS

OFFICE OF THE SUPERINTENDENT

Education Center 520 N.W. Wall Street Bend, Oregon 97701-2699

December 8, 2015

Dr. Salam Noor, State Superintendent of Public Instruction Oregon Department of Education 255 Capitol Street NE Salem, OR 97310

RE: Supplemental Transportation Plans

Dear Dr. Noor:

Please find enclosed updated supplemental transportation plans that were approved by the Bend-La Pine Schools Board of Directors at their meeting on December 8th, 2015.

The changes to the plans include revisions based on a determination that a safe walking path does not exist to the schools from the indicated areas. If you have any questions, please contact Chief Operations and Financial Officer, Brad Henry at 541-355-1122.

Sincerely,

Shay Mikalson Superintendent

Enclosures

CC: Brad Henry, Chief Operations & Financial Officer Denice Blake, Director - Transportation

Administrative School District No. 1 Bend-La Pine Schools

Resolution 1831 Approval of Supplemental Transportation Plans

WHEREAS a hazard exists to students attending and potentially walking to the schools listed below and illustrated on the attached maps; and

WHEREAS, the State of Oregon will support transportation services for elementary students who live within one mile of an elementary school and secondary students who live within one and one half miles of a middle or high school when significant safety hazards are present; then

BE IT RESOLVED the Board of Directors of Administrative School District No. 1 (Bend-La Pine Schools) hereby approves the attached supplemental transportation plans.

ADOPTED by the Board of Directors of Administrative School District No. 1 (Bend-La Pine Schools), Deschutes County, Oregon at a regular meeting of the Board held this

SCHOOL Bend Senior High School Mountain View High School Cascade Middle School High Desert Middle School Pacific Crest Middle School Pilot Butte Middle School Sky View Middle School Bear Creek Elementary School Elk Meadow Elementary School High Lakes Elementary RE Jewell Elementary Juniper Elementary Lava Ridge Elementary Pine Ridge Elementary Ponderosa Elementary	AFFECTED STUDENTS 0 10 23 20 0 0 8 5 2 20 20 20 0 25 60 18
	05

Moved by: Pegezy Kinkade

Yes votes: _7___ No votes: _0___

Dated this 8th day of December, 2015

aujou Board Secretary

Ron Gallinat Seconded by: _

.

SUPPLEMENTAL PLAN FOR Bend Senior High SCHOOL

BEND-LAPINE SCHOOL DISTRICT NO. 1

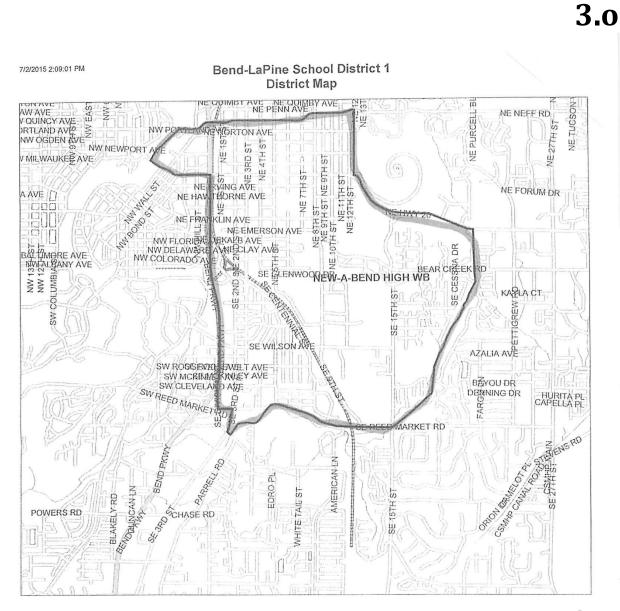
Resolution Date_____

One or one and one half mile boundaries outlined on map

HAZARDOUS CONDITIONS GENERAL AREA APPROXIMATE # OF STUDENTS

.

None at this time



Bend High School

Supplemental Plan for Mountain View HS School

Bend-La Pine School District No.1

Resolution Date_____

One or one and one half mile boundaries outlined on map

<u>Hazardous Conditions</u> Canal between Spinnaker Street & Wild Rivers Loop. No sidewalk for students to travel parallel to Purcell Blvd.

General Area Neighborhood located NW of Purcell @ Empire

Approximate number of students (

10

OB RILEY RD COLERD MARKE BUTLER MARKET RD Winted to galante HBWIBYERDMARKET ROMEP ES 78 XMH N BUTLEE MARKET RD NE AVE AKER STS FLORENCE DR CYDE LN BUV NE PURCELL N HWY 97 NE 27TH ST E ROSSOD END PROF MOUNTIAN VIEW WB EPARD RD EAGLE D **NE 27TH ST** NE JONE NE TUCSON WAY Ly I EAGLE RD ł NEFF REY RD NE N. FE RD The ard st Ne ath st EN N VW PORTLAND AVE IS HILL IS HIL NE 8TH ST NE 9TH SNE 9TH ST E 10TH ST NE 11TH ST NE 12TH ST 00 to NE HWY 20 HWY 20 NE-27 WARD RDS AMH HWY 20 ШN 0 100

Bend-LaPine School District 1 District Map

10/5/2015 3:19:44 PM

Mountail View HS Supplemental Plan for Cascade MS School

Bend-La Pine School District No.1

Resolution Date_____

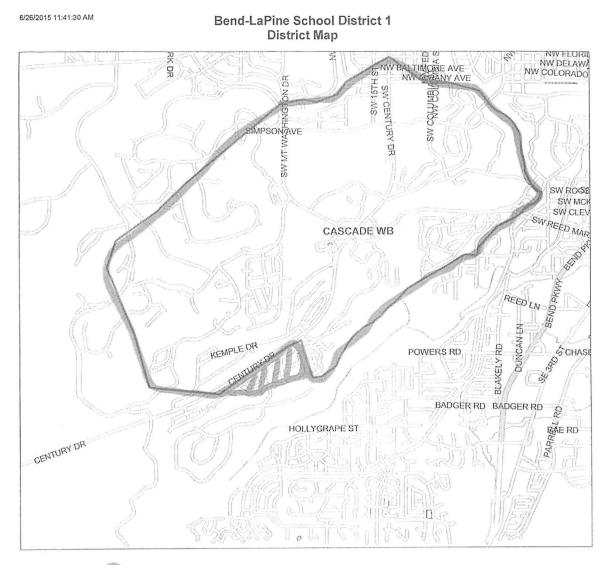
One or one and one half mile boundaries outlined on map

Hazardous Conditions Century Dr has no sidewalks. Speed posted at 45MPH.

General Area Neighborhoods between Mammoth Dr and Braeburn St south of Century Dr.

Approximate number of student

73



Cascade MS

9

Supplemental Plan for High Desert MS School

Bend-La Pine School District No.1

Resolution Date_____

One or one and one half mile boundaries outlined on map

Hazardous Conditions 27th Street has no sidewalks or shoulders. Street speed is 45MPH

Rickard Rd and Knott Rd have no shoulders or Sidewalks. Street posted at 45MPH.

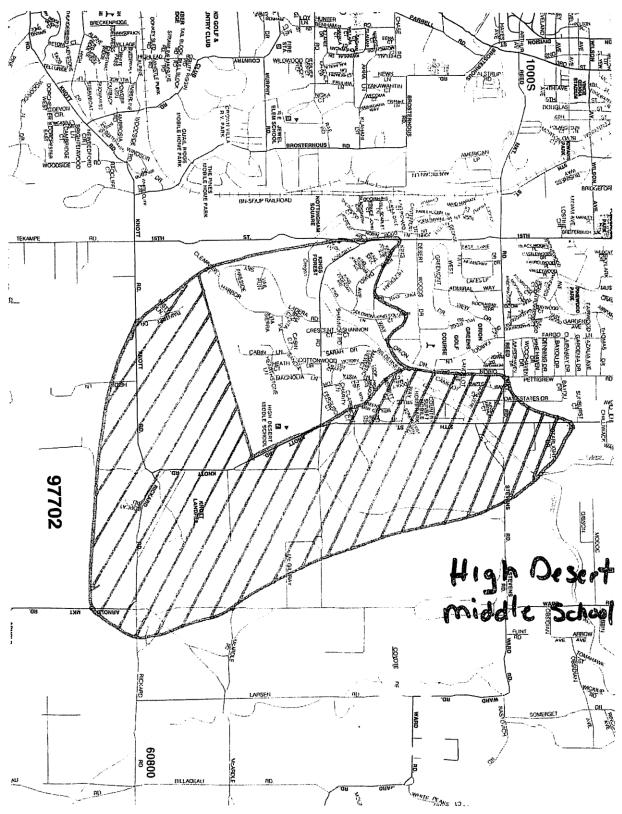
Stevens Rd has no sidewalk nor shoulder. Street posted @ 35MPH.

General Area Vicinities all around High Desert MS

Approximate number of students







Supplemental Plan for Pacific Crest Middle School

Bend-La Pine School District No.1

Resolution Date_____

.

One or one and one half mile boundaries outlined on map

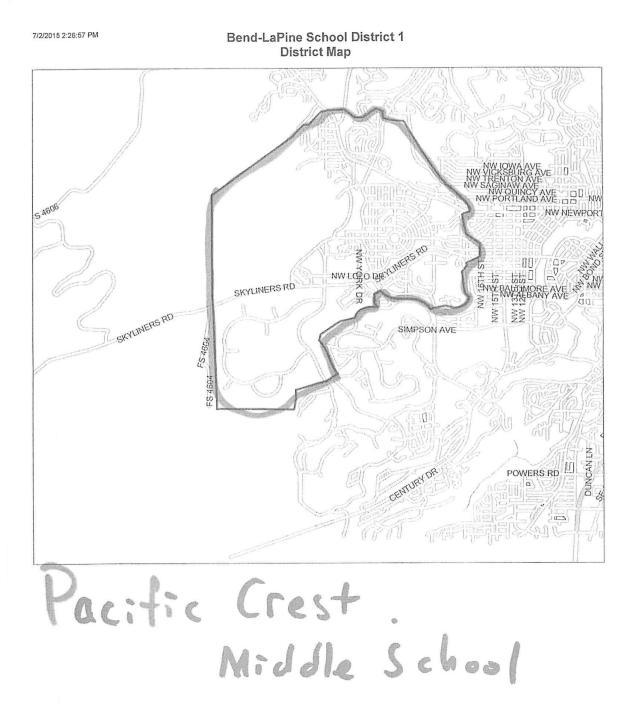
Hazardous Conditions

None at this time

.

General Area Click here to enter text.

Approximate number of students Click here to enter text.



Supplemental Plan for Pilot Butte MS School

Bend-La Pine School District No.1

Resolution Date_____

One or one and one half mile boundaries outlined on map

Hazardous Conditions

None at this Time

General Area Click here to enter text.

Approximate number of students Click here to enter text.

Bend-LaPine School District 1 8/24/2015 9:49:40 AM **District Map** MALLAR KEYTE RD ST 16 AM NE ROSS PD NE WELLS ACRES RD Fury OAKVIEW DR PUFFIN DR PELICAN DR HAGLE RD EAGLE RD SHEPARD RD A CONE VAIL LN E NW 1ST ST NW 2ND ST NE 12TMEJONES RD NE 13TH ST PILOT BUTTE WB NW 5TH ST NE 27TH S ШN OHIO MAN IS NE TUCSON WAY Z NE NEFF RD NW PORTLAND AVE NE 27TH ST NE 9TH ST NE 9TH ST DEN AVE PROVE NE HAWTEDRNE. NE HAWTEDRNE. NE FRANKLIN AVE NE FRANKLIN AVE NW FLORIÐVERAKEAUB AVE NW OLORADO AVE NW COLORADO AVE NV VICINA NE 6TH ST NE 11TH ST NE 12TH ST NE 7THST NEIR ING AVE NE HAWTEDRNE AVE NE FORUM DE NE DALTON ST NE HWY 20 FOTH ST HWY 20 NW WALE SP SE SE CESSNA DR SE GLENWOOD DR BEAR CREEK RD Hartennia. SE 15TH ST KAYLA CT 27TH ST 18 PETTIGREW BEND PKWY SE WILSON AVE US.

Pilot Butte

15

Supplemental Plan for Sky View MS School

Bend-La Pine School District No.1

Resolution Date_____

One or one and one half mile boundaries outlined on map

Hazardous Conditions

Students must cross train tracks at heavily traveled crossing with no sidewalks.

Windy, narrow section with no sidewalk or shoulders and reduced visibility.

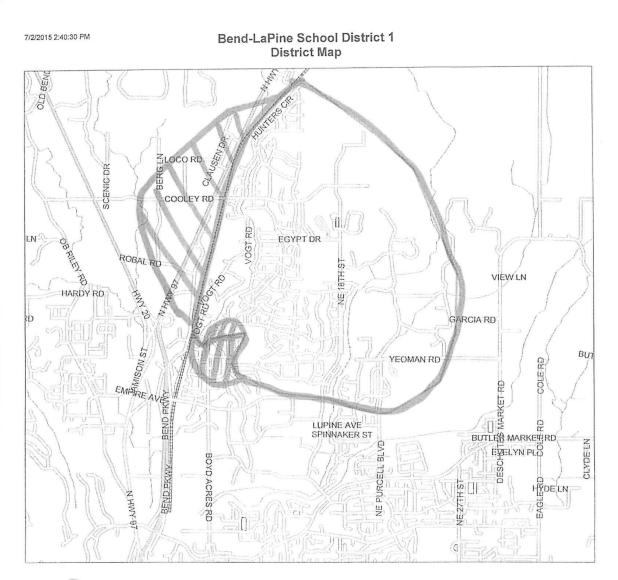
General Area West of Train Tracks

Curvy section on Boyd Acres located SouthWest of Morningstar Dr. and neighborhood just south of curved roads.

Approximate number of students

X

3.0



Sky View Middle School.

17

Supplemental Plan for Bear Creek El School

Bend-La Pine School District No.1

Resolution Date_____

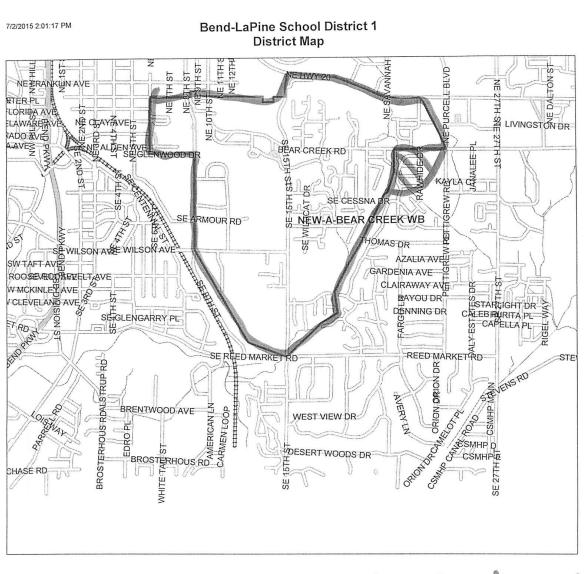
One or one and one half mile boundaries outlined on map

Hazardous Conditions

Bear Creek Rd has no sidewalks on the south side. Street Speed is 35MPH.

General Area Bear Creek Rd @ Rawhide Dr and immediate neighborhood south of Bear Creek Rd.

Approximate number of students C



Bear Creek El. School

Supplemental Plan for Elk Meadow El School

Bend-La Pine School District No.1

Resolution Date_____

One or one and one half mile boundaries outlined on map

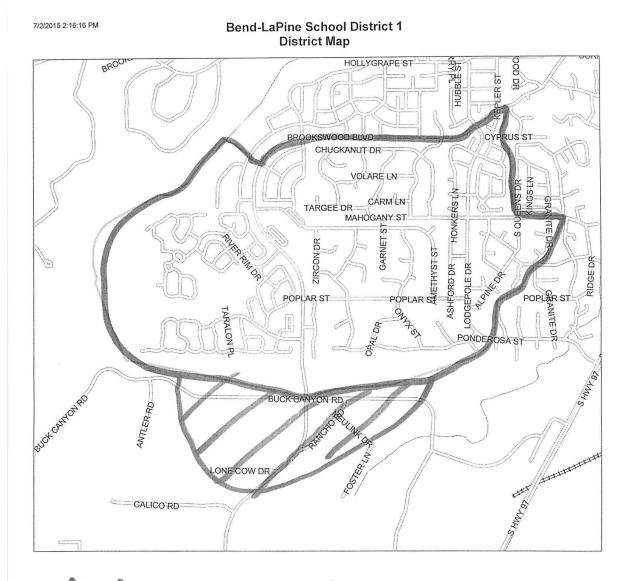
Hazardous Conditions

Brookswood has no sidewalks within the Mile of School. Street Speed is 45MPH.

General Area Both West and East of Brookswood between Buck Canyon and Lone Cow.

Approximate number of students Clicl

2



|k Meadow El. School

21

Supplemental Plan for High Lakes El School

Bend-La Pine School District No.1

Resolution Date_____

One or one and one half mile boundaries outlined on map

Hazardous Conditions

Students must cross heavily traveled road posted at is 45MPH. No sidewalks.

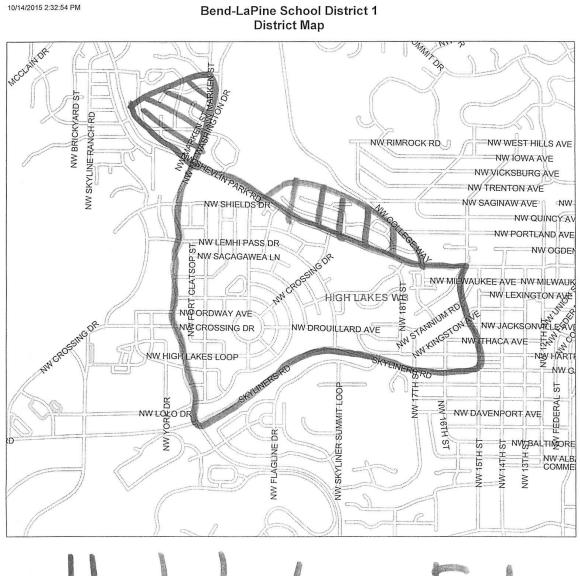
Mt Washington by Shevlin Park Rd area extremely busy section and no signage for school zones.

General Area Residents north of Shevlin Rd between Pence Ln & Sugar Pines Pl.

Neighborhood NW of MT Washington @ Shevlin Park

Approximate number of students

20



High Lakes El.

Supplemental Plan for Jewell El School

Bend-La Pine School District No.1

Resolution Date_____

One or one and one half mile boundaries outlined on map

Hazardous Conditions

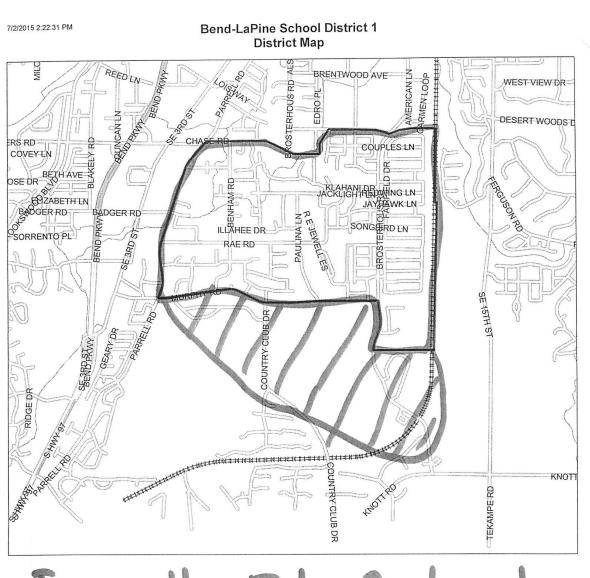
Brosterhous Rd is a very busy arterial with no sidewalks.

Murphy Rd is a busy road with a blind curve.

<u>General Area</u> The Pines Mobile Home Park residents should not be walking on a bike lane on Brosterhous Rd. Homes located south of Murphy Rd is also inside the Mile, but unsafe walk paths exist.

Approximate number of students

5



Jewell El. School

25

Supplemental Plan for Juniper El School

Bend-La Pine School District No.1

.

Resolution Date_____

One or one and one half mile boundaries outlined on map

Hazardous Conditions

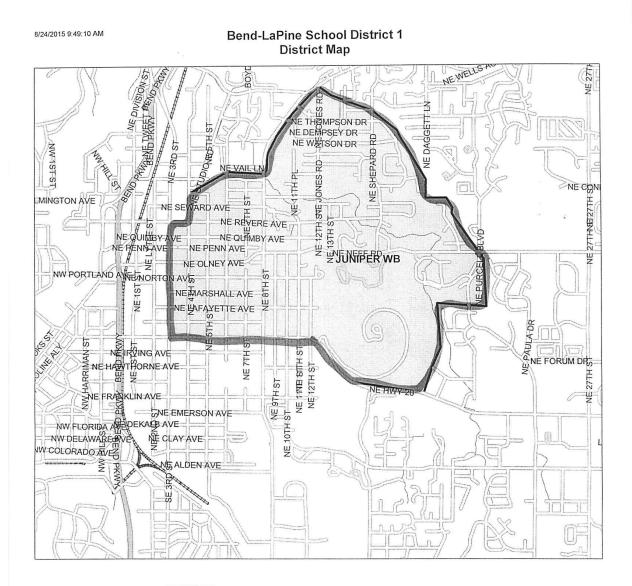
None at this time.

.

General Area Click here to enter text.

Approximate number of students Click here to enter text.

3.0



Juniper El.

27

Supplemental Plan for Lava Ridge El School

Bend-La Pine School District No.1

Resolution Date_____

....

One or one and one half mile boundaries outlined on map

Hazardous Conditions

Boyd Acres has no shoulders or sidewalks West of Morningstar Dr.

Hunters Cr has no sidewalks.

Railroad tracks on Cooley.

MorningStar is busy road with curvy roads.

General Area South of Boyd Acres @ Morningstar.

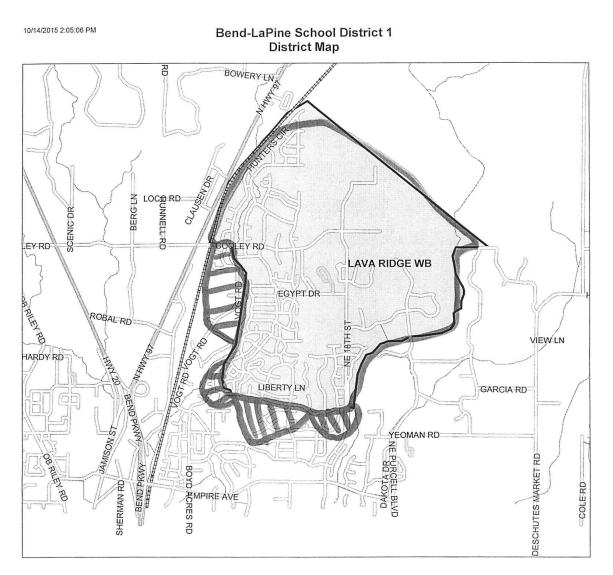
Hunters Cr Between Cooley and Boys Acres

Roads West of Train Tracks

Addresses south of Morning Star.

Approximate number of students





Supplemental Plan for Pine Ridge El School

Bend-La Pine School District No.1

Resolution Date_____

One or one and one half mile boundaries outlined on map

Hazardous Conditions

Students must cross heavily traveled road posted at 45 MPH.

General Area All areas which would make children cross Brookswood

Approximate number of students



8/24/2015 3:34:37 PM **Bend-LaPine School District 1 District Map** BROON ELDER NOREST CULTUSEAKE CT KSTRE ROOKBUIFFIN EAST CAMPBELL RD MLEDR POWERS-RD NYOHX BETHAVE PLEDR MAMMOTHOR CENTURYOR COVEY LN PINE RIDGE WB ANDLER POINT DR ANDLER POINT DR ANDLER POINT DR BERRATS HIGHOUT LERD CLEAR NIGHT DR MOUNT FAITH PL ELIZABETH LN SUNSHINEWAY DGER RD RAF CKLEBERRY PL IS ATTHA VOLTERAPI SORRENTO PL HOLLYGRAPE ST GEPOLE DR PINEBROC 5 BROOKSWOOD BLVD CYPRUS ST CHUCKANUT DR RERWAY VOLARE LN S QUEENS DR KINGS LN IT GEARY DE PINE DR HONKERS LN Stand of SEARD ST CARMEN GRANITE DR TARGEE DR LODGEPOLE DR MAHOGANY ST RIDGE DR GARNET Kidge El Pine

Supplemental Plan for Ponderosa El School

Bend-La Pine School District No.1

Resolution Date_____

One or one and one half mile boundaries outlined on map

Hazardous Conditions

Students must cross heavily traveled road at canal bridge irrigation with no sidewalks.


Gravel Road with no Sidewalks and Overtree Rd is a rural area.

General Area Homes south of Spinnaker St.

Students residing on Garcia and north of Garcia and On Overtree.

Approximate number of students





El. Schoo

.

Supplemental Plan for Miller El School

Bend-La Pine School District No.1

Resolution Date_____

One or one and one half mile boundaries outlined on map

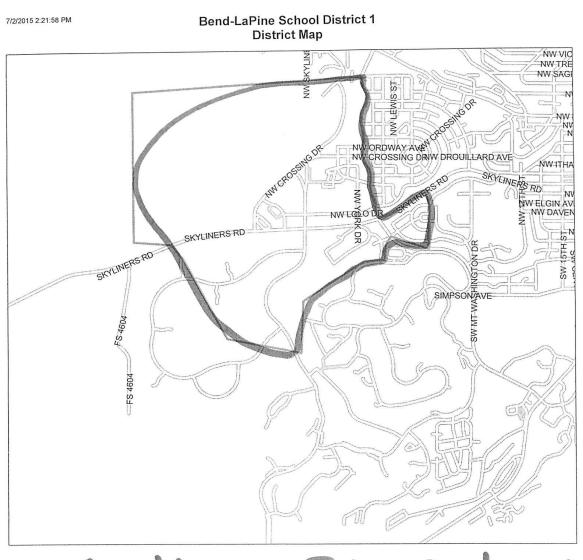
Hazardous Conditions

None at this time

General Area Click here to enter text.

<u>Approximate number of students</u> Click here to enter text.

3.0



Miller El. School

Supplemental Plan for Silver Rail El School

Bend-La Pine School District No.1

Resolution Date_____

One or one and one half mile boundaries outlined on map

Hazardous Conditions

Reed Market crossing - very busy street - students must cross canal.

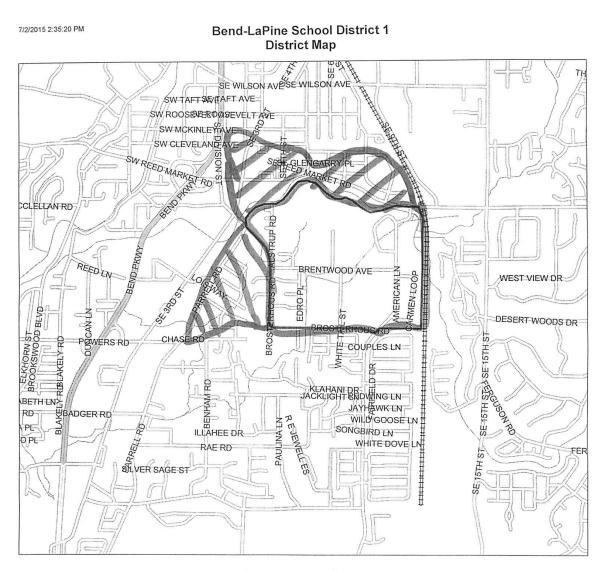
Brosterhous Rd has no safe crossing across busy road. Missing sidewalks on road.

General Area Homes on Reed Market and north of Reed Market.

Homes located on the west side of Brosterhous Rd.

Approximate number of students

5



Silver Rail El. School

37